Lanton Ouarry

Excavation at Lanton Quarry, Northumberland



Early Medieval settlement after excavation, looking south towards the Cheviot Hills

ARS Ltd Report No. 2007/14

March 2007

Compiled by: Louis Stafford Checked by: Ben Johnson and Dr. Clive Waddington

Archaeological Research Services Ltd

Daysh Building University of Newcastle Upon Tyne Newcastle upon Tyne NE1 7RU

> Tel: 0191 222 6443 Fax: 0191 222 5421

www.archaeologicalresearchservices.com admin@archaeologicalresearchservices.com

© ARS Ltd 2006

Archaeological Excavations at Lanton Quarry, Northumberland

ARS Ltd Report 2007/14

March 2007

Archaeological Research Services Ltd

Contents

1.	Introduction	11
2.	Archaeological and Historical Background	12
3.	Method Statement	13
4.	Results	14
5.	Possible Mesolithic period.	17
6.	Neolithic Period.	21
7.	Bronze Age	62
8.	Possible Iron Age Period	75
9.	Early Medieval Period	79
10.	Other Features of Unknown Date	117
11.	Discussion	149
12.	Publicity, Confidentiality and Copyright	154
13.	Statement of Indemnity	154
14.	Acknowledgements	154
15.	References	155
	Appendix I. Harris Matrices	156
	Appendix II. Lanton environmental samples assessment	166
	Appendix III.Lanton vertebrates assessment	192
	Appendix IV. Lanton lithic assessment	198

Appendix V. Lanton coarse stone assessment	203
Appendix VI. Lanton prehistoric ceramics assessment	205
Appendix VII. Lanton Anglo-Saxon pottery assessment	212
Appendix VIII. Lanton Anglo-Saxon fired and unfired clay objects assessment	221
Appendix IX. Conservation assessment and X-radiography of metal and glasswork	232
Appendix X. Assessment of soil samples from Lanton Quarry	235
Appendix XI. Site summary tables	242

List of Figures

Figure 1.	Site location.	11
Figure 2.	Overall results of excavation.	16
Figure 3.	Post-Built Building 3 looking north with the northern arc cut by the corr	ner of SFB3
	(scales = 2m)	18
Figure 4.	Plan of Post-Built Building 3	19
Figure 5.	Post-Built Building 3 Sections	20
Figure 6.	Plan of Southern Neolithic Area	25
Figure 7.	Post-Built Building 7 looking west (scale = 2m)	26
Figure 8.	Plan of Post-Built Building 7	27
Figure 9.	Post-Built Building 7 Sections	28
Figure 10.	Post-Built Structure 8 looking east (scale = 2m)	29
Figure 11.	Plan of Post-Built Structure 8.	30
Figure 12.	Post-Built Structure 8 Sections.	31
Figure 13.	Post-Built Structure 10 looking south (scale = 2m)	32
Figure 14.	Plan of Post-Built Structure 10	33
Figure 15.	Post-Built Structure 10 Sections	34
Figure 16.	Post-Built Structure 12 looking east (scale = 2m)	35
Figure 17.	Plan of Post-Built Building 12	36
Figure 18.	Post-Built Building 12 Sections	37
Figure 19.	Plan and Sections of Group of Neolithic features	39
Figure 20.	Plan and Sections of Neolithic Pits with inserted postholes	40
Figure 21.	Plans and Sections of Other Neolithic Features	41
Figure 22.	Plans and Sections of Other Neolithic Features (cont)	42
Figure 23.	Plan of Northern Neolithic Area.	45

Figure 24.	Post-Built Structure 15 looking north-east (scale = 2m)	46
Figure 25.	Plan of Post-Built Structure 15.	47
Figure 26.	Post-Built Structure 15 Sections.	48
Figure 27.	Post-Built Structure 16 looking south-west (scale = 2m)	49
Figure 28.	Plan of Post-Built Structure 16.	50
Figure 29.	Post-Built Structure 16 Sections.	51
Figure 30.	Post-Built Building 17 looking north-east (scale = 2m)	52
Figure 31.	Plan of Post-Built Structure 17	53
Figure 32.	Post-Built Structure 17 Sections.	54
Figure 33.	Neolithic Pit Cluster looking north-west (scale = 2m)	55
Figure 34.	Artefact-rich pit (F595) after half-sectioning looking north-east (scale = 0.25m)	56
Figure 35.	Artefact-rich pit (F597) after half-sectioning looking north-east (scale = 0.25m)	57
Figure 36.	Plan and Sections of Other Neolithic Features (cont)	58
Figure 37.	Plan of Neolithic Pit Cluster	59
Figure 38.	Neolithic Pit Cluster Sections	60
Figure 39.	Post-Built Building 14 looking south-east with the double postholes of the entran	ıce
	porch positioned immediately beyond the ranging poles (scale = 2m)	65
Figure 40.	Plan of Post-Built Building 14	66
Figure 41.	Post-Built Building 14 Sections	67
Figure 42.	Post-Built Building 9 looking west (scale = 2m)	68
Figure 43.	Plan of Post-Built Building 9	69
Figure 44.	Post-Built Building 9 Sections	70
Figure 45.	Post-Built Building 13 looking west (scale = 2m)	71
Figure 46.	Plan of Post-Built Building 13	72
Figure 47.	Post-Built Building 13 Sections	73
Figure 48.	Plan of Late Bronze Age Features	74

Figure 49.	Post-Built Building 6 looking south-west (scale = 2m)	76
Figure 50.	Plan of Post-Built Building 6	77
Figure 51.	Post-Built Building 6 Sections	78
Figure 52.	Post-Built Building 1, looking west (scale = 2m)	87
Figure 53.	Plan of Post-Built Building 1	88
Figure 54.	Post-Built Building 1 Sections	89
Figure 55.	Post-Built Building 2, looking east (scale = 2m)	90
Figure 56.	Plan of Post-Built Building 2	91
Figure 57.	Post-Built Building 2 Sections	92
Figure 58.	Post-Built Building 4 looking west (scale = 2m)	93
Figure 59.	Plan of Post-Built Building 4	94
Figure 60.	Post-Built Building 4 Sections	95
Figure 61.	Post-Built Building 5, looking west (scale = 2m)	96
Figure 62.	Plan of Post-Built Building 5	97
Figure 63.	Post-Built Building 5 Sections	98
Figure 64.	Sunken-Featured Building 1 in foreground, SFB2 central and SFB3 to the back	,
	looking south-west (scale = 2m)	100
Figure 65.	Plan and Sections of Sunken-Featured Building 1	101
Figure 66.	Plan and Sections of Sunken-Featured Building 2	102
Figure 67.	Plan and Sections of Sunken-Featured Building 3	103
Figure 68.	Sunken-Featured Building 4, looking north (scale = 2m)	104
Figure 69.	Sunken-Featured Building 4, clay post-pads for loom, looking north (scale = 0.	5m)104
Figure 70.	Plan and Sections of Sunken-Featured Building 4	105
Figure 71.	Sunken-Featured Building 5, looking south (scale = 2m)	106
Figure 72.	Plan and Sections of Sunken-Featured Building 5	107
Figure 73.	Sunken-Featured Building 6, looking north-west (scale = 2m)	108

Figure 74.	Plan and Sections of Sunken-Featured Building 6	109
Figure 75.	Sunken-Featured Building 7, looking east (scale = 2m)	110
Figure 76.	Plan and Sections of Sunken-Featured Building 7	111
Figure 77.	Plan of Early Medieval Fenceline 1 and 2	113
Figure 78.	Early Medieval Fenceline 1 and 2 Sections	114
Figure 79.	Plans and Sections of Other Early Medieval Features	115
Figure 80.	Plan of Area of Early Medieval Archaeology	116
Figure 81.	Plan of Possible Post-Built Structure 11	119
Figure 82.	Post-Built Structure 11 Sections	120
Figure 83.	Plan and Sections of Group of Features of Unknown Date	121
Figure 84.	Plans and Sections of Features of Unknown Date	122
Figure 85.	Plans and Sections of Features of Unknown Date (cont)	123
Figure 86.	Plans and Sections of Features of Unknown Date (cont)	124
Figure 87.	Plans and Sections of Features of Unknown Date (cont)	125
Figure 88.	Plans and Sections of Features of Unknown Date (cont)	126
Figure 89.	Plans and Sections of Features of Unknown Date (cont)	127
Figure 90.	Plans and Sections of Features of Unknown Date (cont)	128
Figure 91.	Plans and Sections of Features of Unknown Date (cont)	129
Figure 92.	Plans and Sections of Features of Unknown Date (cont)	130
Figure 93.	Plans and Sections of Features of Unknown Date (cont)	131
Figure 94.	Plans and Sections of Features of Unknown Date (cont)	132
Figure 95.	Plans and Sections of Features of Unknown Date (cont)	133
Figure 96.	Plans and Sections of Features of Unknown Date (cont)	134
Figure 97.	Plans and Sections of Features of Unknown Date (cont)	135
Figure 98.	Plans and Sections of Features of Unknown Date (cont)	136
Figure 99.	Plans and Sections of Features of Unknown Date (cont)	137

Figure 100.	Plans and Sections of Features of Unknown Date (cont)	.138
Figure 101.	Plans and Sections of Features of Unknown Date (cont)	.139
Figure 102.	Plans and Sections of Features of Unknown Date (cont)	.140
Figure 103.	Plans and Sections of Features of Unknown Date (cont)	.141
Figure 104.	Comparative plans of Neolithic and possible Mesolithic structures	.151
Figure 105.	Comparative plans of Early Medieval Post-Built Buildings	.152
Figure 106.	Comparative plans Sunken-Featured Buildings	.153

List of Tables

Table 1.	Possible Mesolithic Features	17
Table 2.	Southern area of Neolithic Features	21
Table 3.	Northern area of Neolithic Features	43
Table 4.	Isolated Neolithic Features.	61
Table 5.	Bronze Age Features	62
Table 6.	Possible Iron Age Features.	75
Table 7.	Early Medieval Features	79
Table 8.	Features of Unknown date	142
Table 9.	Comparison of Structure Plans.	150
Table 10.	Context Register	242
Table 11.	Finds Register	268
Table 12.	Charred Burnt Material register.	282
Table 13.	Environmental Sample Register	287

Executive Summary

This report describes the results of excavations extending over 9.5 hectares on land at Lanton Quarry, Northumberland, between August and December 2006. The work was carried out on behalf of Tarmac Northern Ltd.

The excavations revealed evidence for Neolithic, Bronze Age and Early Medieval settlement, based upon their artefactual associations, as well as possible Mesolithic and Iron Age features. The Neolithic archaeology comprised four trapezoidal and three triangular structures with other associated hearths and pits, and was clearly divided into a northern and a southern cluster, with the southern area hugging the terrace edge above the River Glen.. A Late Bronze Age roundhouse with two associated rectangular structures were discovered in the central part of the site. There was also a concentration of Early Medieval archaeology at the southern extremity of the site, with the terrace edge marking its southern boundary and the northern edge deliniated by a fenceline. The settlement consisted of two rectangular Post-Built Buildings, two square Post-Built Buildings, and six Sunken-Featured Buildings, with other associated pits and postholes. An additional Sunken-Featured Building was discovered 170m north of the settlement. One possible Mesolithic circular post-built structure and a possible Iron Age roundhouse with large associated pits were also discovered, along with over 150 pits and postholes of unknown date.

The large quantity of finds recovered included 607 prehistoric sherds of pottery and 28 lithics, with a further 67 Early Medieval pottery sherds, 24 coarse stone artefacts, 15 metallic objects, numerous loom weight fragments and two polychrome glass beads. Many of the sherds are large and date from the Neolithic and Bronze Age, comprising Carinated Bowls, Plain Wares, Impressed Wares, Grooved Wares, Beaker vessels and Flat Rimmed Wares. The stone tool assemblage includes prehistoric and Early Medieval artefacts and comprises 10 possible cobble tools, a large quern rubber and saddle querns and a variety of flint blade tools. Carbonised material and charred wood fragments were recovered from numerous features which means that most deposits of interest on the site have the potential to be radiocarbon dated. The botanical macrofossils also have the potential to provide insights relating to farming practices, diet, economic organisation and land-use, particularly for the Early Medieval period, as they represent the first such assemblage recovered from Northumberland. Fragmentary bone and charred bone, in particular from the Early Medieval contexts, add further information relating to stock-keeping of this period.

The site overlooks a Holocene floodplain which contains intercolated organic and inorganic sediment sequences. The floodplain was cored and 2.5m of continuous sediment were extracted for pollen analysis. The results of the initial investigation of this material is presented in the accompanying report. Radiocarbon dates are awaited from this core to identify periods of anthropogenic activity, potentially including the first evidence of arable farming, within the area around Lanton Quarry.

This site has the potential to make a significant contribution to understanding prehistoric settlement in the Milfield basin, particularly in terms of untangling the relationship between areas of settlement and the wider 'ritual' landscape. The Late Bronze Age dwelling provides further evidence for settlement on the valley floor during this period, something that has been long-argued, but only recently shown to exist through work at Cheviot Quarry. In addition, the Early Medieval archaeology will further expand present knowledge of small nucleated settlements and manufacturing sites of the time, especially given the quality and quantity of the recovered material culture and environmental samples.

1. Introduction

1.1. This report describes the archaeological investigation undertaken at Lanton Quarry, Northumberland, in 2006 by Archaeological Research Services Ltd on behalf of Tarmac Northern Ltd. In August 2006 an area totaling 9.5 hectares was stripped of topsoil which revealed significant Neolithic, Bronze Age and Early Medieval archaeology as well as possible Mesolithic and Iron Age features. These features were initially cleaned and recorded in plan, before excavation was undertaken between September and December 2006.

1.2. Site Location

Lanton Quarry lies in the Milfield Basin north east of the Cheviot Hills and approximately three miles north of Wooler. (see Fig 1).

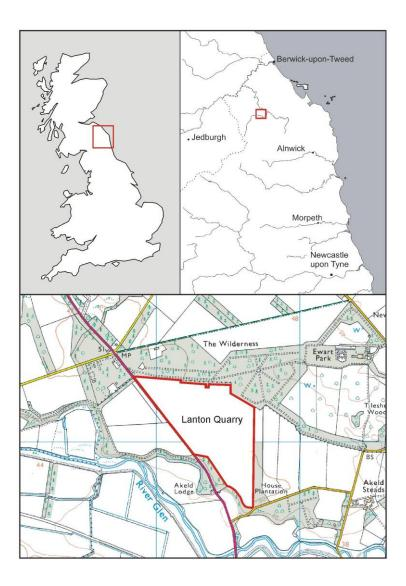


Figure 1. Site location. Ordnance Survey data copyright OS, reproduced by permission, Licence no. 100045420

1.3. Excavation revealed a circular building of pre-Early Medieval date that could possibly be Mesolithic, seven Neolithic structures together with pits, hearths and postholes containing Neolithic pottery; a Bronze Age round house and pits with associated pottery, two six-post rectangular structures of probable prehistoric date, a possible Iron Age round house, and Early Medieval buildings comprising four rectangular post-built buildings and seven Sunken-Featured Buildings as well as other associated features including fence lines and pits.

2. Archaeological and Historical Background

2.1. Numerous and extensive archaeological remains are known from the vicinity of the quarry site, particularly dating from the Mesolithic (Waddington 1999), Neolithic (Harding 1981; Miket 1981; 1987; Waddington 1999; Waddington 2000), Bronze Age (Northumberland HER) and Anglo-Saxon periods (Gates and O'Brien 1988; O'Brien and Miket 1991; Keeney 1935). Mesolithic material, characterised by worked stone tools, have been recovered from a large-scale field walking programme across the Milfield Basin (Waddington 1999), and the fluvio-glacial terraces with the flood plain of the river Glen immediately to the south and west of the quarry, would have been extremely favourable for exploitation by Mesolithic groups. It would have remained a significant focus of resources within the landscape throughout the Neolithic as well, the period from which the largest concentration of archaeological sites around the quarry is known. These include the extensive 'ritual landscape' comprising mortuary enclosures, henges, burial monuments and associated features, together with settlement sites and possible Neolithic pit allignments. The henges include those at Milfield North (NT933349), Milfield South (NT939225), Coupland (NT940330), Marleyknowe (NT942322), Ewart Park (NT956317), Akeld (NT958307), Yeavering (NT) and Wooler Cricket Pitch (NT)of which Milfield South, Coupland and Marleyknowe appear to be linked by a bounded avenue or 'droveway' (Harding 1981; Waddington and Passmore in press). Excavations outside the quarry, at Coupland, Thirlings, Cheviot Quarry and Yeavening have produced early and late Neolithic ceramic assemblages. Field walking within the proposed site of Lanton quarry also produced Mesolithic and Neolithic/Early Bronze Age lithics as well as Grimston Ware ceramics (Waddington 1999). Bronze Age activity from the vicinity of the quarry is evidenced by the numerous ring ditches and burial mounds, which include a barrow cemetery at Whitton Hill (Miket 1985) and the recent discovery of two Bronze Age roundhouses at Cheviot Quarry (Johnson and Waddington in press). Within Cheviot Quarry early and late Beaker ceramic assemblages have been recovered. There is good evidence for Iron Age settlement in the lowlands in the form of crop-marks of substantial, and often complex, fort sites, together with potential field systems and stock control boundaries. Recognition of roundhouses and enclosed settlements is hindered by their invisibility on aerial photographs and now only coming to be recognised as a result of large-scale open area excavation. Roman-British settlement sites are also known from the surrounding vicinity in the form of both upstanding and crop-mark remains of enclosed rectangular farmsteads. Anglo-Saxon activity is well attested across the landscape, with the royal palace site of Yeavering (Hope-Taylor 1977) to the west and the replacement palace site at Maelmin (Gates and O'Brien 1988) to the north of the quarry. Excavations at Thirlings, to the north-east, produced evidence for extensive early medieval settlement (O'Brien and Miket 1991) and two burials were found at nearby Galewood Farm in 1852. Excavations at New Bewick demonstrated the presence of a Sunken-Featured Building amongst a crop-mark complex of many other such buildings (Gates and O'Brien 1988) and excavations at Cheviot Quarry found three Early Medieval post-built buildings that date from the later 5th - early 6th centuries A.D. (Johnson and

Waddington in press). Later activity relates to the agricultural use of the plain, with nucleated settlements, one possibly near Milfield village and one beneath the present ornamental gardens at Ewart Park.

3. Method Statement

- 3.1. The excavation was carried out between August and December 2006 by stripping back the topsoil in spits with two 360° tracked excavators equipped with toothless ditching buckets, exposing the underlying sand and gravel deposits into which archaeological features were cut. The entire process was monitored by trained archaeologists. As the machine stripped the ground, features were cleaned with a hoe and trowel, recorded in plan and photographed before being marked with wooden pegs and ascribed context and feature numbers. The dry conditions which prevailed through most of the field work resulted in sediments drying out quickly, which necessitated their immediate marking so they could be detected later. As the sediments dried out additional features became visible that were not evident immediately after stripping. The ideal time for identifying features was around two weeks after the surface had been stripped and cleaned. Prior to excavation geochemical analysis on most major buildings was undertaken on grids with 0.5m intervals.
- 3.2. Each of the features identified during the stripping process was subject to excavation and recording. This involved the sectioning of deposits to determine their form and dimensions, and the collection of artefacts and samples suitable for radiocarbon dating and environmental analysis. All excavation was undertaken with trowels and small tools, with the exception of the Sunken-Featured Buildings where mattocks were also utilised. The content of all deposits were dry sieved through a 10mm mesh and deposits containing artefacts, or with potential for containing organic material, were subject to flotation through a 500µm sieve. All features were photographed using colour slide and black and white print film, and selective digital photographs were taken. All sections were drawn at 1:10 and features planned at 1:20. The section lines were surveyed to provide an Ordnance Survey datum for each feature.
- 3.3. All the deposits and cuts were described in the field on pro-forma context sheets. The sheets contain prompts for the recording of sediment composition, compaction and colour, the dimensions of the deposit, its relationship to other deposits and features, artefact content, environmental samples, drawing and photographic records and an interpretative discussion to ensure consistency across all records. All features are described in accordance with MoLAS conventions. Drawings were produced on draughting film and on graphed paper on the reverse side of the context sheets, numbered and described. A register of all contexts, samples, finds, levels, and drawings was also made. Artefacts were bagged individually and assigned an individual finds number, with the site code and the deposit from which they were recovered clearly indicated. Ceramic and metallic finds were wrapped in acid-free paper and bubble-wrap before being placed in labelled bags or boxes as appropriate, whereas lithic material was placed directly in plastic bags without any packaging or treatment. Any single entity charred material samples suitable for radiocarbon dating were wrapped in bubble-wrap before being placed in labelled bags.
- 3.4. Flotation of sediments to recover organic materials was undertaken on site. The fill of every feature associated with a building, or which contained material culture or was organic-rich were dry-sieved through a 10mm mesh, and then passed through flotation to maximise recovery of small finds and organic material. The sieve mesh measured

- 500µm. Material from the sieve was air dried and then placed in a sealed bag marked with its context and environmental sample number. All the dating and environmental samples were recorded in a separate register.
- 3.5. Any features which produced ceramic material had a soil sample taken to be used as a control if any ceramic material is to undergo residue analysis in the future. The samples were placed in a sealed plastic bag and marked with their context number and recorded in a separate register.

4. Results

4.1. This section describes the archaeological features and deposits investigated during excavation. All features can be ascribed to four period groupings, either Neolithic, Bronze Age, possible Iron Age, and Early Medieval based on their ceramic associations or by forming part of a datable building. Other features which did not produce datable artefacts cannot be ascribed a date and therefore are attributed to Unknown period. Within the period groupings a number of feature types can be distinguished; postholes, hearths, pits, Sunken-Featured Buildings and linear features. In summary these features comprise:

Neolithic

- 7 structures with triangular-trapezoidal plan comprising of postholes, pits and internal hearths
- 3 hearths
- 27 pits
- 1 posthole

• Bronze Age

- 1 roundhouse with external porch structure comprising of 15 postholes, 7 pits and 1 stakehole plus internal storage pits
- 2 rectangular structures each comprising of 6 postholes that may or may not be related to the roundhouse.

Possible Iron Age

- 1 substantial but very heavily truncated roundhouse comprising of 11 postholes, 1 section of arcing ditch and 1 pit

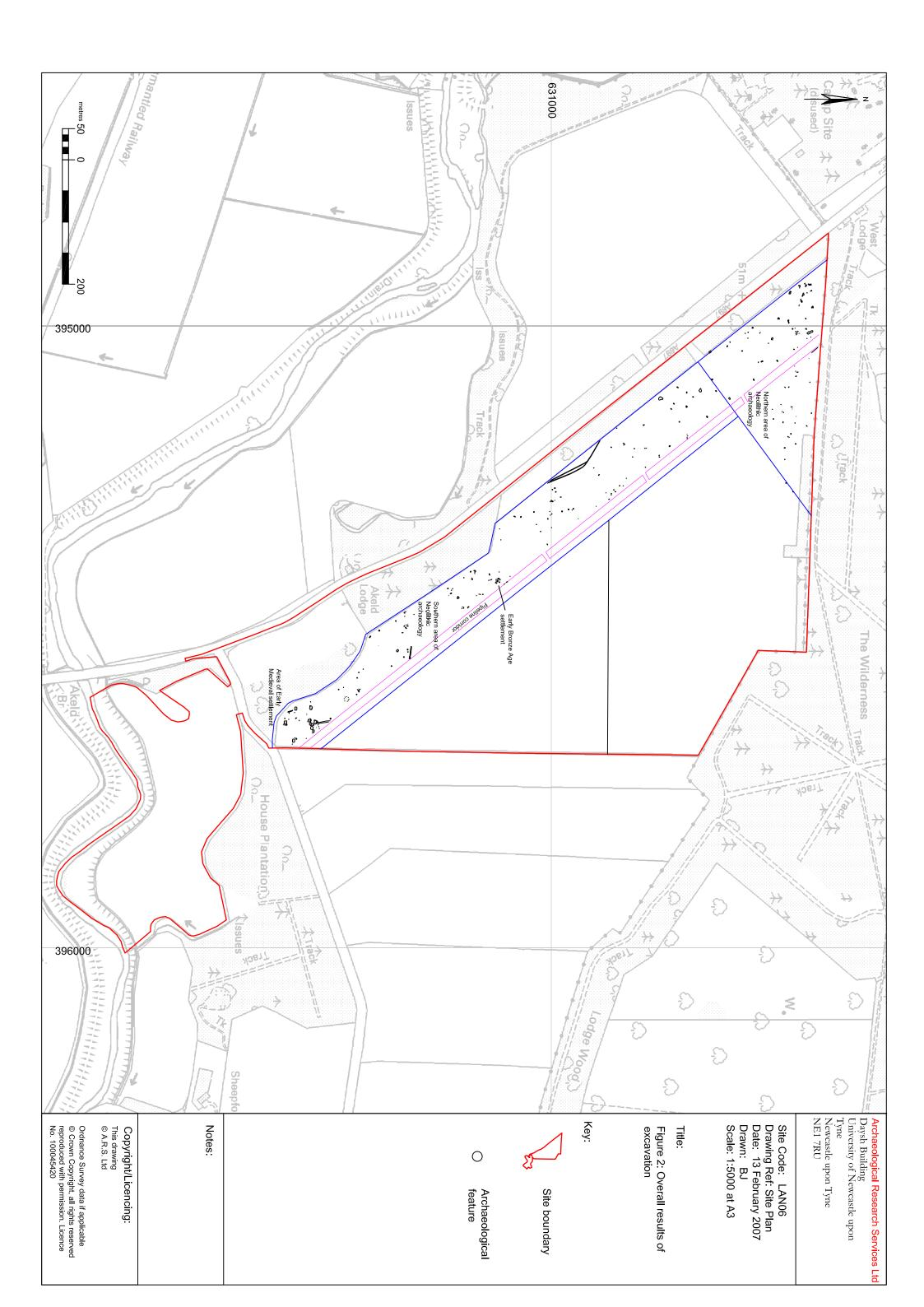
• Early Medieval

- 7 Sunken-Featured Buildings each comprising a broadly rectangular pit with an opposed posthole at the centre of each short end of the building
- 4 rectangular buildings defined by postholes and pits
- 1 perimeter fenceline comprising of 13 postholes
- 1 internal fenceline comprising of 7 postholes
- 1 pit
- 1 posthole

• Unknown date

- 1 sub-circular structure comprised of one posthole and five double postholes
- 1 circular structure comprised of 11 postholes
- 88 pits
- 80 postholes

- 7 double postholes
- 16 hearths
- 5 linears
- 4.2. Concentrations of activity for each of the different periods represented could be observed across the site. The Neolithic seems to form two separate clusters of activity with three structures to the north of the site and four structures situated in the southern end of the site close to the terrace edge. The Anglo-Saxon structures appear to form a discrete industrial and agricultural settlement at the southern end of the site butting up to the abrupt terrace edge and defined on its terrace side by a substantial post-built fence.
- 4.3. All features on the site were truncated as a result of past agricultural practices. No archaeological features survived within the topsoil, only those features that were cut into the natural fluvio-glacial gravel deposits remained. However, as the previous field walking exercise demonstrated, the topsoil is a valuable archaeological resource in itself on the basis of artefactual evidence that it contains for primarily Stone Age activity in the form of lithic scatters and to a lesser extent pottery scatters. The features and deposits are discussed individually, but arranged under headings according to their period, association with other features and their type.
- 4.4. Topsoil. The topsoil (001) at Lanton Quarry consisted of a dark-brown sandy soil containing coarse to medium gravel inclusions and is loosely compacted. This deposit contained large quantities of modern artefacts, plastics, metal, reinforced concrete. Four lithics were found during the topsoil strip. A Short Magazine Lee-Enfield MK1 1907 British pattern sword bayonet recovered by one of the excavator drivers was also found in the topsoil. This weapon was primarily used in the First World War, but home guard and support units in the Second World War were often equipped with it and it is possible that this find was lost from nearby RAF Milfield.
- 4.5. Fluvio-Glacial Deposits. The soils of the Milfield Basin are underlain by thick fluvio-glacial deposits from the Devensian glacial episode. A mixed deposit of gravel and coarse sand (002) was evident across the area, interspersed by band of finer fluvially deposited sand. A palaeochannel could be observed running across the site from east to west 170m from the southern end.
- 4.6. Some modern features were dug into (002). A shallow service trench cut through the centre of Post-Built Building 7 removing part of a posthole, a pit and a hearth, of which the latter two contained Neolithic pottery. Post-Built Building 11 had a deep service trench running through the middle of the structure.



5. Possible Mesolithic period.

5.1. Evidence for possible Mesolithic activity on the site is suggested by the size and form of a single circular post-built structure (PBB3) defined by 11 heavily truncated postholes and cut by Sunken-featured Building 3 (SFB3). This speculative date for this structure is based on a comparison with the excavations of a Mesolithic hut at Howick on the Northumbrian coast and two Mesolithic huts excavated near Elgin which were of a similar construction together with the presence of Mesolithic stone tools found during field walking over the quarry site (Waddington 1999). It is hoped that radiocarbon dating can give a date range for the construction of this building. Other Mesolithic features could include some of the hearth groups, unconnected with any detectable building remains that contained charred hazelnut shells but no pottery or other finds.

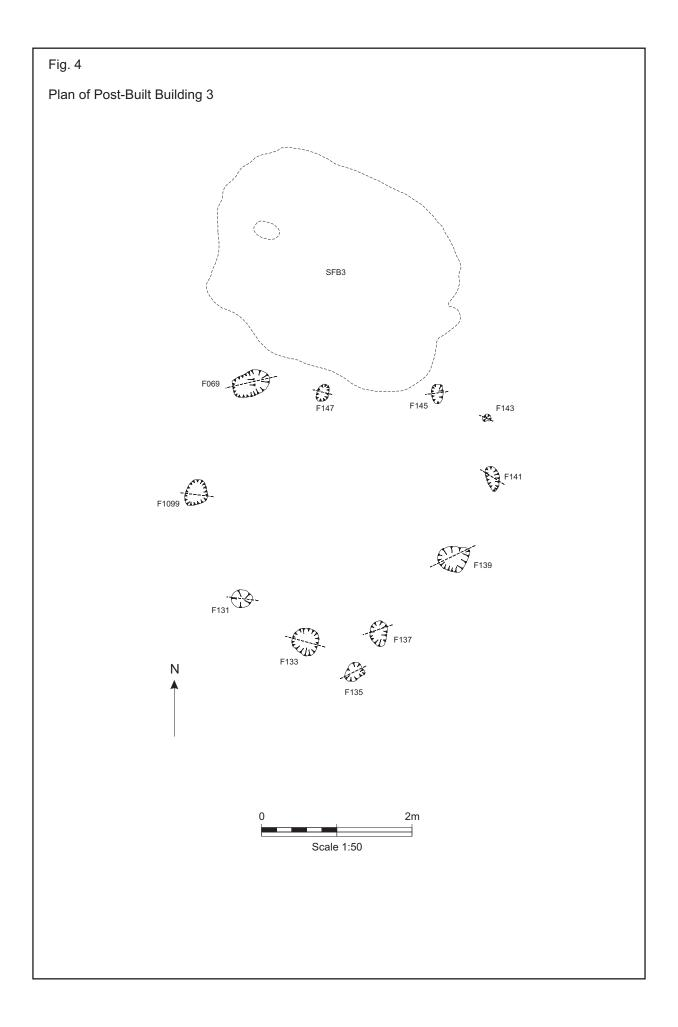
Table 1. Possible Mesolithic Features.

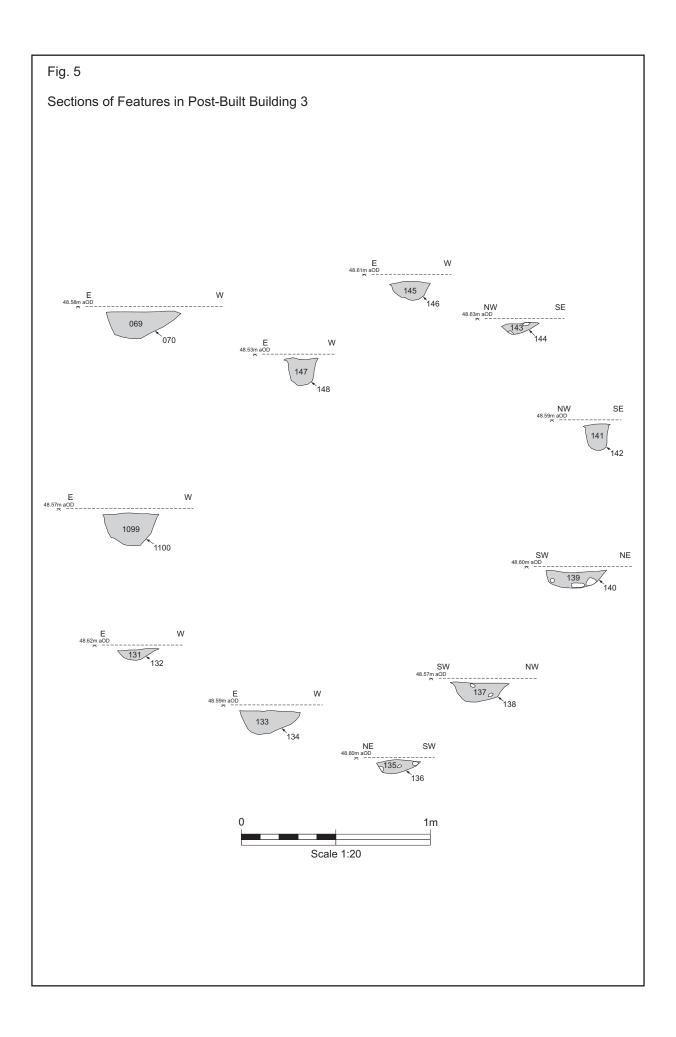
Context Number	Description	Max Dimensio ns (m.)	Max depth	Colour of fill	Texture of fill	Small Finds	Provisional Date / ¹⁴ CDates bp (uncal.)
Post-Built Building 3							
069	Shallow flat- based posthole	0.42 x 0.38	0.12	Dark brown	Sandy-silt with rare charcoal flecking	Charred material	-
131	Shallow posthole	0.18 x 0.18	0.06	Dark brown	Sandy-silt with rare charcoal flecking	Charred material	-
133	Flat-based posthole	0.38 x 0.36	0.14	Dark brown	Sandy-silt with rare charcoal flecking	Charred material	-
135	Shallow flat- based posthole	0.29 x 0.26	0.06	Dark brown	Sandy-silt with rare charcoal flecking	Charred material	-
137	Shallow flat- based posthole	0.33 x 0.29	0.1	Dark brown	Silty-sand	-	-
139	Shallow flat- based posthole	0.34 x 0.3	0.09	Dark brown	Sandy-silt	-	-
141	Vertical-sided posthole	0.25 x 0.26	0.13	Dark brown	Sandy-silt	-	-
143	Shallow flat- based posthole	0.19 x 0.18	0.06	Dark brown	Sandy silt	-	-
145	Shallow posthole	0.26 x 0.22	0.08	Dark brown	Sandy-silt	-	-
147	Vertical-sided stakehole	0.28 x 0.15	0.14	Dark brown	Sandy-silt with rare charcoal flecking	Charred material	-
1099	Steep-sided posthole	0.34 x 0.29	0.14	Dark brown	Sandy-silt with rare charcoal flecking	Charred material	-

5.2. **Post-Built Building 3.** This structure (Fig. 3, 4 and 5) had an internal diameter of 3.8m and was cut by SFB3. It comprised a circle of nine postholes averaging 0.29m in diameter and 0.1m in depth (F069, F131, F133, F137, F139, F141, F143, F145 and F1099). A single posthole (F135) is situated 0.3m to the south of the circle and a small stakehole (F147) is situated 0.25m within the northern arc of the building. There was no obvious entrance to the structure. No material culture was recovered but seven environmental samples were taken from the posthole fills.



Figure 3. Post-Built Building 3 looking north with the northern arc cut by the corner of SFB3 (scales = 2m)





6. Neolithic Period.

6.1. The Neolithic structures excavated at Lanton Quarry although broadly triangular or trapezoidal in plan may represent a rectangular building as the reconstruction of such a structure found at Bolam Lake indicates (Waddington 2002).

6.2. The Southern area of Neolithic activity.

6.3. The southern area of Neolithic activity (Fig. 6) comprised a cluster of features situated near the terrace edge at the southern end of the site which included four broadly triangular arrangements of postholes structures associated with Early Neolithic pottery a pit containing Beaker pottery, a small group of features that included hearths and postholes, two pits with internal postholes, one hearth, 10 individual pits all of which included Neolithic pottery apart from F103 which produced a lithic and F021 which was typologically similar to F249 which produced Neolithic ceramics. All features recorded in this southern area are presented in table 2.

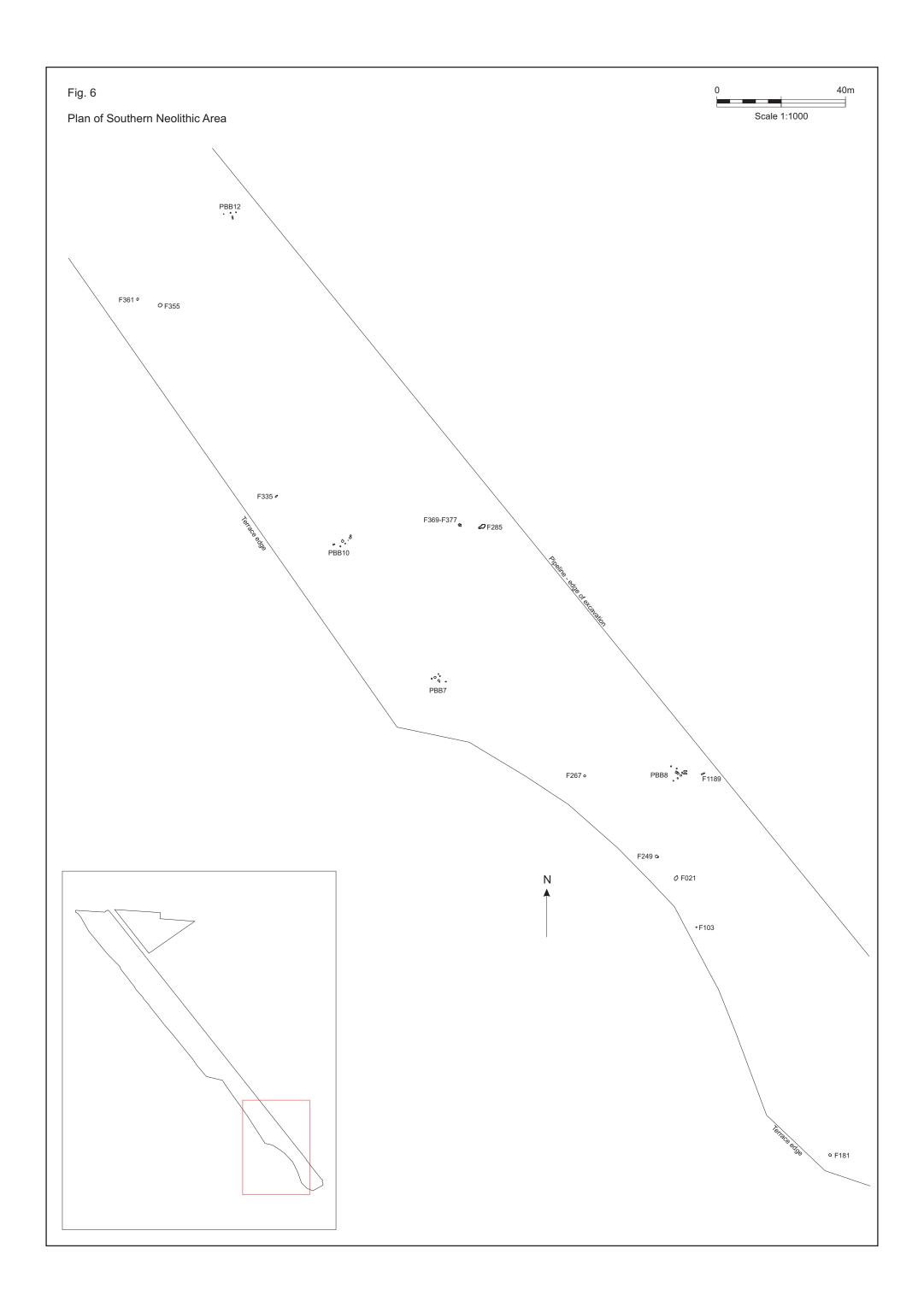
Table 2. Southern area of Neolithic Features.

Context Number	Description	Max Dimensions (m.)	Max depth	Colour of fill	Texture of fill	Small Finds	Provisional Date / ¹⁴ CDates bp (uncal.)
Post-Built Building 7							
291	Large deep ovoid hearth	0.73 x 0.7	0.35	Black	Charred sandy silt	Ceramics, charred material	Neo
293	Flat-based sub-circular posthole	0.4 x 0.38	0.13	Very dark brown	Sandy-silt with rare charcoal flecking	Charred material	Neo
295	Steep-sided circular posthole	0.34 x 0.33	0.13	Black	Sandy-silt with rare charcoal flecking	Charred material	Neo
301	Shallow circular posthole	0.26 x 0.22	0.08	Very dark brown	Sandy-silt with rare charcoal flecking	Charred material	Neo
299	Sub-ovoid double posthole	0.47 x 0.3	0.07	Dark brown	Sandy-silt	-	Neo
297	Flat-based sub-ovoid pit	0.93 x 0.53	0.11	Black	Sandy-silt with rare charcoal flecking	Ceramics, charred material	Neo
Post-Built Building 8							
257	Flat-based circular hearth	0.51 x 0.51	0.06	Black	Charred sandy-silt	Animal bone	Neo
117	Deep vertical-sided flat-based circular posthole	0.41 x 0.32	0.37	Dark brown	Silty-sand	Quernstone	Neo
127	Deep vertical-sided flat based circular posthole	0.39 x 0.32	0.36	Dark brown	Sandy-silt with rare charcoal flecking	Charred material	Neo
1194	Flat-based circular posthole	0.28 x 0.27	0.16	Brown	Sandy-silt	-	Neo

	1	1			1	T	1
1196	Steep-sided circular posthole	0.37 x 0.37	0.26	Dark brown	Sandy-silt with rare charcoal flecking	Charred material	Neo
251	Sub-circular pit	0.49 x 0.36	0.21	Very dark brown	Silty-sand	Ceramics	Neo
255	Circular pit	0.54 x 0.48	0.24	Black	Silty-sand	Ceramics, animal bone, hazelnut shells, lithic bladelet, worked stone, charred material	Neo
1184	Shallow circular pit	0.31 x 0.28	0.06	Dark brown	Silty-sand	-	Neo
1182	Deep steep- sided ovoid pit	0.65 x 0.6	0.35	Dark brown	Silty-sand	Ceramics	Neo
253	Flat-based ovoid pit	0.95 x 0.4	0.12	Very dark brown	Silty-sand	-	Neo
259	Flat-based ovoid pit	0.81 x 0.35	0.22	Dark brown	Silty-sand	-	Neo
Post-Built Building 10							
323	Circular hearth	0.34 x 0.3	0.18	Dark black	Charred sand silt	Burnt animal bone, charred material	Neo
317	Flat-based circular posthole	0.32 x 0.2	0.11	Dark brown	Sandy-silt with rare charcoal flecking	Charred material	Neo
321	Flat-based circular posthole	0.36 x 0.3	0.1	Dark brown	Silty-sand	-	Neo
325	Shallow circular stakehole	0.2 x 0.2	0.05	Dark black	Silty-sand	-	Neo
315	Shallow ovoid stakehole	0.1 x 0.08	0.08	Black	Charred sandy-silt with small stones	-	Neo
311	Circular pit	0.68 x 0.64	0.15	Black	Charred sandy-silt	1 burnt flint, coarse stone, animal bone, hazelnuts, charred material	Neo
313	Circular pit	0.44 x 0.44	0.12	Black	Charred sandy-silt	Charred material	Neo
319	Sub-ovoid flat-based pit with internal posthole	0.87 x 0.8	0.2	Dark brown	Silty sand	Ceramics, animal bone, hazelnut shells, lithics, coarse stone, worked stone	Neo
							Neo
Post-Built Building 12							
399	Vertical- sided flat- based sub- circular hearth	0.47 x 0.46	0.23	Dark brown	Silty sand	Animal bone	-
395	Vertical- sided flat- based sub- circular posthole	0.36 x 0.3	0.19	Dark brown	Silty sand	-	-
397	Steep-sided flat-based sub-circular posthole	0.41 x 0.35	0.18	Dark brown	Silty sand	-	-
403	Vertical- sided flat- based sub- circular posthole	0.32 x 0.3	0.2	Dark brown	Silty sand	-	-

	01 11 01 .	1 0 24 0 2	1 0 00	I D. 1.1	67. 1		ı
1205	Shallow flat- based sub- circular	0.26 x 0.2	0.09	Dark brown	Silty sand	-	-
1205	posthole		+				
Group of Features							
369	Shallow	0.18 x 0.16	0.04	Very dark	Sandy-silt	Ceramics,	Neo
	circular posthole			brown	with rare charcoal flecking	charred material	
371	Gently	0.82 x 0.38	0.11	Very dark	Silty-sand	Animal bone,	Neo
	sloping-sided flat-based ovoid hearth			brown/black	with rare charcoal flecking	charred material	
373	Shallow circular posthole	0.26 x 0.18	0.07	Dark brown	Silty sand		Neo
375	Shallow circular posthole	0.32 x 0.24	0.07	Very dark brown	Silty-sand with rare charcoal flecking	Charred material	Neo
377	Shallow hearth	0.28 x 0.28	0.07	Very dark brown	Silty sand	Burnt bone	Neo
Pits with inserted							
postholes							
021	Gently sloping-sided ovid pit with internal posthole	1.6 x 0.95	0.17	Dark brown	Sandy-silt with rare charcoal flecking	Ceramic, charred material	Neo
249	Gently sloping-sided sub-ovoid pit with internal posthole	1.16 x 1.12	0.19	Black	Silty sand	-	Neo
261	Steep-sided ovoid posthole	0.25 x 0.14	0.15	Black	Silty sand	-	Neo
1159	Vertical- sided flat- based circular posthole	0.23 x 0.23	0.15	Black	Silty sand	-	Neo
Other Individual Southern Neolithic Features							
103	Shallow flat- based ovoid	0.4 x 0.31	0.07	Black	Silty sand	Lithics	Neo
335	hearth Flat-based sub-circular hearth	0.3 x 0.28	0.09	Black	Silty sand	Ceramics	Neo
181	Steep-sided flat-based sub-circular pit	0.95 x 0.75	0.23	Very dark brown	Silty sand	Ceramic (Beaker), lithics, bone	Neolithic – Bronze Age
267	Steep-sided flat-based ovoid pit	0.7 x 0.6	0.25	Very dark brown	Sandy silt	Ceramics, lithics	Neo
285	Gently sloping-sided irregular pit	2.3 x 1.2	0.16	Very dark brown	Sandy-silt with rare charcoal flecking	Ceramics, charred material	Neo
355	Vertical- sided circular pit	1.24 x 1.06	0.35	Brown	Silty sand	Ceramics, worked coarse stone	Neo
361	Sub-ovoid pit	0.66 x 0.62	0.12	Dark brown	Sandy-silt with rare charcoal flecking	Ceramic, charred material	Neo
1189	Steep-sided	2.65 x 0.65	0.29	Very dark	Sandy silt	Ceramics	Neo

	sub-ovoid pit			brown			
1192	Sub-ovoid pit	0.62 x 0.45	0.17	Dark brown	Sandy silt	Ceramics	Neo
183	Sub-circular pit	0.74 x 0.69	0.17	Dark brown	Silty sand	Ceramic	Neo
381	Sub-ovoid pit	0.43 x 0.32	0.07	Very dark brown	Sandy silt	Ceramics	Neo
287	Sub-ovoid pit	0.86 x 0.6	0.17	Very dark brown	Sandy-silt with rare charcoal flecking	Ceramics, charred material	Neo

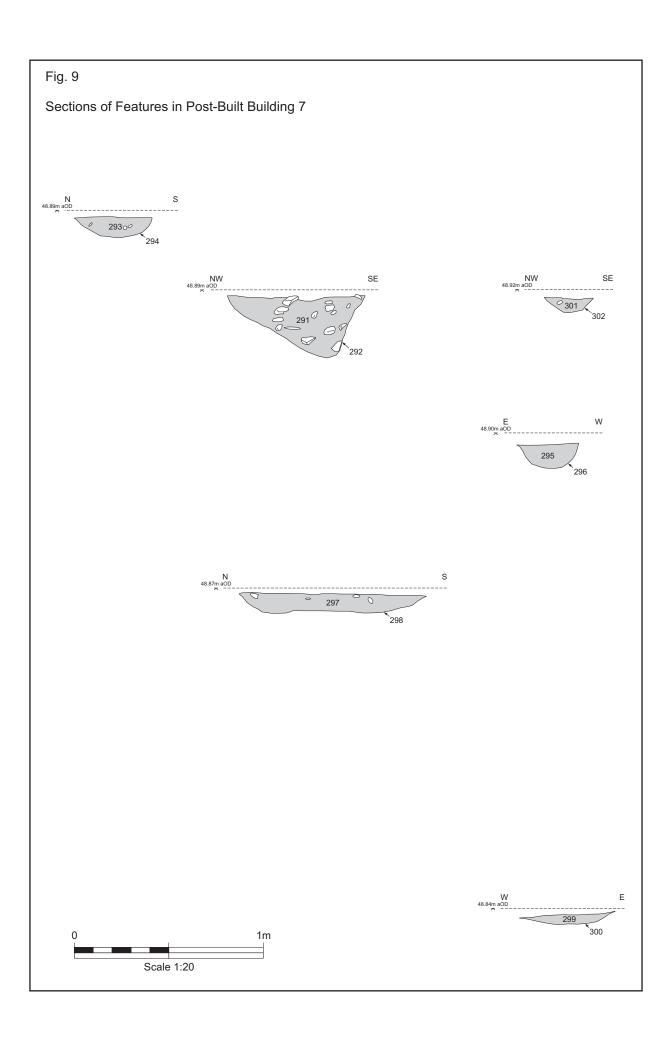


6.4. **Post-Built Building 7.** This triangular structure (Fig. 7, 8 and 9) measured 2.8m internally along its long axis by 2.3m along its short and comprised three postholes (F293, F295, and F301) averaging 0.33m in diameter and 0.11m in depth below the start of the archaeological horizon and one double posthole (F299), as well as one internal pit (F297) and a hearth (F291). The structure was situated very close to the terrace edge. Features 291, 293 and 297 had been cut by a modern pipe trench, although each feature was largely intact. The structure consists of two postholes 0.8m apart and a double posthole a further 2.0m to the south, all aligned on a north-south axis, with an outlying posthole (F293) situated 2.3m directly west of the northernmost posthole forming a triangular arrangement. The depth of postholes F293 and F295 suggest that these were the main uprights for the superstructure with F299 and F301 being support timbers. The double posthole situated to the south may indicate a possible phased structure which experienced alterations, strengthening or rebuild. The internal pit (F297) situated in the northern half of the structure produced 66 ceramic sherds as well as charred material. The internal hearth (F291) located 1.0m to the south of F297 produced five ceramic sherds as well as charred material. The central position of the hearth in the structure, and the quantity of pottery recovered from the single pit, could potentially have had a domestic function Environmental samples were recovered from all features.



Figure 7. Post-Built Building 7 looking west (scale = 2m)

Fig. 8 Plan of Post-Built Building 7 1m Scale 1:20



6.5. Post-Built Structure 8. This structure (Fig. 10, 11 and 12) was located 14m north-west of Post-Built Building 6. This structure was triangular in plan comprising of five postholes (F117, F127, F1194, F1196 and F251) forming the sides to an almost equilateral triangle. The postholes averaged 0.36m in diameter and 0.28m in depth. Situated 0.2m directly east of the 'apex' were two kidney-shaped pits that are thought to be structural averaging 0.88m in length and 0.37m in depth. The 'open' side of the structure faced towards the northern edge of the Cheviots. Inside the structure were two deep pits (F255 and F1182) and a single shallow pit (F1184) and a hearth (F257). The width and depth of the postholes suggest that the uprights of the structure were of a substantial height. The kidney-shaped pits were of a similar width to the postholes and therefore it is possible they held more than one post, either due to rebuilding episodes or, perhaps more likely given the symmetrical nature of the structure, for a specialised narrow entrance. The internal features within the structure showed at least two phases of activity as the primary deposit F1184 was cut by two separate features, F257 and F1182 to the north and south respectively. The fill of pit F1184 was devoid of finds, pit F1182 had a single ceramic rim sherd and F257 showed signs of in-situ burning with the edges being reddened from exposure to heat and the charcoal-rich fill containing heat cracked rocks and fragments of burnt animal bone. The easternmost internal pit (F251) produced nine ceramic sherds. The artefact-rich internal pit (F255) was situated directly south of F1182 and comprised a circular pit measuring 0.54m by 0.48m by 0.24m deep with regular sloping sides. The fill was charcoal-rich, dark black (10YR2/1) silty-sand that contained charred hazelnut shells and animal bone fragments. The pit had a primary deposition of a large possible rubbing stone deposited directly onto the base of the pit. It is possible that the pit was cut to accommodate and dispose of the rubbing stone, then hearth debris placed over the top as part of a deliberate act of deposition. A total of 24 ceramic sherds were recovered exclusively from the eastern side of the pit, along with a single lithic find.



Figure 10. Post-Built Structure 8 looking east (scale = 2m)




Fig. 12 Sections of Features in Post-Built Structure 8 260 254 8 1196 • . 127 1197 SW 1184 01182 SW Location of Feature 1184 Drawn on Separate Section 1185 W W 1195 117 1m Scale 1:20

6.6. **Post-Built Structure 10.** This structure (Fig. 13, 14 and 15) was located close to the terrace edge 25m north of PBB7 and consisted of three shallow postholes averaging 0.29m in diameter (F317, F321, F325) and a stakehole/truncated posthole (F315) in a trapezoidal arrangement with a fifth internal posthole located centrally within pit F319. The posthole layout including its probable associated features measured 6.5m long and is 1.4m at its widest extent. Located 0.1m to the west of the structure was a single hearth, which contained a dark black (10YR2/1) charcoal-rich fill, with fire blackened rocks in the cut and fill. Located centrally within the structure was a large oval pit with a posthole cutting its northern corner. There was no distinction in the fill of these features. The pit produced twelve ceramic sherds, one possible hammer stone, one lithic, charred animal bone fragments and charred hazelnut shells. The internal posthole produced three rubbing stones of varying grades - coarse, medium and fine. Pit F311 situated 2.0m to the east of F319 contained dark black (10YR2/1) charcoal-rich hearth debris with no signs of in-situ burning. The fill contained charred animal bone, a possible hammerstone and a single burnt lithic, although no signs of *in-situ* burning were present. Pit F313 is situated 0.1m north-east of F311 and contained a fine black (10YR2/1) charcoal-rich fill from a hearth deposit with burnt animal bone fragments, although no signs of in-situ burning were present. The layout of the structure corresponds to similar Neolithic groups of features towards the north end of the site. The structure could have supported a lean-to, tent or windbreak-like structure, unless additional postholes and stakeholes have left no trace



Figure 13. Post-Built Structure 10 looking south (scale = 2m)

Fig. 14 Plan of Post-Built Structure 10 N ⊕F315 2m Scale 1:50

Fig. 15 Sections of Features in Post-Built Structure 10 1m Scale 1:20

6.7. **Post-Built Building 12.** This structure (Fig. 16, 17 and 18) was defined by four postholes averaging 0.34m in diameter and 0.12m in depth, of which three postholes (F395, F403, F1205) were aligned on an east-west axis spaced approximately 1.6m apart. An outlying posthole (F397) lay 1.6m directly south of F403 forming a triangular arrangement, very similar in plan to PBB7, but of a more substantial nature. A modern service trench cut through the middle of the feature from east to west missing all the features that were found and excavated, although the trench may have destroyed some features of the structure completely. A single sub-circular hearth was the only visible internal feature which had a charcoal-rich deposit which contained charred animal bone. This structure may also be some form of domestic or residential building.




Figure 16. Post-Built Structure 12 looking east (scale = 2m)

Fig. 17 Plan of Post-Built Building 12 N **←** 1m Scale 1:20

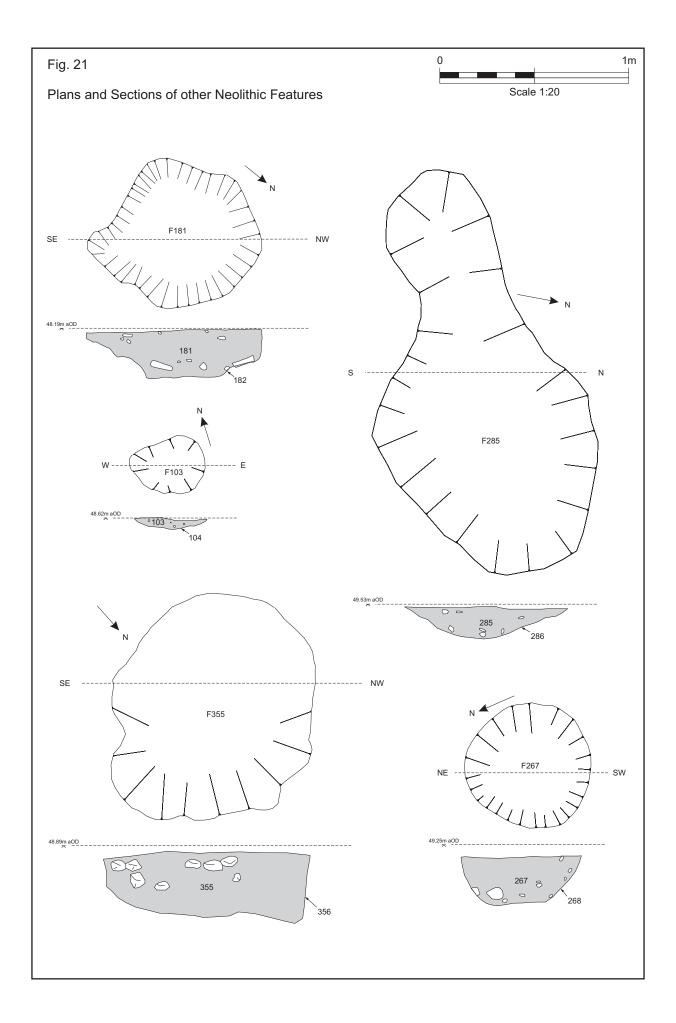
Fig. 18 Sections of Features in Post-Built Building 12 SE 48.80m aOD 403 。 1205 1m Scale 1:20

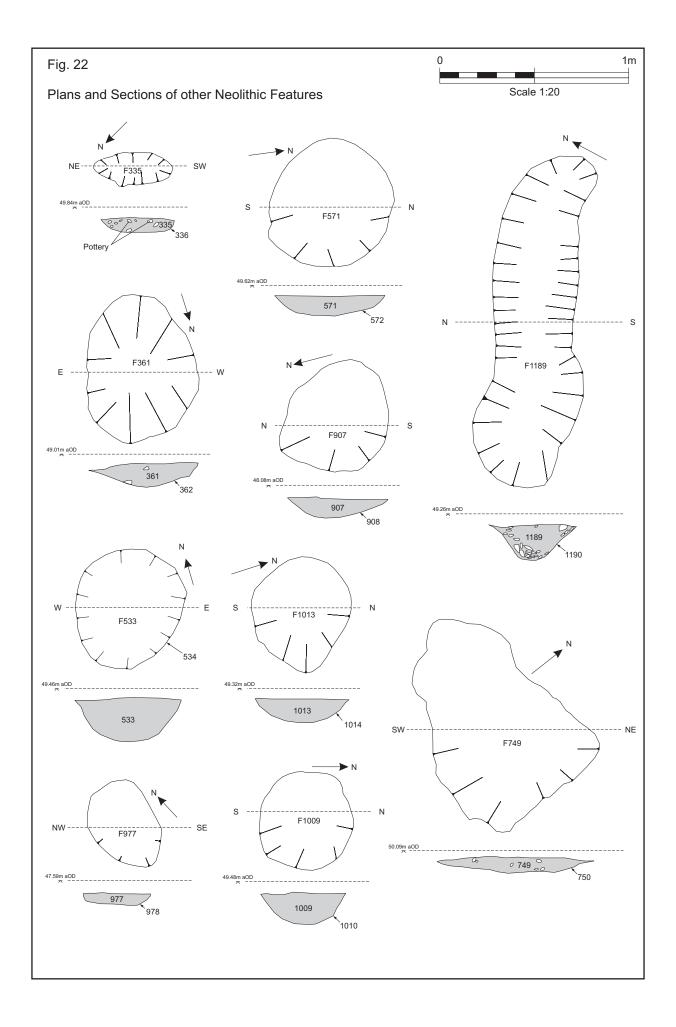
6.8. Individual Southern Neolithic Features.

- 6.9. Hearths. There were two hearths (Fig. 21) (F103 and F355) in the southern area that both showed evidence for *in-situ* burning and contained a single very dark black (7.5YR2.5/1) charcoal-rich, silty sand fill. Hearth F103 was situated 24.75m due south of PBB8. Ovoid in plan it measured 0.4m by 0.31m by 0.07m deep and could be either Mesolithic or Neolithic as it produced only a single undatable lithic. Hearth F335 was situated 24.75m north-west of PBB10. Sub-circular in plan it measured 0.3m by 0.28m by 0.09m deep and produced forty four ceramic sherds. A small group of features (Fig. 19) situated 35m east of PBB10 included two hearths (F369 and F377) and three postholes (F371, F373 and F375). Hearth F369 produced Neolithic ceramic material and the other features by proximity and similarity in fill with inclusions of animal bone have been included in this period.
- 6.10. Pits. There were 12 individual pits (Fig. 20 and 21) (F021, F181, F183, F249, F267, F285, F287, F355, F361, F381, F1192 and F1189) averaging 0.86m in diameter by 0.20m in depth below the archaeological horizon. These features all contained Neolithic ceramics apart from F249 which is typologically similar to pit F021 orientated similarly with a single posthole inserted in the northern end of the pit, F249 had two associated postholes to the south-east, these two pits were on the edge of the terrace and may have formed a territorial boundary marker (Fig. 20). F181 produced large quantities of Beaker ceramics. This sub-circular feature was situated 4.8m west of Early Medieval PBB5. It measured 0.95m by 0.75m by 0.23m deep below the archaeological horizon, with gently sloping sides to the south and sharp vertical sides to the north with a flat base and a single very dark brown (7.5YR2.5/2) sandy silt fill. Thirty six Beaker sherds were recovered with 10 lithic and charred animal bone fragments.



0 1m Fig. 20 Plans and Sections of Neolithic Pits with inserted postholes Scale 1:20 249 250 _1159 Feature 021 is situated 8.2m south-east of F249. Both Features were situated approximately 5m from the terrace edge. SE F021





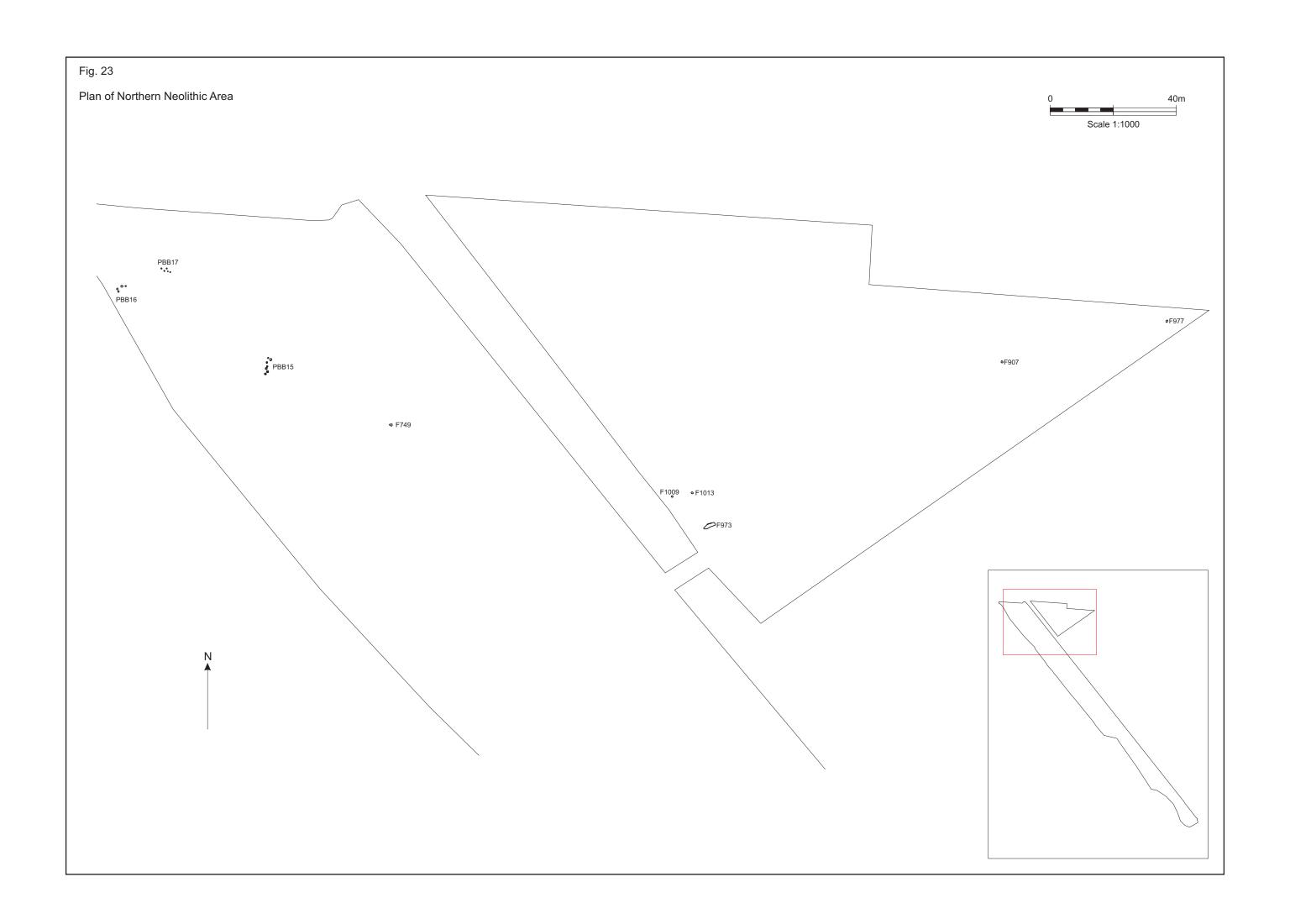
6.11. Northern Area of Neolithic Features.

6.12. The northern area of Neolithic features (Fig. 23) included three linear structures within close proximity of one another as well as 11 pits of which most contained Neolithic pottery and one hearth containing lithics, ceramics and hazelnut shells. All features recorded in the southern area are presented in table 3.

Table 3. Northern area of Neolithic Features

Context Number	Description	Max Dimensions (m.)	Max depth	Colour of fill	Texture of fill	Small Finds	Provisional Date / ¹⁴ CDates bp (uncal.)
Post-Built Building 15							
	Steep-sided flat-based circular	0.28 x 0.26	0.09	Black	Sandy silt	-	Neo
797 801	posthole Gently sloping-sided circular posthole or possible pit	0.41 x 0.35	0.12	Black	Sandy-silt with rare charcoal flecking	Charred material	Neo
803	Gently sloping-sided sub-circular posthole	0.22 x 0.2	0.12	Black	Sandy silt	Bone	Neo
799	Steep-sided flat-based circular pit	0.66 x 0.6	0.23	Very dark brown	Sandy-silt with rare charcoal flecking	Ceramics, lithics, animal bone, charred material	Neo
807	Steep-sided flat-based circular pit	0.48 x 0.44	0.15	black	Sandy silt	-	Neo
809	Vertical- sided flat- based circular pit	0.46 x 0.44	0.12	Very dark brown	Silty sand	-	Neo
811	Shallow flat- based circular pit	0.54 x 0.5	0.05	Very dark brown	Sandy silt	-	Neo
Post-Built Building 16							
777	Undercutting circular posthole	0.32 x 0.31	0.19	Dark brown	Silty sand	-	Neo
781	Shallow circular posthole	0.24 x 0.24	0.05	Very dark brown	Silty sand	-	Neo
779	Undercutting flat-based circular pit	0.61 x 0.61	0.23	Dark brown	Silty sand	-	Neo
783	Large steep- sided sub- circular pit	0.82 x 0.54	0.21	Dark brown	Sandy-silt with rare charcoal flecking	Ceramics, lithics, charred material	Neo
Post-Built							
Building 17							
765	Shallow flat- based circular hearth	0.25 x 0.25	0.06	Black	Silty sand	-	-
767	Shallow flat- based circular posthole	0.37 x 0.36	0.03	Very dark brown	Sandy silt	-	-
769	Shallow flat- based circular posthole	0.39 x 0.35	0.03	Very dark brown	Sandy silt	-	-
771	Shallow flat- based circular posthole	0.27 x 0.24	0.02	Very dark brown	Sandy silt	-	-

773	Shallow flat- based circular posthole	0.33 x 0.29	0.02	Very dark brown	Sandy silt	-	-
907	Shallow sub- circular hearth	0.62 x 0.59	0.12	Black	Sandy-silt with rare charcoal flecking	Ceramics, lithics, charred material	Neo
615	Circular pit	0.38 x 0.34	0.11	Dark brown	Silty sand	Ceramics	Neo
853	Circular pit	0.47 x 0.46	0.05	Very dark greyish brown	Sandy-silt with rare charcoal flecking	Charred material	Neo
899	Circular pit	0.74 x 0.47	0.12	Dark brown	Sandy-silt with rare charcoal flecking	Ceramics, charred material	Neo
921	Circular pit	0.38 x 0.36	0.15	Dark brown	Sandy-silt with rare charcoal flecking	Lithics, charred material	Neo
1009	Steep-sided circular pit	0.52 x 0.5	0.17	Dark brown	Sandy-silt with rare charcoal flecking	Ceramics, lithics. charred material	Neo
1013	Gently sloping-sided circular pit	0.69 x 0.58	0.14	Dark brown	Sandy-silt with rare charcoal flecking	Ceramics, animal bone, charred material	Neo
973	Large gently sloping-sided arcing pit	3.69 x 0.9	0.12	Dark brown	Sandy-silt with rare charcoal flecking	Ceramics, charred material	Neo
975	Sub-circular pit	1.01 x 0.6	0.04	Dark brown	Sandy-silt with rare charcoal flecking	Charred material	Neo
977	Flat-based sub-circular pit	0.64 x 0.37	0.05	Dark grey	Sandy-silt with rare charcoal flecking	Ceramics, charred material	Neo
949	Ovoid pit	1.21 x 0.94	0.19	Dark brown/grey	Sandy-silt with rare charcoal flecking	Ceramics, lithics, hazelnut, charred material	Neo
749	Shallow Irregular pit	0.88 x 0.6	0.07	Dark brown	Sandy-silt with rare charcoal flecking	Ceramics, charred material	Neo



6.13. **Post-Built Structure 15.** This structure (Fig. 24, 25 and 26) was located in the north of the site 30.0m south-east of Post-Built Structure 17. Three possible postholes spread 1.0m apart and averaging 0.24m in diameter and 0.11m in depth on a north-south alignment defined the visible structure (F797, F801, and F803). Posthole F803 produced a single fragment of burnt animal bone and F801 produced charred hazelnut shells. Features F807, F809 and F811 were interpreted as probable pits averaging 0.49m in diameter and 0.11m in depth and were situated to the south of the structure. No finds were recovered from these features. Situated east of the postholes was a single pit feature (F799) that produced three ceramic sherds, two lithic finds, burnt bone and hazelnut shells from the fill. This structure could also be some form of domestic or residential building.




Figure 24. Post-Built Structure 15 looking north-east (scale = 2m)

Fig. 25 Plan of Post-Built Structure 15 2m Scale 1:50

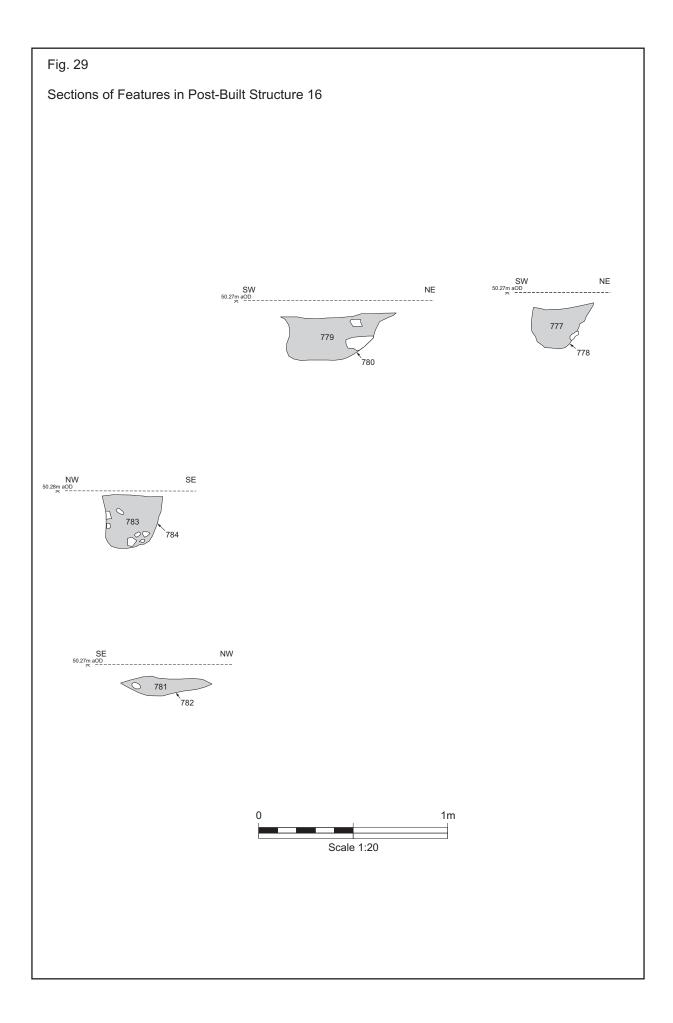
Fig. 26 Sections of Features in Post-Built Structure 15 0 797 0 799 800 0 807 1m Scale 1:20

6.14. **Post-Built Structure 16.** This structure (Fig. 27, 28 and 29) consisted of three postholes arranged in a triangular arrangement (F777, F779, and F781) and a large sub-circular pit (F783). The large pit situated in the centre of the postholes contained nine ceramic sherds, two flints and charred organic remains. This group of features was situated against the trench edge and is highly likely to continue outside of the excavation area It is tentatively suggested that this structure is a similar structure to Post-Built Building 7 and 12 and served a similar function.



Figure 27. Post-Built Structure 16 looking south-west (scale = 2m)

Fig. 28 Plan of Post-built Structure 16 F783 F781 1m Scale 1:20



6.15. **Post-Built Building 17.** This structure (Fig. 30, 31 and 32) consisted of four postholes (F767, F769, F771 and F773) with average diameters of 0.34m and a depth of 0.025m below the start of the archaeological horizon. Postholes F767, F769 and F773 formed a triangular arrangement with posthole F771 situated centrally. Situated 0.8m to the northwest of the structure is a hearth (F765). No finds were recovered from any of the features. The heavily truncated nature of these features makes interpretation difficult, but it is suggested that it may form part of the Neolithic complex of structures in this part of the site.



Figure 30. Post-Built Building 17 looking north-east (scale = 2m)

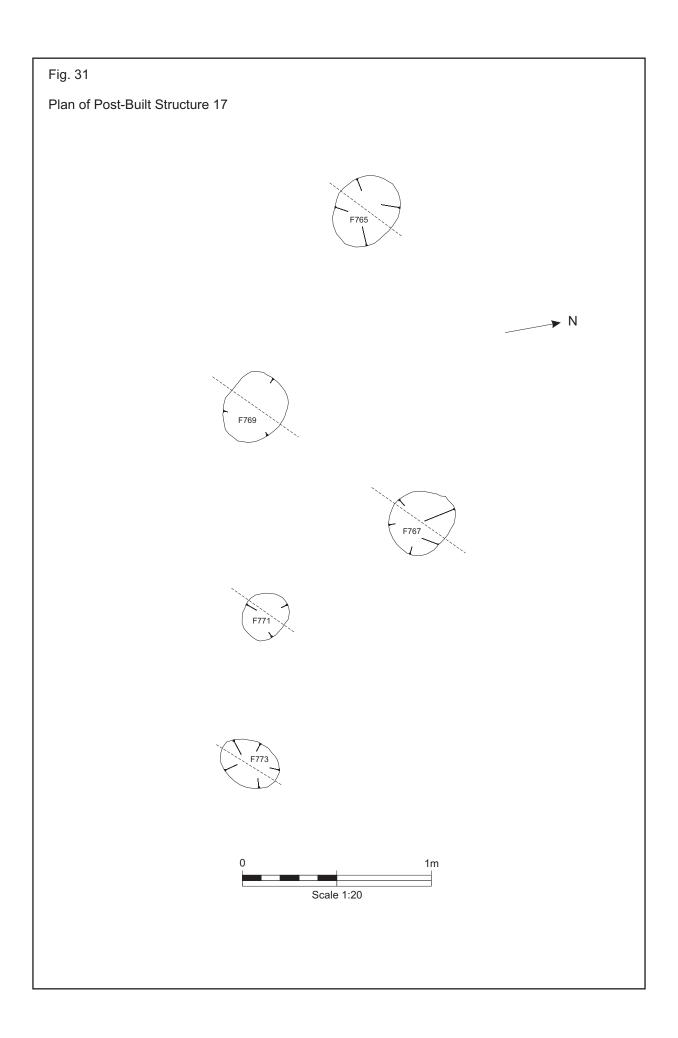

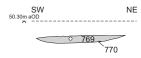
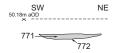


Fig. 32
Sections of Features in Post-Built Structure 17

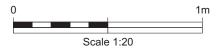












6.16. Isolated Neolithic Features.

Pits. Situated midway up the site away from the concentrations of Neolithic archaeology in the north and south were five pits (Fig. 36) (F533, F535, F541, F561 and F571), these averaged 0.99m in diameter by 0.34m in depth above the archaeological horizon, all of which contained Neolithic ceramics.

Neolithic Pit Cluster. This feature (Fig. 33, 37 and 38) comprises four pits and a hearth extended over an area 3.4m by 2.3m, no visible postholes or structure was present. This group of features was situated away from the northern and southern Neolithic clusters of activity. Two out of the four pits (F595, F597) were artefact-rich, although Similar Neolithic ceramic material was found in all five features.



Figure 33. Neolithic Pit Cluster looking north-west (scale = 2m)

6.16.1. Hearth (F589) was the northern-most features in this cluster. This circular feature measured 0.51m by 0.47m by 0.11m in depth, with a shallow U-shaped profile and a single very dark grey (10YR3/1) to black, fine grained sandy-silt fill, which appeared to have been burnt in-situ. A single ceramic sherd, charred hazelnut shells as well as charred organic material, were recovered. Pit F591 was situated 1.8m south-east of F589. The dimensions of this ovoid feature were 0.44m by 0.39m by 0.08m in depth, with a shallow U-shaped profile and a single dark brown (7.5YR3/2), fine grained sandy silt fill. Two ceramic sherds, charred hazelnut shells as well as charred organic material were recovered. Pit (F593) was situated 2.0m east of F591. This circular feature measured 0.48m by 0.45m by 0.12m in depth, with a shallow U-shaped profile and a single dark brown (7.5YR3/2), fine sandy silt fill. Two ceramic sherds, two lithics, charred hazelnut shells as well as charred organic material were recovered. Ovoid artefact-rich pit (F595) (Fig. 34) was situated 0.3m west of F593. Its dimensions were 0.54m by 0.41m by 0.23m in depth, with a slight undercut to the sides and a U-shaped base, with a single very fine dark brown (7.5YR3/2) sandy silt fill. Eleven ceramic sherds, two lithics, one possible

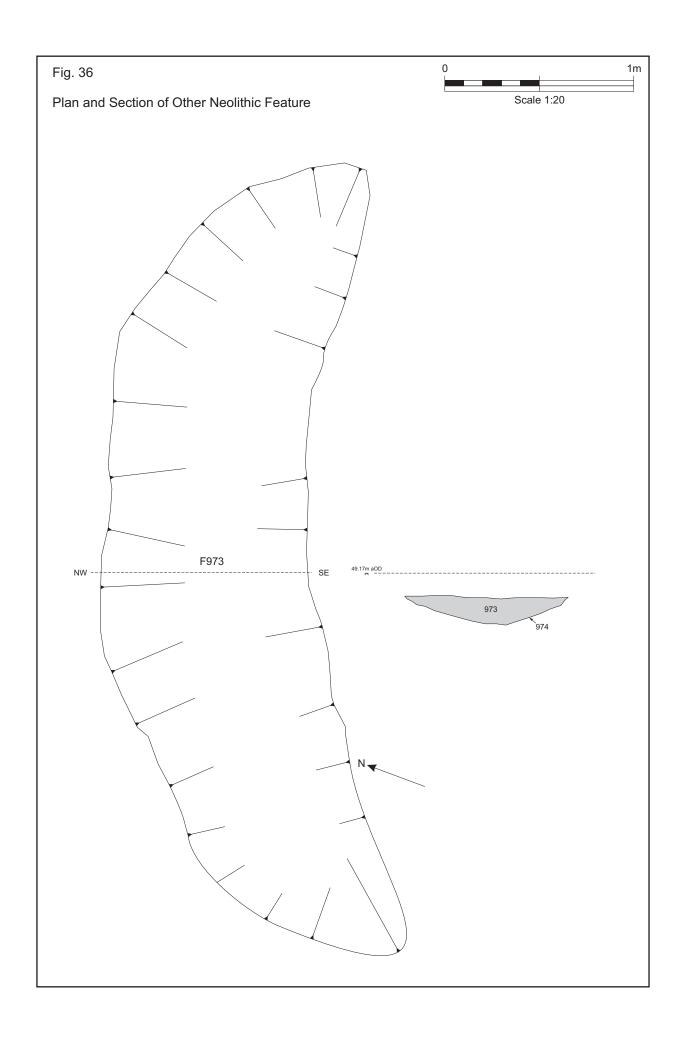
coarse stone rubbing implement, charred hazelnut shells as well as charred organic material were recovered. Ovoid artefact-rich pit (F597) (Fig. 35) was situated 0.5m southwest of F589. It measured 0.58m by 0.48m by 0.16m in depth, with a shallow U-shaped profile, with a single very dark grey (10YR3/2) to black, sandy silt fill. Thirty two ceramic sherds were discovered of which a high percentage were probably from a single pot, the rim of which was clearly visible when the top of the feature was cleaned prior to excavation. The pot appears to have been deposited inverted in the pit as the rims were found upside down and the base of the pot was lost to truncation. One lithic, one coarse stone artefact, charred hazelnut shells and animal bone, as well as charred organic material, were also recovered.



Figure 34. Artefact-rich pit (F595) after half-sectioning looking north-east (scale = 0.25m)



 $Figure~35. \hspace{0.5cm} Artefact-rich~pit~(F597)~after~half-sectioning~looking~north-east~(scale=0.25m) \\$



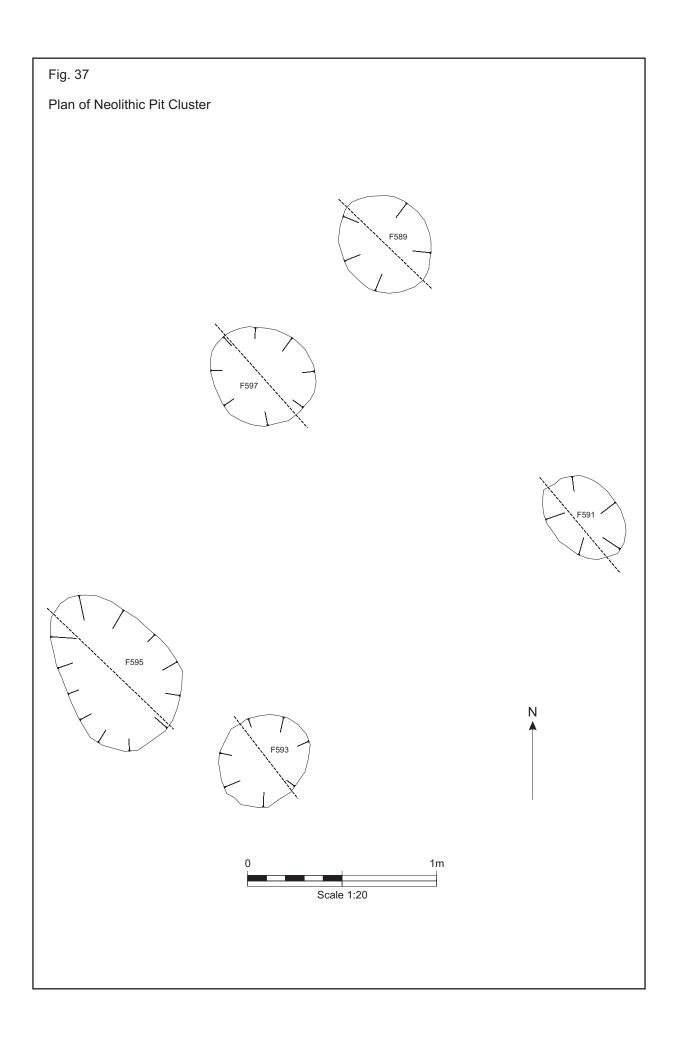


Fig. 38 Feature Sections in Neolithic Pit Cluster SE 590 SE 598 SE 591 50.87m aOD SE 595 596 SE 593 1m Scale 1:20

Table 4. Isolated Neolithic Features

Neolithic Pit Cluster							
589	Gently- sloping sided flat-based circular hearth	0.51 x 0.47	0.11	Very dark grey	Sandy-silt with rare charcoal flecking	Ceramics, charred material	Neo
591	Gently- sloping sided flat-based circular pit	0.44 x 0.39	0.08	Dark brown	Sandy-silt with rare charcoal flecking	Ceramics, charred material	Neo
593	Gently- sloping sided flat-based circular pit	0.48 x 0.45	0.12	Dark brown	Sandy-silt with rare charcoal flecking	Ceramics, lithics, charred material	Neo
595	Gently- sloping sided uneven- based ovoid pit	0.54 x 0.41	0.23	Dark brown	Sandy silt	Ceramics, lithics, coarse stone.	Neo
597	Ovoid pit	0.58 x 0.48	0.16	Very dark grey	Sandy-silt with rare charcoal flecking	Ceramics, lithics, animal bone, coarse stone, charred material	Neo
571	Sub-circular pit	0.69 x 0.64	0.1	Very dark greyish brown	Sandy-silt with rare charcoal flecking	Ceramics, animal bone, charred material	Neo
533	Gently sloping-sided circular pit	0.67 x 0.54	0.23	Dark reddish brown	Silty sand	Ceramics, animal bone, coarse stone, lithic.	Neo
535	Circular pit	0.82 x 0.8	0.22	Dark brown	Sandy silt	Ceramics, lithics, hazelnut shells	Neo
541	Ovoid pit	1.06 x 0.81	0.23	Dark brown	Sandy-silt with rare charcoal flecking	Ceramics, charred material	Neo
561	Sub-circular pit	1.53 x 1.2	0.8	Dark grey brown	Sandy-silt with rare charcoal flecking	Ceramics, charred material	Neo

7. **Bronze Age.**

7.1. Evidence for Bronze Age activity (Fig. 48) on the site comes from one circular building that can be ascribed to the Late Bronze Age on the basis of its comparison to two other virtually identical buildings dated to the 10th century cal. B.C. at the nearby Cheviot Quarry (Johnson and Waddington in press). In addition two nearby rectangular structures each comprising six postholes may also be of Late Bronze Age date.

Table 5. Bronze Age Features

Context Number	Description	Max Dimensions (m.)	Max depth	Colour of fill	Texture of fill	Small Finds	Provisional Date / ¹⁴ CDates bp (uncal.)
Post-Built Building 14							
457	Flat-based circular posthole	0.47 x 0.41	0.17	Very dark brown	Silty sand	-	LBA
451	Flat-based sub- circular posthole	0.35 x 0.34	0.11	Dark brown	Silty sand	-	LBA
455	Sub-circular posthole	0.5 x 0.47	0.19	Very dark brown	Sandy-silt with rare charcoal flecking	Charred material	LBA
459	Shallow flat- based sub- circular posthole	0.39 x 0.36	0.14	Very dark grey	Silty sand	-	LBA
1207	Gently-sloping- sided flat-based sub-circular posthole	0.41 x 0.3	0.08	Very dark brown	Sandy-silt with rare charcoal flecking	Charred material	LBA
465	Steep-sided sub-circular posthole	0.46 x 0.38	0.28	Dark brown	Silty sand	Ceramics, animal bone	LBA
509	Shallow sub- circular posthole	0.2 x 0.12	0.03	Dark brown	Silty sand	-	LBA
471	Posthole with disturbed fill caused by extraction or bioturbation	0.61 x 0.22	0.06	Dark brown	Silty sand	-	LBA
453	Irregular posthole with disturbed fill caused by either extraction or bioturbation	0.37 x 0.34	0.05	Very dark brown	Silty sand	-	LBA
447	Posthole with disturbed fill caused by extraction or bioturbation	0.97 x 0.25	0.15	Dark brown	Sandy-silt with rare charcoal flecking	Charred material	LBA
467	Vertical-sided flat-based sub- circular western posthole of a double posthole	0.59 x 0.41	0.24	Black	Silty sand	Animal bone, lithic.	LBA
469	Vertical-sided flat-based sub- circular eastern posthole of a double posthole	0.75 x 0.55	0.19	Very dark grey	Sandy-silt with rare charcoal flecking	Animal bone, coarse stone, charred material	LBA
461	Sub-ovoid double posthole	0.9 x 0.67	0.32	Very dark brown	Silty sand with post packing	Bone	LBA


Context Number	Description	Max Dimensions (m.)	Max depth	Colour of fill	Texture of fill	Small Finds	Provisional Date / ¹⁴ CDates bp (uncal.)
517	Shallow sub- circular stakehole	0.18 x 0.14	0.08	Dark brown	Sandy-silt with rare charcoal flecking	Charred material	LBA
1209	Gently sloping- sided circular pit	0.41 x 0.38	0.18	Black	Silty sand	Burnt bone	LBA
477	Flat-based sub- circular pit	0.65 x 0.49	0.16	Dark brown	Silty sand	Animal bone	LBA
505	Sub-circular pit Shallow flat- based sub- circular pit	0.8 x 0.62 0.45 x 0.43	0.28	Black Dark brown	Silty sand Silty sand	Animal bone	LBA LBA
475	Steep-sided flat-based sub- ovoid pit	0.72 x 0.54	0.16	Very dark brown	Silty sand	Animal bone, ceramics.	LBA
513	Gently sloping- sided linear pit	1.42 x 1.39	0.26	Very dark brown	Sandy-silt with rare charcoal flecking	Charred material	LBA
515	Steep-sided linear pit	1.26 x 0.52	0.24	Dark brown	Sandy-silt with rare charcoal flecking	Charred material	LBA
445	Possible Sub- ovoid posthole or pit with disturbed fill caused by extraction or bioturbation	1.19 x 0.62	0.16	Black	Silty sand		LBA
Post-Built Building 9							
387	Steep-sided flat-based ovoid double posthole	0.56 x 0.34	0.19	Dark brown	Sandy silt	-	-
389	Vertical-steep- sided sub- circular posthole	0.48 x 0.42	0.26	Dark brown	Sandy silt	-	-
391	Steep-sided sub-circular posthole	0.46 x 0.36	0.3	Dark brown	Sandy silt	-	-
393	Steep-sided flat-based circular posthole	0.4 x 0.36	0.37	Dark brown	Sandy silt	-	-
1201	Steep-side sub- circular posthole	0.37 x 0.37	0.23	Dark brown	Sandy silt	-	-
1203	Vertical-sided flat-based circular posthole	0.3 x 0.28	0.27	Dark brown	Sandy-silt with rare charcoal flecking	Ceramics, charred remains	-
Post-Built							
521	Vertical-steep- sided flat-based circular posthole	0.51 x 0.5	0.31	Dark brown	Silty sand	-	-
523	Shallow flat- based circular posthole	0.53 x 0.4	0.14	Dark brown	Silty sand	-	-
525	Shallow gently sloping-sided flat-based circular posthole	0.41 x 0.39	0.15	Dark brown	Silty sand	-	-

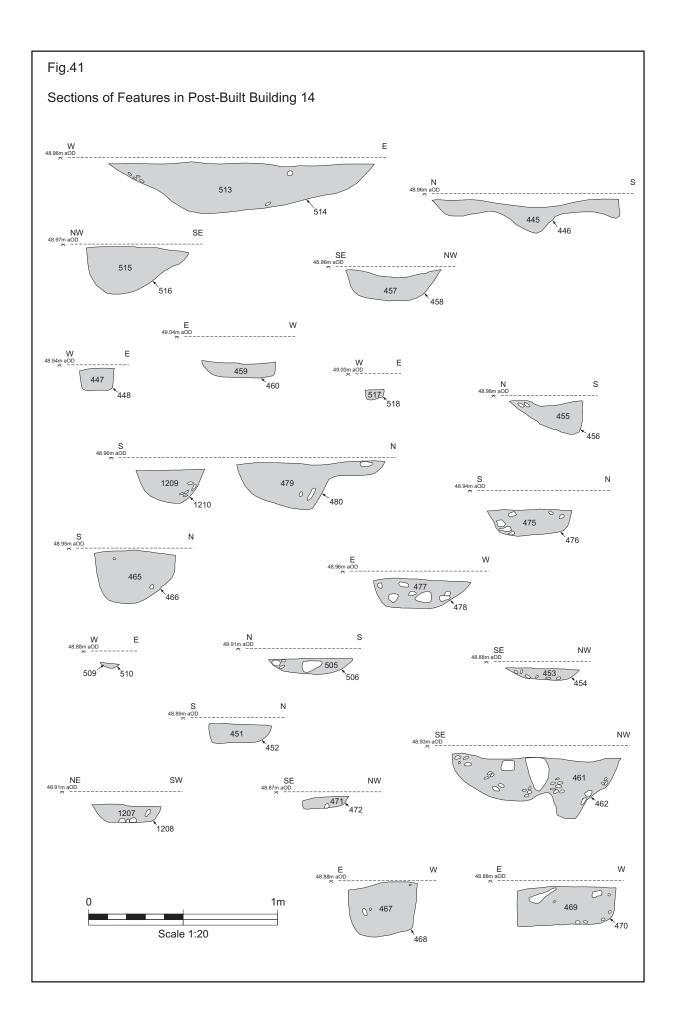
Context Number	Description	Max Dimensions (m.)	Max depth	Colour of fill	Texture of fill	Small Finds	Provisional Date / ¹⁴ CDates bp (uncal.)
527	Vertical-sided flat-based circular posthole	0.46 x 0.43	0.32	Dark brown	Silty sand	-	-
529	Steep-sided circular posthole	0.54 x 0.47	0.46	Dark brown	Silty sand	Ceramics	-
531	Steep-sided circular posthole	0.41 x 0.4	0.42	Dark brown	Silty sand	-	-

7.2. Post-Built Building 14. This circular structure (Fig. 39, 40 and 41) had an internal diameter of 5.5m and comprised of eight postholes (F447, F453, F455, F457, F459, F471, F509 and F1207) averaging 0.41m in diameter by 0.12m deep below the archaeological horizon, some of which were disturbed by bioturbation (F447, F453 and F471). Two double postholes (F467 and F469 formed the western double posthole and F461 the eastern) measuring 1.07m and 0.9m respectively in length and averaging 0.25m deep, formed an entrance porch situated 1.2m to the south of the posthole circle and showed evidence of heavy disturbance, possibly from post extraction. Posthole F465 produced charred animal bone and three ceramic sherds. A single lithic, charred organics and animal bone were recovered from F467 and a coarse stone implement, charred organics and animal bone from F469. Two postholes (F451 and F465) averaging 0.4m across by 0.2m in depth were located internally in the south-west quarter of the structure and one possible stakehole (F517) in the north-west. Two external linear pits (F513 and F515) were located on the northern side of the structure concentric to the northern wall averaging 1.34m long by 0.25m in depth, with a possible third to the east (F445). Five internal pits (F475, F477, F479, F505 and F1209) were found in the centre all o f which contained burnt domestic debris. Four out of the five pits (F475, F1209, F477 and F479) produced quantities of charred animal bone and a single ceramic sherd was recovered from F475. Three pits produced environmental samples.



Figure 39. Post-Built Building 14 looking south-east with the double postholes of the entrance porch positioned immediately beyond the ranging poles (scale = 2m)





7.3. **Post-Built Building 9.** This structure (Fig. 42, 43 and 44) was located 6.0m south of Post-Built Building 12 and measured 3.0m by 2.0m internally. It comprised six postholes approximately 0.7m apart (F387, F389, F391, F393, F1201 and F1203) averaging 0.43m in diameter and 0.27m in depth in two lines of three, making a rectangular arrangement, with the western end of the structure tapering in slightly. Two ceramic sherds were recovered from the base of one posthole. Environmental samples were recovered from each posthole.



Figure 42. Post-Built Building 9 looking west (scale = 2m)

Fig. 43 Plan of Post-Built Building 9 1m Scale 1:20

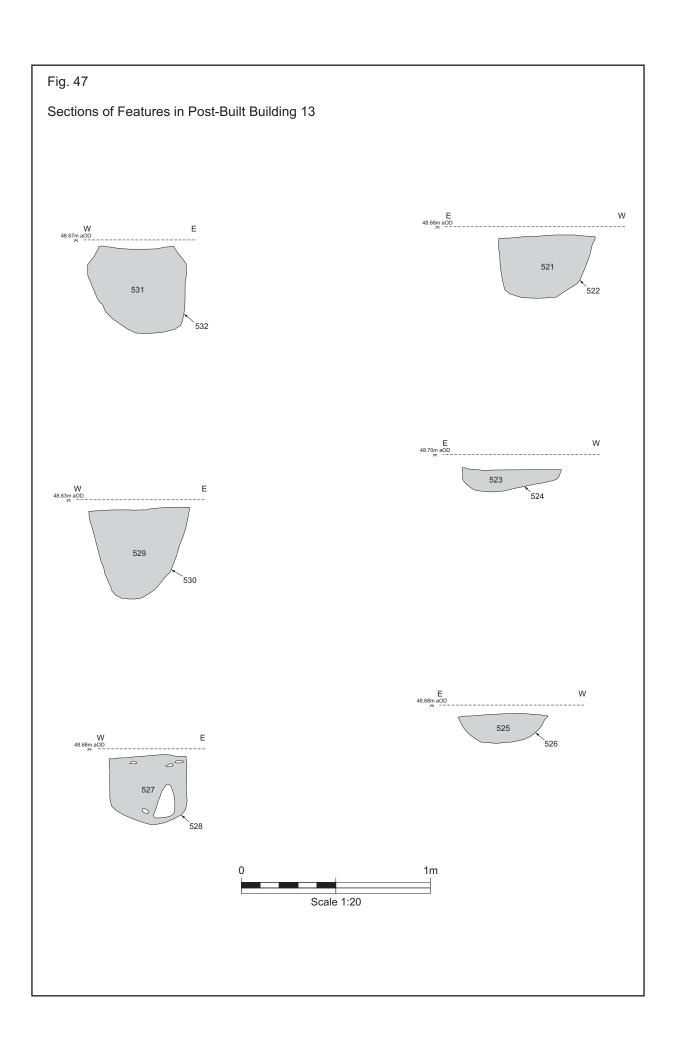
Fig. 44 Sections of Features in Post-Built Building 9 387 388 0 0 391 389 1201 1202 1m Scale 1:20

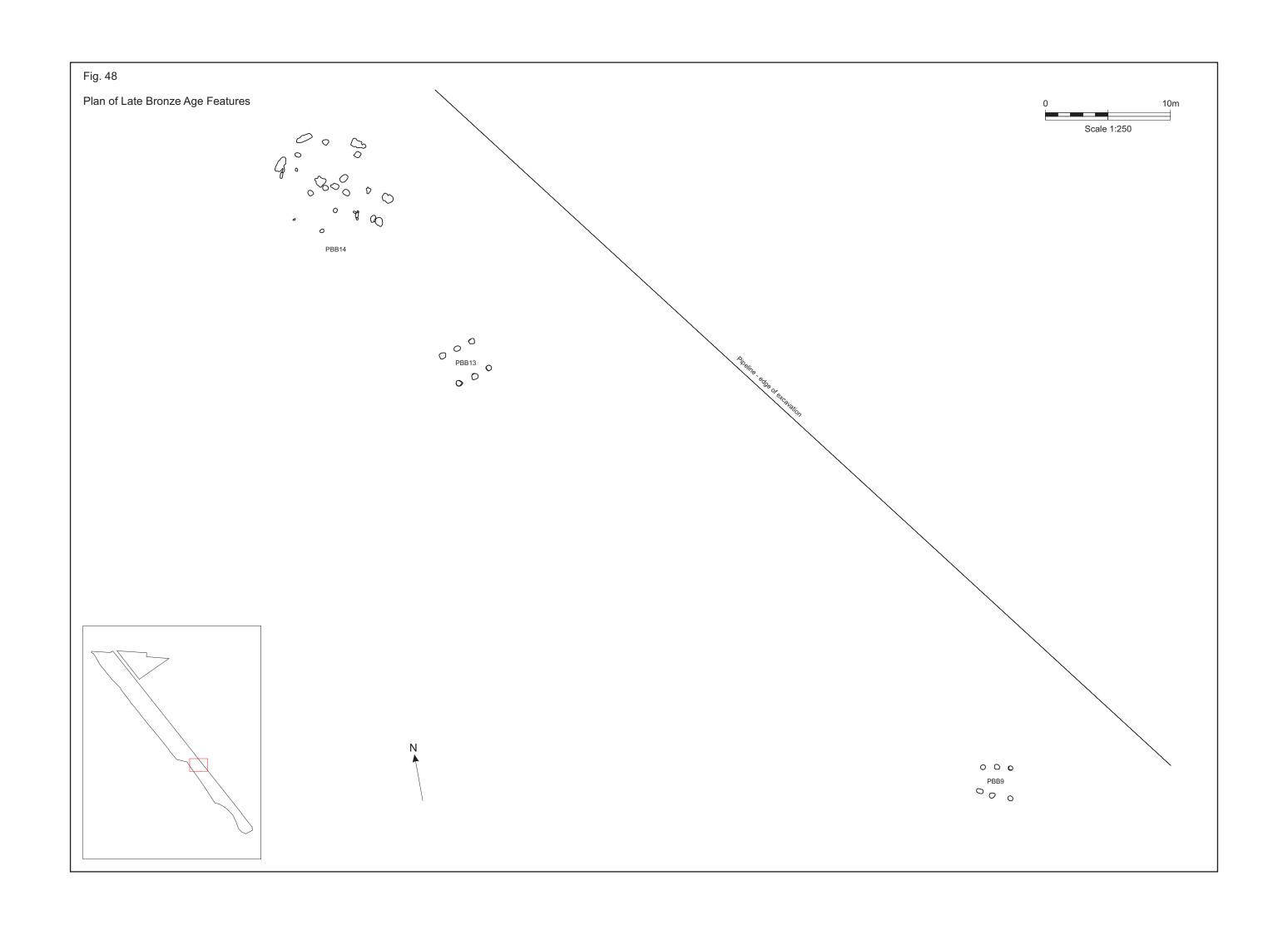
7.4. **Post-Built Building 13**. This rectangular structure (Fig. 45, 46 and 47) aligned east-west was located 12m south of Post-Built Building 14 on a band of fine fluvial deposited sand. The structure measured 3.2m by 2.2m internally and comprised six postholes (F521, F523, F525, F527, F529 and F531) averaging 0.47m in diameter and arranged in two parallel lines of three opposed postholes equally spaced 0.9m apart along the long axis. The northern set of three postholes (F521, F523 and F525) averaged just 0.1m in depth, whereas the southern set of three (F527, F529 and F531) averaged 0.4m in depth suggesting the superstructure may have been taller on the south side of the building compared to the north. Nine ceramic sherds were found at the base of posthole F529. Environmental samples were extracted from all six postholes.



Figure 45. Post-Built Building 13 looking west (scale = 2m)

Fig. 46 Plan of Post-Built Building 13 1m Scale 1:20





8. **Possible Iron Age Period**

8.1. Evidence for possible Iron Age activity comes from a single structure at the southern end of the site (Post-Built Building 6) positioned approximately 60.0m from the terrace edge. The structure was heavily truncated by modern ploughing.

Table 6. Possible Iron Age Features

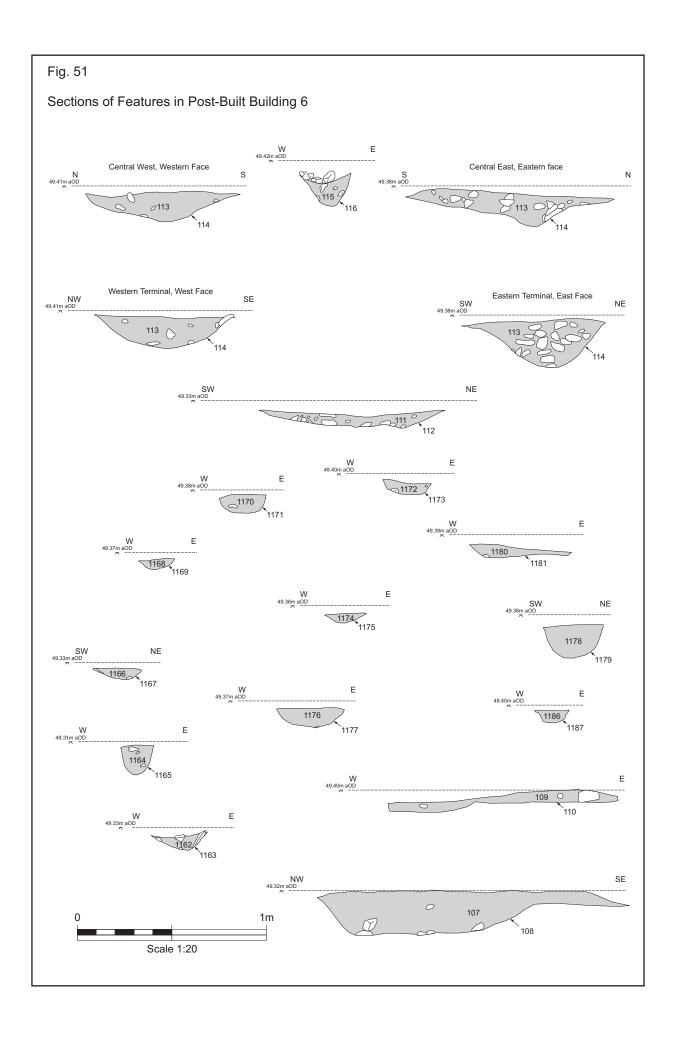
Context Number	Description	Max Dimensions (m.)	Max depth	Colour of fill	Texture of fill	Small Finds	Provisional Date / 14 CDates bp (uncal.)
Post-Built Building 6							
1162	Shallow circular posthole	0.26 x 0.22	0.08	Dark brown	Sandy silt	-	-
1164	Vertical- sided circular posthole	0.22 x 0.19	0.16	Dark brown	Sandy silt	-	-
1168	Shallow circular posthole	0.16 x 0.19	0.075	Dark brown	Sandy silt	-	-
1170	Steep-sided circular posthole	0.28 x 0.26	0.13	Dark brown	Sandy silt	-	-
1174	Shallow circular posthole	0.2 x 0.2	0.04	Reddish brown	Silty sand	-	-
1176	Flat-based circular posthole	0.36 x 0.28	0.08	Dark reddish brown	Sandy silt	-	-
1186	Flat-based circular posthole	0.2 x 0.17	0.07	Dark brown	Silty sand	-	-
1172	Flat-based sub-circular posthole	0.35 x 0.27	0.12	Dark brown	Sandy silt	-	-
1178	Vertical- sided flat- based sub- circular posthole	0.3 x 0.25	0.17	Dark brown	Sandy silt	-	-
1180	Flat-based ovoid double posthole	0.49 x 0.24	0.07	Dark reddish brown	Sandy silt	-	-
111	Gently sloping irregular pit	2.13 x 1.14	0.08	Dark brown	Silty sand	-	-
107	Large irregular shaped pit	1.74 x 1.17	0.2	Dark yellowish brown	Sandy-silt with rare charcoal flecking	Ceramic, charred material	-
113	Large curved ditch with posthole inserts	7.18 x 1.48	0.34	Dark brown	Silty sand	Ceramic	-

8.2. Post-Built Building 6. This circular structure (Fig. 49, 50 and 51) had an internal diameter of 8.0m and comprised eight postholes (F1162, F1164, F1168, F1170, F1172, F1174, F1178 and F1186) averaging 0.25m in diameter and 0.1m in depth and a single double posthole (F1180). All postholes were heavily truncated and on the south-east side appears to have been destroyed completely. Posthole F1176 was the only internal feature and was situated in the north-east quarter. Situated externally and concentrically to the circuit of postholes by 0.8m on the north side was the truncated base of a curving ditch (F113) which continued around the perimeter of the postholes on the north side for 7.18m. This feature contained post settings, defined by numerous cobble packing stones, within the ditch. The ditch produced charred organics and a single sherd of pottery. A large irregular-shaped ditch (107) measuring 1.74m by 1.17m by 0.2m deep situated to the east of the structure also produced ceramic material. To the north-east of the building was another pit (F111) of a shallower nature which did not contain any internal postholes and was probably an animal burrow. The diameter of 8.0m would indicate that it is possibly an Iron Age roundhouse as few Bronze Age houses are known to be so large.



Figure 49. Post-Built Building 6 looking south-west (scale = 2m)

Fig. 50 Plan of Post-Built Building 6 Centra East F115 F1170 Scale 1:50 F1168 F1166 F1162



9. Early Medieval Period.

9.1. Evidence for Early Medieval activity (Fig. 80) on the site comprised seven Sunken-Featured Buildings, two rectangular post-built buildings and associated pits and largely postholes as well as 20 postholes forming two separate fence lines. The area of activity was confined to the southern edge of the site closest to the terrace edge where large bands of free draining natural sand were situated. An isolated SFB was situated 170m north-west from the main group, also cut into a band of sand. The concentration of Early Medieval archaeology was situated close to the pipeline, and is highly likely to continue the other side considering the orientation of the settlement and proximity to the pipeline which demarcates the eastern extremities of the excavation.

Table 7. Early Medieval Features.

Context Number	Description	Max Dimensions (m.)	Max depth	Colour of fill	Texture of fill	Small Finds	Provisional Date / ¹⁴ CDates bp (uncal.)
Post-Built Building 1							
661	Vertical- sided flat- based sub- circular posthole	0.48 x 0.39	0.14	Very dark brown	Sandy-silt with rare charcoal flecking	Charred material	Early Medieval
665	Vertical- sided sub- circular posthole	0.5 x 0.39	0.34	Dark brown	Sandy-silt with rare charcoal flecking	Charred material	Early Medieval
667	Vertical- sided flat- based ovoid posthole	0.56 x 0.38	0.21	Very dark greyish brown	Sandy-silt with rare charcoal flecking	Charred material	Early Medieval
669	Vertical- sided sub- circular posthole	0.41 x 0.31	0.23	Very dark greyish brown	Sandy-silt with rare charcoal flecking	Charred material	Early Medieval
671	Shallow sub- circular posthole	0.45 0 0.32	0.16	Dark yellowish brown	Sandy-silt with rare charcoal flecking	Charred material	Early Medieval
673	Vertical- sided sub- circular posthole	0.56 x 0.46	0.22	Very dark greyish brown	Sandy silt	-	Early Medieval
675	Deep vertical-sided sub-circular posthole	0.34 x 0.32	0.43	Dark brown	Sandy-silt with rare charcoal flecking	Charred material	Early Medieval
677	'kidney' shaped posthole	0.74 x 0.43	0.18	Very dark greyish brown	Sandy-silt with rare charcoal flecking	Charred material	Early Medieval
679	Vertical- sided sub- circular posthole	0.53 x 0.4	0.32	Dark brown	Sandy-silt with rare charcoal flecking	Charred material	Early Medieval
1046	Vertical- sided flat- based sub- circular posthole	0.47 x 0.33	0.25	Dark brown	Silty sand	-	Early Medieval
1048	Shallow flat- based sub- circular posthole	0.48 x 0.42	0.15	Dark brown	Silty sand	-	Early Medieval
1050	Rectilinear posthole	0.54 x 0.49	0.24	Dark brown	Silty sand	-	Early Medieval
1052	Shallow sub- circular	0.42 x 0.36	0.23	Dark brown	Silty sand	-	Early Medieval

	posthole						
1058	Large flat- based sub- circular posthole	0.72 x 0.58	0.26	Dark brown	Sandy-silt with rare charcoal flecking	Charred material	Early Medieval
1060	Shallow sub- circular posthole	0.25 x 0.22	0.08	Dark brown	Silty sand with post packing stones	-	Early Medieval
1062	Vertical- sided sub- circular posthole	0.4 x 0.38	0.27	Dark brown	Silty sand with post packing stones	-	Early Medieval
1064	Flat-based rectilinear posthole	0.61 x 0.41	0.34	Dark brown	Silty sand with probable post packing stones	-	Early Medieval
1068	Flat-based sub-circular posthole	0.56 x 0.39	0.17	Dark brown	Silty sand with probable post packing	-	Early Medieval
1070	Vertical- sided flat- based sub- circular posthole	0.49 x 0.31	0.23	Dark brown	Silty sand with probable post packing stones	-	Early Medieval
1066	Irregular pit	1.1 x 0.77	0.31	Dark brown	Sandy-silt with rare charcoal flecking	Lithics, coarse stone, charred material	Early Medieval
Post-Built							
Building 2	Flat-based	0.22 x 0.21	0.16	Dark reddish	Ciltar as = J		To also
647	circular posthole	0.22 x 0.21	0.16	brown	Silty sand	-	Early Medieval
1083	Shallow circular posthole	0.46 x 0.33	0.03	Dark reddish brown	Silty sand	-	Early Medieval
659	Shallow circular posthole	0.2 x 0.18	0.09	Dark reddish brown	Silty sand	-	Early Medieval
1091	Flat-based ovoid posthole	0.39 x 0.25	0.15	Dark reddish brown	Sandy-silt with rare charcoal flecking	Charred material	Early Medieval
641	Flat-based sub-ovoid double posthole	0.44 x 0.36	N. posthole; w - 0.24, d - 0.14 S. posthole W - 0.36, d - 0.17	Dark reddish brown	Silty-sand with rare charcoal flecking	Charred material	Early Medieval
649	Shallow ovoid posthole	0.52 x 0.26	0.14	Dark reddish brown	Sandy-silt with rare charcoal flecking	Charred material	Early Medieval
1087	flat-based sub-ovoid posthole	0.32 x 0.3	0.12	Dark brown	Silty sand	-	Early Medieval
1087	Shallow circular posthole	0.29 x 0.29	0.11	Dark reddish brown	Silty-sand with rare charcoal flecking	Charred material	Early Medieval
1093	Vertical- sided sub- ovoid posthole	0.5 x 0.3	0.24	Dark reddish brown	Sandy-silt with rare charcoal flecking	Charred material	Early Medieval
041	Flat-based posthole	0.5 x 0.25	N. Posthole; w - 0.32, d - 0.19 S. Posthole, w - 0.24, d - 0.10	Dark brown	Sandy-silt with rare charcoal flecking	Charred material	Early Medieval
073	Shallow posthole	0.24 x 0.2	N. Posthole, w - 0.17, d -	Dark reddish brown	Silty sand	-	Early Medieval

		1	0.1		1		
			S. Posthole, w - 0.23, d -				
097	Double posthole	0.58 x 0.2	0.09 N. Posthole; w - 0.4, d -	Dark reddish brown	Sandy-silt with rare	Charred material	Early Medieval
	posmoie		0.18 S. Posthole, w - 0.2, d -	blown	charcoal flecking	macmai	Wethevar
	Flat-based sub-ovoid	0.45 x 0.26	0.1 E. posthole; w - 0.22, d -	Dark reddish brown	Silty sand	-	Early Medieval
1085	double posthole		0.11 W. posthole; w - 0.24, d - 0.12				Treate var
1005	Steep-sided sub-ovoid double posthole	0.6 x 0.31	E. posthole; w - 0.29, d - 0.18 W. posthole; w - 0.27, d -	Dark reddish brown	Sandy-silt with rare charcoal flecking	Charred material	Early Medieval
1095	Sub-ovoid	0.5 x 0.3	0.19 E. posthole;	D 1 1111	C 1 7		Early
1007	double posthole	0.5 x 0.5	w - 0.23, d - 0.18 W. posthole; w - 0.22, d -	Dark reddish brown	Sandy silt	-	Medieval
1097 245	Sub-ovoid double posthole	0.69 x 0.38	0.19	Dark brown	Sandy-silt with rare charcoal	1 flint, charred material	Early Medieval
	Sub-ovoid	0.5 x 0.48	N. posthole;	Dark reddish	flecking Silty sand	-	Early
	double posthole		w - 0.26, d - 0.13 S. posthole; w - 0.27, d -	brown			Medieval
651		0.54 0.05	0.15	D 1 151	0 1 7	01 1	
653	Shallow sub- ovoid double posthole	0.54 x 0.25	0.1	Dark reddish brown	Sandy-silt with rare charcoal flecking	Charred material	Early Medieval
655	Shallow sub- ovoid double posthole	0.55 x 0.28	E. posthole; w - 0.21, d - 0.08 W. posthole; w - 0.18, d - 0.12	Dark reddish brown	Sandy-silt with rare charcoal flecking	Charred material	Early Medieval
055	Large vertical-sided circular double posthole		N. posthole; w - 0.27, d - 0.38 S. posthole; w - 0.32, d -	Dark reddish brown	Sandy-silt with rare charcoal flecking	Charred material	Early Medieval
657	postriole		0.38				
Post-Built Building 4							
1108	Flat—based circular posthole	0.41 x 0.37	0.16	Very dark greyish brown	Silty sand	-	Early Medieval
1114	Vertical- sided circular posthole	0.46 x 0.28	0.24	Dark brown	Sandy-silt with rare charcoal flecking	Charred material	Early Medieval
1118	Steep-sided circular posthole	0.54 x 0.5	0.29	Dark brown	Sandy-silt with rare charcoal flecking	Charred material	Early Medieval
1120	Shallow flat- based circular posthole	0.39 x 0.34	0.1	Dark brown	Silty sand	-	Early Medieval
1124	Steep-sided circular posthole	0.36 x 0.34	0.19	Dark brown	Sandy-silt with rare charcoal flecking	Charred material	Early Medieval
1116	Large deep	0.8 x 0.58	0.29	Dark brown	Silty sand	Charred	Early

			•				
	sub-circular				with large	remains	Medieval
	posthole				sandstone		
					rock used as		
					post packing		
1126	Vertical-	0.7×0.43	0.29	Dark brown	Sandy-silt	Charred	Early
	sided sub-				with rare	material	Medieval
	circular				charcoal		
	posthole				flecking		
1110	Ovoid	0.5 x 0.38	0.26	Dark brown	Silty sand	-	Early
	posthole						Medieval
079	Flat-based	0.48 x 0.41	0.2	Dark reddish	Silty sand	-	Early
	ovoid			brown			Medieval
	posthole						
1128	Ovoid	0.62 x 0.59	0.24	Brown	Silty sand	Charred	Early
	posthole				with	material	Medieval
	1				degraded clay		
					fragments		
	Shallow sub-	0.42 x 0.23	0.1	Dark brown	Silty sand	-	Early
	ovoid	0112 0120	1		0110) 011111		Medieval
1112	posthole						1,10cme van
1112	Flat-based	0.55 x 0.4	0.17	Dark brown	Silty sand	-	Early
	sub-ovoid	0.55 x 0.4	0.17	Dark brown	Sifty Sailer		Medieval
	possible						Wiccievai
	double						
1122	posthole						
1144	Sub-ovoid	0.71 x 0.47	0.32	Dark brown	Sandy-silt	Loom	Early
		0./1 X 0.4/	0.33	Dark brown	Sandy-silt with rare	Loom	Harly Medieval
	triple					weight,	Medieval
4420	posthole				charcoal	Charred	
1130				~	flecking	material	
	Circular	0.11 x 0.09	0.06	Dark brown	Silty sand	-	Early
1136	stakehole			_			Medieval
	Flat-based	1.3 x 1.25	0.18	Strong	Sandy silt	-	Early
1138	circular pit			brown			Medieval
	Possible		0.05	Very dark	Sandy-silt	Charred	Early
	Floor debris			brown	with rare	material,	Medieval
	PBB4				charcoal	fired, unfired	
1144					flecking	clay	
Post-Built							
Building 5							
201	Shallow	0.19 x 0.13	0.04	Dark brown	Sand	-	Early
	circular						Medieval
	stakehole						
203	Shallow	0.69 x 0.15	0.15	Dark brown	Sand with	Charred	Early
	posthole with				rare charcoal	material	Medieval
	disturbed fill				flecking		
	form						
	bioturbation						
207	Shallow flat-	0.3 x 0.25	0.08	Dark brown	Sandy silt	-	Early
201	based circular	0.5 A 0.25	0.00	Dark brown	Sarray Site		Medieval
	posthole						TVICCIIC VIII
211	Shallow flat-	0.46 x 0.37	0.16	Dark brown	Sandy silt	-	Early
211		0.40 x 0.57	0.10	Dark brown	Sandy Siit	-	
	based ovoid		1				Medieval
212	posthole	0.41 0.27	0.12	D- 1.1	C:1 1	-	D. 1
213	Flat-based	0.41 x 0.37	0.13	Dark brown	Silty sand	-	Early
	sub ovoid						Medieval
24.5	posthole	0.20 0.51	0.45	D 11	0.1	1	ъ.
215	Sub ovoid	0.39 x 0.26	0.17	Dark brown	Silty sand	-	Early
	posthole	L	1		<u> </u>		Medieval
217	Flat-based	0.32 x 0.29	0.11	Very dark	Silty sand	-	Early
	circular			brown			Medieval
	posthole	ļ	1			ļ	1
219	Flat-based	0.33 x 0.29	0.22	Dark brown	Sandy silt	-	Early
	circular						Medieval
	posthole						
221	Shallow	0.31 x 0.1	0.07	Dark brown	Sandy silt	-	Early
	circular						Medieval
	posthole						
223	Flat-based	0.41 x 0.35	0.17	Dark brown	Sandy silt	-	Early
-	circular						Medieval
	posthole						
	Shallow flat-	0.4 x 0.36	0.08	Dark brown	Sandy silt	-	Early
225	Shanow Hat-	0.4 x 0.30	0.00	Dark Drown	Sandy Sit	-	Medieval
225	based cub						· DOCUMENT
225	based sub-						1,10010 141
225	circular						1.Tedievai
225		0.3 x 0.29	0.17	Dark brown	Silty sand	-	Early

		1	1		1	1	M. J1
	steep-sided sub-circular posthole						Medieval
229	Ovoid posthole	0.18 x 0.17	0.14	Dark brown	Silty sand	-	Early Medieval
231	Shallow possible ovoid posthole	0.16 x 0.12	0.03	Dark brown	Silty sand	-	Early Medieval
237	Steep sided circular posthole	0.18 x 0.17	0.33	Dark brown	Sand with rare charcoal flecking	Charred material	Early Medieval
199	Shallow ovoid double posthole	0.63 x 0.25	0.14	Dark brown	Silty sand	-	Early Medieval
239	Steep-sided circular posthole	0.16 x 0.15	0.18	Dark brown	Sand with rare charcoal flecking	Charred material	Early Medieval
205	Ovoid double posthole	0.66 x 0.48	0.23	Dark brown	Silty sand	Quernstone	Early Medieval
209	Sub ovoid double posthole	0.67 x 0.09	0.28	Dark brown	Sandy silt	-	Early Medieval
233	Flat-based linear	1.85 x 0.47	0.18	Dark brown	Sandy-silt with rare charcoal flecking	Charred material	Early Medieval
235	Large steep- sided deep pit	1.35 x 1.15	0.75	Brown	Sandy-silt with rare charcoal flecking	Charred material	Early Medieval
Sunken - Featured Building 1							
015	Gently- sloping sided flat-based sub- rectangular pit	4.46 x 3.4	0.52	Very dark bluish grey	Silty sand with degraded clay	Ceramic, coarse stone, lithics, animal bone and teeth, unfired clay, metal, charred material	Early Medieval
1015	Deep vertical-sided sub-circular posthole	0.45 x 0.49	0.53	Dark grey/brown	Silty sand with post packing stones	-	Early Medieval
1017	Steep-sided rectilinear posthole	0.34 x 0.34	0.25	Dark bluish grey	Silty sand with post packing	-	Early Medieval
1019	Steep-sided flat-based sub-circular posthole	0.28 x 0.17	0.13	Dark bluish grey	Silty sand	-	Early Medieval
Sunken-	+		+		 		
Featured	1						
Building 2 017	Gently sloping-sided flat-based sub- rectangular pit	4.3 x 4.0	0.29	Very dark brown	Silty sand with degraded clay	Ceramic, coarse stone, lithics, animal bone and teeth, clay, daub, charred	Early Medieval
	Shallow	0.45 x 0.3	0.14	Dark brown	Silty sand	material -	Early
1142	posthole Vertical- sided flat- based circular	0.31 x 0.26	0.28	Dark brown	Silty sand	-	Medieval Early Medieval
1025	posthole						
Sunken- Featured							
	1	1	•	1	•	1	

Building 3							
019	Gentle to steep sided uneven- based sub- rectangular pit	3.5 x 2.75	0.42	Very dark brown	Sandy-silt with rare charcoal flecking	Ceramic, lithics, animal bone and teeth, metal, charred material	Early Medieval
1034	Shallow posthole	0.35 x 0.21	0.16	Dark brown	Silty sand	-	Early Medieval
1021	Undercutting circular posthole	0.27 x 0.27	0.33	Dark brown	Silty sand	Ceramics	Early Medieval
Sunken- Featured Building 4							
063	Gently sloping-sided flat based sub- rectangular pit	5.37 x 4.0	0.38	Dark reddish brown	Silty sand	Ceramic, metal, glass bead, loom weights, bone, unfired clay	Early Medieval
1027	Clay deposit					-	Early Medieval
1028	Flat-based circular posthole	0.38 x 0.3	0.25	Dark brown	Silty sand with large post packing stone	-	Early Medieval
	Deep vertical-sided circular	0.27 x 0.24	0.38	Dark brown	Silty sand	-	Early Medieval
1030	posthole						
Sunken- Featured Building 5							
167	Steep-sided flat-based sub- rectangular pit	4.9 x 4.0	0.45	Dark brown	Silty sand with unfird clay inclusions and charcoal flecks	Ceramic, iron blade, glass slag, daub, animal bone	Early Medieval
1036	Deep Vertical to undercutting –sided posthole	0.47 x 0.54	0.46	Dark yellowish brown	Silty sand with post packing stones	Animal bones	Early Medieval
1045	Flat-based posthole	0.45 x 0.3	0.14	Dark Yellowish Brown	Silty sand with post packing stones	-	Early Medieval
1038	Clay deposit					-	
Sunken- Featured Building 6							
281	Flat-based gently- sloping-sided sub- rectangular pit	7.2 x 2.74	0.44	Dark brown	Sandy-silt with rare charcoal flecking	Ceramics, animal bone, unfired clay, agate, loom weights, charred material	Early Medieval
1039	Vertical- sided posthole	0.55 x 0.55		Dark brown	Silty sand	-	Early Medieval
1041	Vertical sided posthole	0.31 x 0.31		Dark brown	Silty sand	-	Early Medieval
Sunken- Featured Building 7							
083	Heavily truncated shallow flat-	3.15 x 2.6	0.09	Dark brown	Sandy-silt with rare charcoal	Ceramic, lithics, glass bead, agate,	Early Medieval

	1 1 1		1			C 1.1	ı
	based sub- rectangular pit				flecking	unfired clay, loom weights, charred	
						material	
081	Steep-sided flat-based posthole	0.17 x 0.15	0.14	Dark brown	Sandy-silt with rare charcoal flecking	Charred material	Early Medieval
085	Vertical- sided posthole	0.4 x 0.39	0.31	Dark brown	Silty sand with post packing	Charred material	Early Medieval
Fenceline 1							
039	Steep-sided ooid posthole	0.44 x 0.38	0.18	Dark brown	Sandy-silt with rare charcoal flecking	Charred material	Early Medieval
681	Steep sided flat-based posthole	0.42 x 0.34	0.27	Brown	Sandy silt	-	Early Medieval
683	Flat-based ircular posthole	0.32 x 0.32	0.31	Brown	Sandy silt with post packing stone	-	Early Medieval
1106	Shallow flat- based ovoid posthole	0.35 x 0.25	0.06	Dark brown	Sandy silt	-	Early Medieval
1132	Shallow flat- based circular posthole	0.52 x 0.4	0.08	Brown	Silty sand	-	Early Medieval
1054	Steep-sided sub-circular posthole	0.32 x 0.28	0.15	Dark brown	Sandy-silt with rare charcoal flecking	Charred material	Early Medieval
1056	Steep-sided flat-based posthole	0.5 x 0.41	0.18	Dark brown	Silty sand with probable post packing stones	-	Early Medieval
1145	Steep-sided sub-circular posthole	0.48 x 0.38	0.17	Dark reddish brown	Sandy-silt with rare charcoal flecking	Charred material	Early Medieval
	Vertical- sided flat- based sub- circular	0.31 x 0.27	0.21	Dark reddish brown	Silty sand	-	Early Medieval
1147	posthole Vertical- sided flat- based sub- circular	0.59 x 0.34	0.21	Dark brown	Silty sand	-	Early Medieval
1149	posthole				<u> </u>		<u> </u>
1151	Shallow flat- based sub- circular posthole	0.26 x 0.2	0.06	Dark brown	Silty sand	-	Early Medieval
	Deep vertical sided sub- circular	0.4 x 0.36	0.48	Dark brown	Silty sand	-	Early Medieval
1153	posthole Deep steep- sided flat- based sub- circular	0.43 x 0.37	0.36	Dark brown	Silty sand	-	Early Medieval
1155	posthole						
Fenceline 2							
009	Circular posthole	0.4 x 0.4	0.12	Dark reddish brown	Sandy-silt with rare charcoal flecking	Charred material	Early Medieval
011	Deep vertical	0.54 x 0.52	0.38	Dark reddish	Sandy-silt	Coarse stone,	Early

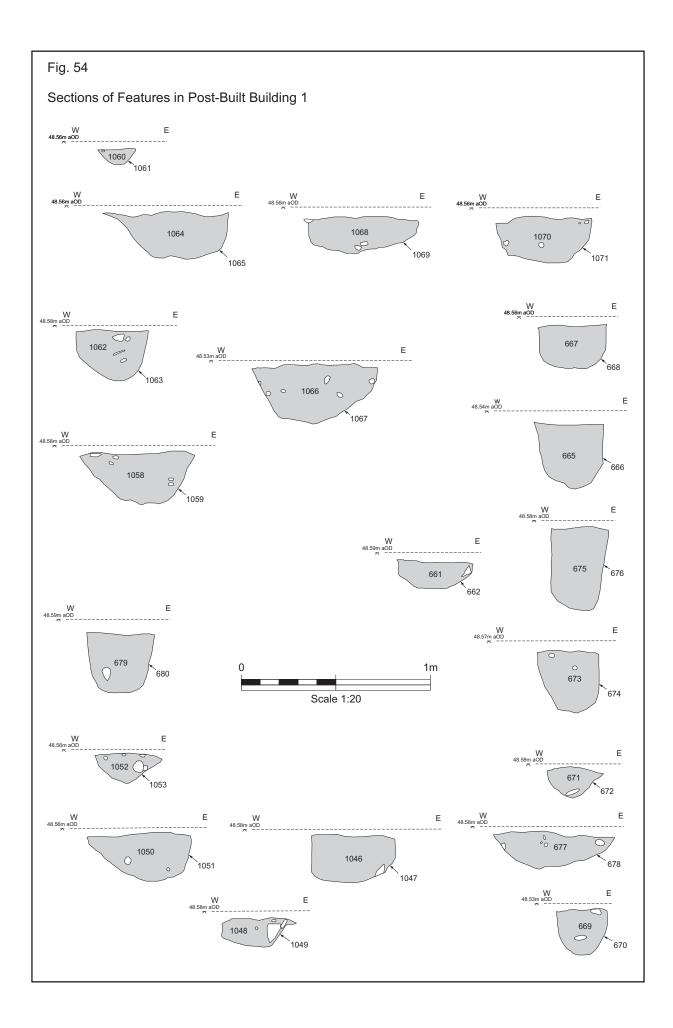
	sided sub- circular posthole			brown	with rare charcoal flecking	charred material	Medieval
013	Shallow flat- based ovoid posthole	0.36 x 0.25	0.9	Dark brown	Sandy-silt with rare charcoal flecking	Charred material	Early Medieval
1072	Vertical- sided circular posthole	0.33 x 0.31	0.29	Dark brown	Silty sand	-	Early Medieval
1074	Circular posthole	0.27 x 0.27	0.15	Dark brown	Silty sand	-	Early Medieval
1076	Deep vertical-sided flat-based circular posthole	0.41 x 0.33	0.36	Dark brown	Silty sand	Lithics	Early Medieval
1079	Shallow flat- base circular posthole	0.25 x 0.22	0.05	Dark brown	Silty sand	-	Early Medieval
Other Features							
187	Vertical- sided sub- ovoid posthole	0.4 x 0.39	0.23	Black	Sandy silt	Ceramic	Early Medieval
121	Large flat- based circular pit	1.8 x 0.86	0.45	Dark Brown- grey	Sandy silt	Ceramic, metal, unfired clay	Early Medieval

9.2. **Post-Built Building 1.** This rectangular structure (Fig. 52, 53 and 54) measured 5.5m by 3.3m internally with its long axis orientated east-west. It was situated at the southern end of the site approximately 50m from the terrace edge. It comprised 15 postholes (F665, F667, F669, F671, F673, F675, F677, F679, F1046, F1050, F1058, F1062, F1064, F1068 and F1070) averaging 0.53m diameter by 0.26m in depth. Three postholes (from east to west F1062, F1058 and F679) formed the northern long axis with three opposing postholes forming the southern axis (from east to west F667, F665, F673) with an additional three postholes which have no counterparts (F669, F671 and F675). Three postholes formed the eastern short axis (from north to south F1064, F1068 and F1070) with three opposing postholes forming the western axis (from north to south F1050, F1046 and F677) of the building with an absence of any corner postholes. The size of the postholes suggests the building was a robust construction. Two external postholes (F1060) situated 0.2m north-east of the structure and posthole (F1048) against the western wall of the building, and two internal postholes, were located within the northwest (F1052) and south (F661) of the building. An internal pit (F1066) situated in the north-east corner produced a single lithic and coarse stone fragment. No environmental samples were recovered from the structure.



Figure 52. Post-Built Building 1, looking west (scale = 2m)


Fig. 53 Plan of Post-Built Building 1) F665 2m Scale 1:50

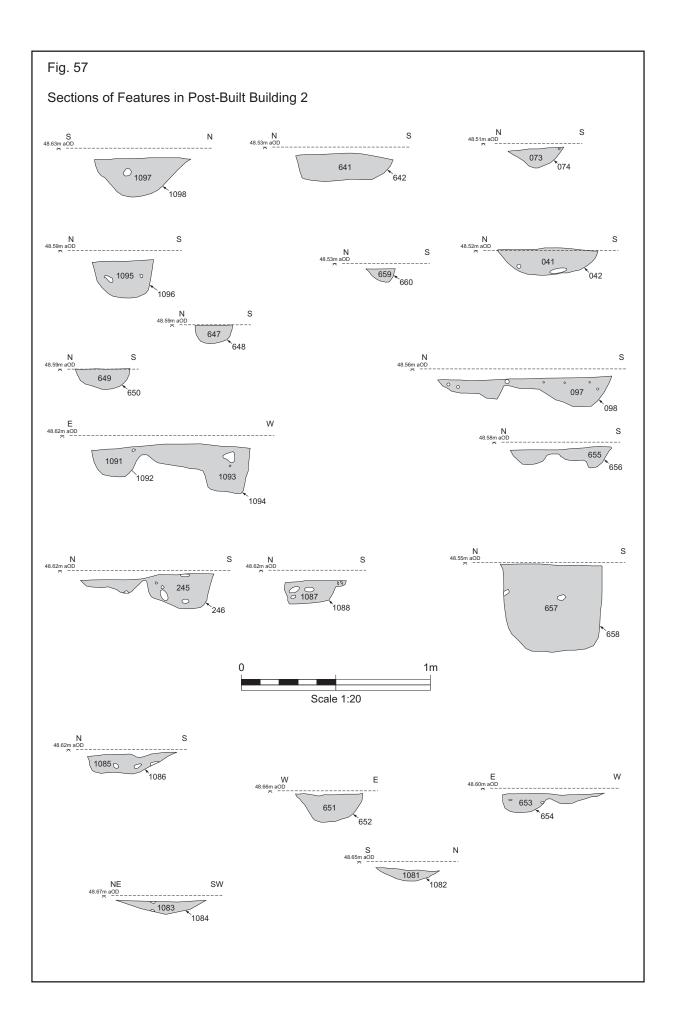


9.3. **Post-Built Building 2.** This rectangular structure (Fig. 55, 56 and 57) measured 6.13m by 4.13m internally and consisted of seven postholes (F647, F649, F1083, F1178, F1091, F1087 and F1093) and eleven double postholes (F041, F073, F097, F245, F651, F653, F655, F657, F1085, F1095 and F1097) of which F245 produced a single lithic. This building was aligned east-west along its long axis and was positioned 4.75m south of Post-Built Building 1. The postholes forming this structure had been heavily truncated. The double posthole arrangement is a very typical Anglo-Saxon building technique for constructing post and plank buildings (Hamerow 2004). Ten charred organic samples and three environmental samples were recovered from the structure.



Figure 55. Post-Built Building 2, looking east (scale = 2m)



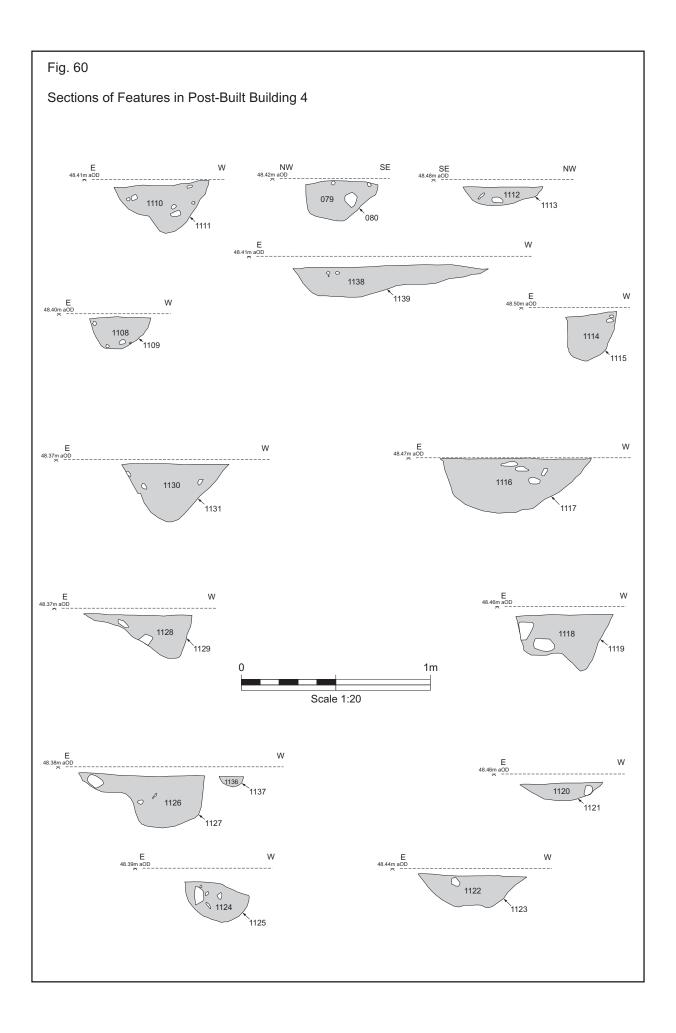


9.4. Post-Built Building 4. This rectangular structure (Fig. 58, 59 and 60) nearer to a square in plan and significantly smaller than Post-Built Buildings 1 and 2 measured 4.7m by 3.4m internally with its long axis orientated east-west. It was situated approximately 10m west of Post-Built Building 2. It comprised two axes of four postholes that were directly opposed to each other (from east to west F1108, F1130, F1128 and F1126 on the north side; from east to west F1114, F1116, F1118 and F1120 on the south side). Three uprights formed the east side of the structure (F077, F1110 and F1112) and two at the west side (F1122 and F1124) separated by a gap of 1.9m which appears to have formed a wide entrance into the structure. There were no corner postholes present. The postholes forming the structure averaged 0.52m in diameter by 0.19m deep. Other features included a stakehole (F1136), one possible double posthole (F1122), a triple posthole (F1130) and an internal pit (F1138). Posthole F1130 produced a loom weight fragment. The southern side of the feature had two exceptionally large postholes (F1116 and F1118) which formed the central two uprights, of which F1116 had sandstone, packing, and the amount of undercutting and unusual shape of the postholes suggests they had been extracted and replaced during the buildings lifespan. F1144 was interpreted as the truncated remains of a floor or debris layer which was estimated to cover 0.5m internally and external of the northern long side of the building. Unfired clay fragments were recovered from this deposit which may represent daub from the walls. A single environmental sample was recovered from posthole F1128, the other postholes having no organic material content.



Figure 58. Post-Built Building 4 looking west (scale = 2m)

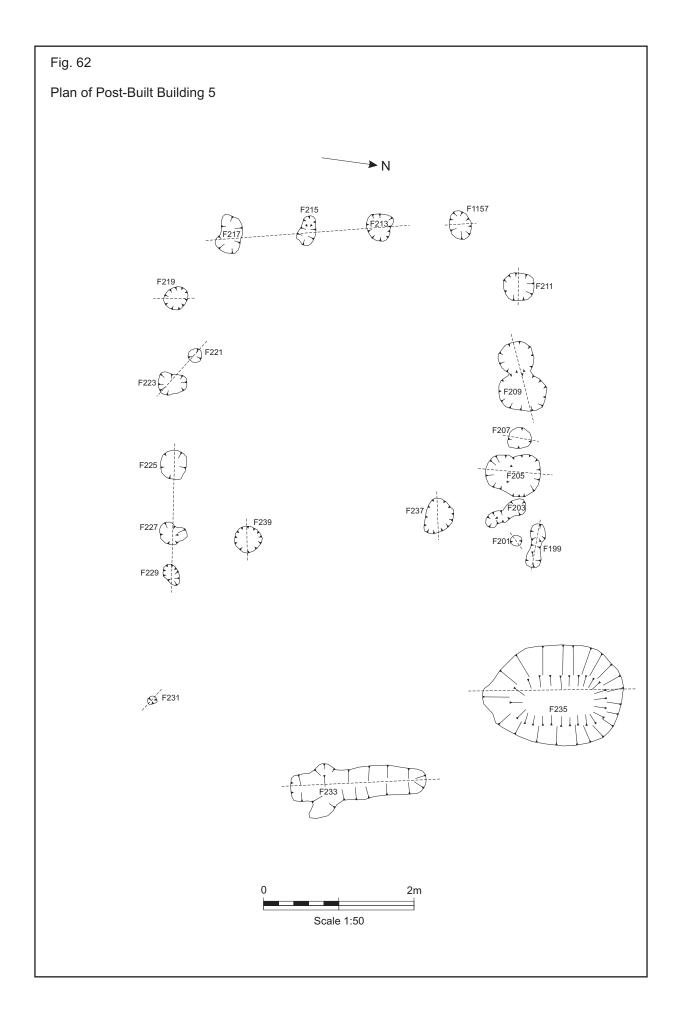
Fig. 59 Plan of Post-Built Building 4 N < F1134 2m Scale 1:50

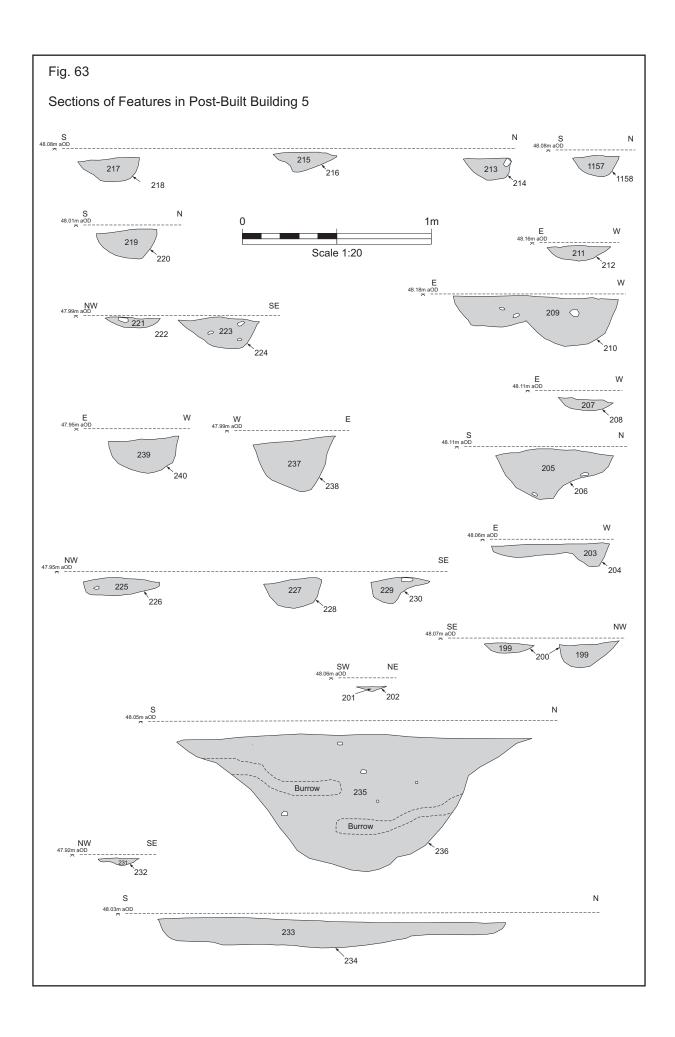


Post-Built Building 5. This structure (Fig. 61, 62 and 63) measured 4.22m by 3.9m internally and was aligned east-west along its long axis. It was very similar to PBB4 in shape, size and constructional form with a similar entrance and more square shape in plan. The wide entrances are suggestive of double doors for a farm or storage buildings such as a hayloft, granary or cart shed. It comprised 15 postholes (F203, F207, F211, F213, F215, F217, F219, F221, F223, F225, F227, F229, F231, F237, F239 and F1157) in a sub-rectangular arrangement. Both buildings were located on very close to the terrace edge, which may suggest they had a different function to the rectangular buildings 1 and 2. The north axis was comprised of two postholes (F207 and F211) and two double postholes (F205 and F209) averaging 0.34m in diameter by 0.15m in depth. The south axis was comprised of four single postholes (F219, F223, F225 and F227) averaging 0.36m in diameter by 0.16m in depth. The eastern corners seemed to have truncated postholes or possibly stakeholes (F199, F201, F203 and F229). One large external pit (F233) measuring 1.35m by 1.15m by 0.75m in depth was situated 1.2m east of the structure. The linear feature (F235) situated due east of the structure may have been the result of bioturbation in the form of burrowing activity. No finds were recovered and no direct association between the structure and the linear feature could be established.



Figure 61. Post-Built Building 5, looking west (scale = 2m)





Sunken-Featured Buildings

- 9.5. Sunken-Featured Building 1. The sub-rectangular pit feature (F015) comprising the sub-surface remains of this building (Fig. 64 and 65) measured 4.2m by 3.2m by 0.52m deep, after the start of the archaeological horizon, and was aligned east-west along its long axis and was located 9.5m due east of PBB1. Two opposed postholes were located internally, in the centre of the short sides of the pit. The western posthole (F1015) measured 0.45m by 0.49m by 0.53m in depth and contained packing stones. The eastern posthole (F1017) measured 0.34m by 0.34m by 0.25m deep and also included packing stones. A sub-rectangular feature (F1019) directly to the east of posthole F1017 measured 0.28m by 0.17m by 0.13m deep, and has been interpreted as a posthole which was support or shoring for the main timber upright. Unfortunately only half the structure survived intact after being partially excavated by a mechanical digger on the initial strip, when it was thought to be a natural hollow filled with topsoil. The intact half produced daub, fired and un-fired clay, animal bone and teeth, six ceramic sherds, a single lithic, a single metal find, and three coarse stone objects stacked together located on the base on the north-east side. The structure showed no signs of external or internal features
- 9.6. **Sunken-Featured Building 2.** The sub-rectangular pit feature (F017) comprising the sub-surface remains of this building (Fig. 64 and 66) measured 4.5m by 3.6m by 0.29m deep and was aligned east-west along its long axis. It was situated 0.5m southwest of SFB1. Two opposed postholes were located internally, in the centre of the short sides of the pit. The western posthole (F1025) measured 0.31m by 0.26m by 0.28m deep. The eastern posthole (F1142) measured 0.45m by 0.3m by 0.43m deep. Two coarse stone implements, animal bone and teeth, fired clay, a single lithic and seven ceramic sherds were recovered from this building.
- 9.7. Sunken-Featured Building 3. This slightly irregular, sub-rectangular pit feature (F019) comprising the sub-surface remains of this building (Fig. 64 and 67) measured 3.5m by 2.5m by 0.42m deep and was aligned approximately east-west along its long axis. It was located 1.3m south-east of PBB1 and 1.3m west of SFB2. This structure may have cut PBB3 on its south side. Two postholes were located centrally along the short axes. The western posthole measured 0.35m by 0.21m by 0.23m deep and was slightly undercutting, possibly indicating post extraction. The eastern posthole (F1021) measured 0.27m by 0.27m by 0.33m deep. Finds recovered from this feature included animal tooth and bone, possible slag, fired clay, two ceramic sherds, a single lithic, a single metal find and daub.



Figure 64. Sunken-Featured Building 1 in foreground, SFB2 central and SFB3 to the back, looking south-west (scale = 2m)

Fig. 65 Plan and Sections of Sunken-Featured Building 1 015 Plan Scale 1:50 Section Scale 1:20

Fig. 66 Plan and Sections of Sunken-Featured Building 2 South Facing Section East Facing Section SFB2 Hno East Facing Section North Facing Section West Facing Section West Facing Section 018 N Section Scale 1:20 Plan Scale 1:50

Fig. 67 Plan and Sections of Sunken-Featured Building 3 North-East Facing Section North-West Facing Section NE 48.63m aOD SW North-West Facing Section South-East Facing Section SFB3 019 South-East Facing Section NE South-West Facing Section 0 1021 019 Section Scale 1:20 Plan Scale 1:50

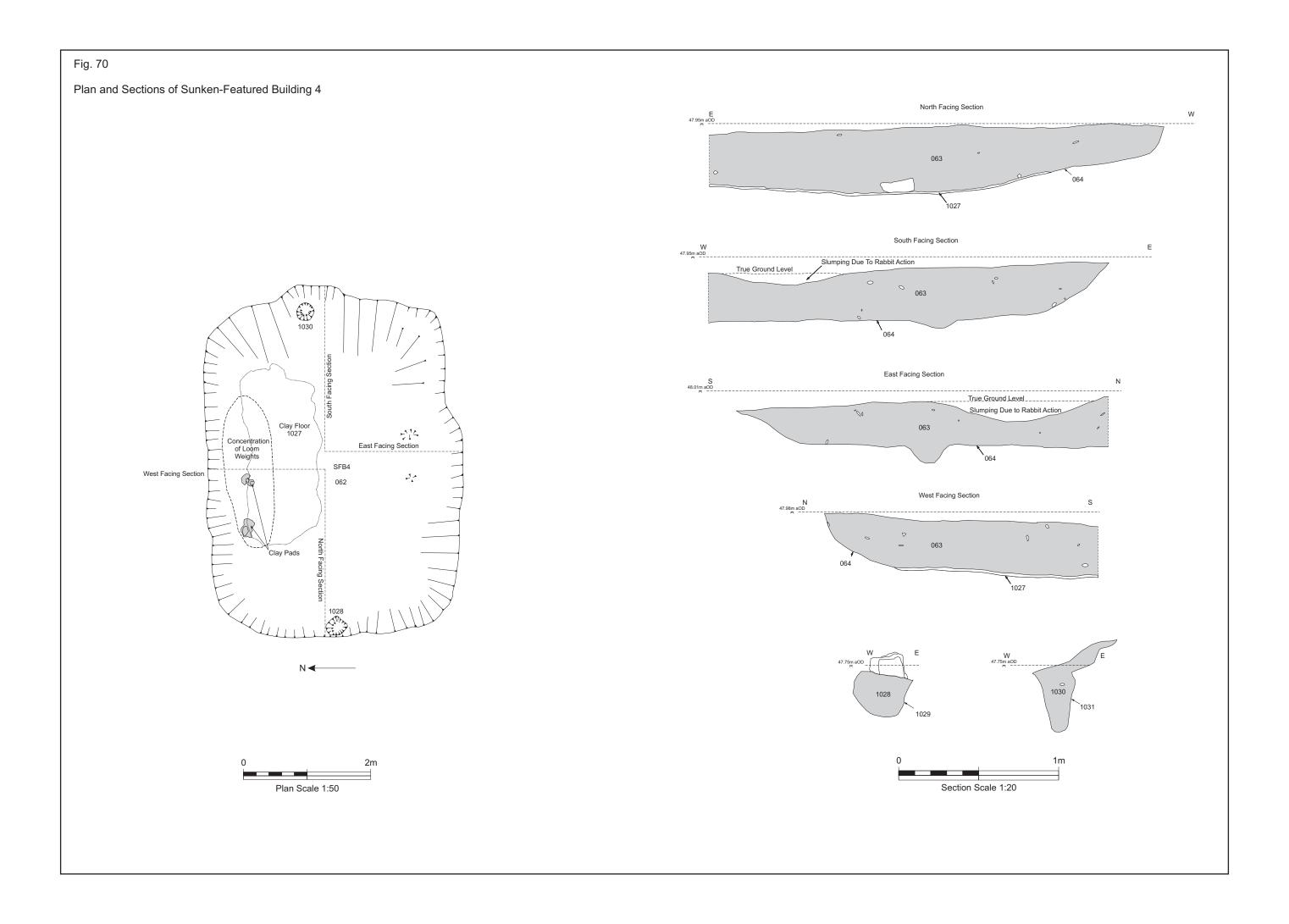
9.8. Sunken Featured Building 4. This rectangular pit feature (F063) comprising the subsurface remains of this building (Fig. 68 and 70) measured 5.5m by 4.0m by 0.38m deep and was the largest SFB on the site. It was situated 34m south-east of PBB2 and roughly 25m east of PBB5 on a fine river deposited sand band. The structure was aligned eastwest along its long axis. Two opposed postholes were situated inside the pit cut, centrally along the short sides. The western posthole (F1028) measured 0.38m by 0.3m by 0.25m deep. The eastern posthole (F1030) measured 0.27m by 0.24m by 0.38m deep. The structure produced unfired clay, charred animal bone, four metal finds, numerous fragments of unfired loom weights, a single whole loom weight and a single polychrome glass bead. This structure had a clay floor (F1027) (Fig. 69) in the north side of the pit, with two larger lumps of clay spaced approximately one metre apart. Most of the loom weight fragments were recovered from this area suggesting that this part of the building is where the loom was situated.



Figure 68. Sunken-Featured Building 4, looking north (scale = 2m)



Figure 69. Sunken-Featured Building 4, clay post-pads for loom, looking north (scale = 0.5m)



9.9. Sunken Featured Building 5. This sub-rectangular pit structure (Fig. 71 and 72) measured 4.9m by 4.0m by 0.45m deep and was aligned east-west along its long axis. It was situated 19m south of PBB4 and 22m north-west of PBB5. The western posthole (F1045) was situated 0.15m internally of the pit cut and measured 0.45m by 0.3m by 0.14m deep and included post-packing. The eastern posthole (F1036) was large measuring 0.54m by 0.47m by 0.46m in depth, with substantial post-packing being utilised. A large animal bone was recovered from the base of the posthole. This structure yielded a substantial amount of clay (F1038) from the base of the pit, measuring up to 0.05m thick. This most likely represents a clay floor. This structure produced three ceramic sherds, six metal fragments, slag, possible glass slag, daub, unfired and fired clay, and animal bone fragments.



Figure 71. Sunken-Featured Building 5, looking south (scale = 2m)

Fig. 72 Plan and Sections of Sunken-Featured Building 5 West Facing Section North Facing Section 1038 South Facing Section East Facing Section West Facing Section East Facing Section Plan Scale 1:50 Section Scale 1:20

9.10. **Sunken Featured Building 6.** This sub-rectangular pit structure (Fig 73 and 77) measured 3.5m by 2.7m by 0.44m deep and was aligned north-east south-west. It was located on a very sandy gravel band 170m north-west of PBB1. Two postholes are located along the short central axes. The northern posthole of the building measured 0.55m by 0.55m by 0.3m deep. The southern posthole measured 0.31m by 0.34m deep. The pit feature produced a loom weight fragment, daub, animal bone, a single lithic find and 14 ceramic sherds.


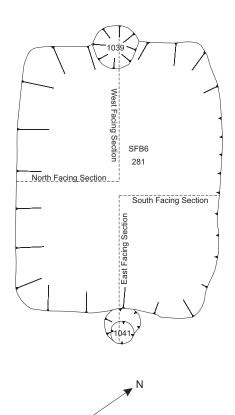
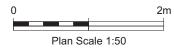


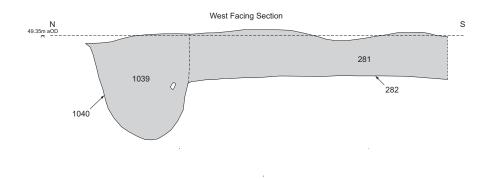
Figure 73. Sunken-Featured Building 6, looking north-west (scale = 2m)

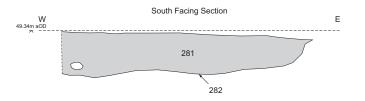
Fig. 74


Plan and Sections of Sunken-Featured Building 6

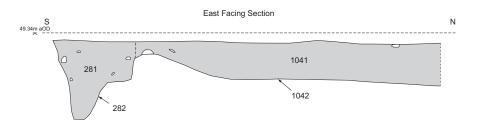


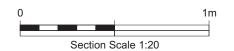








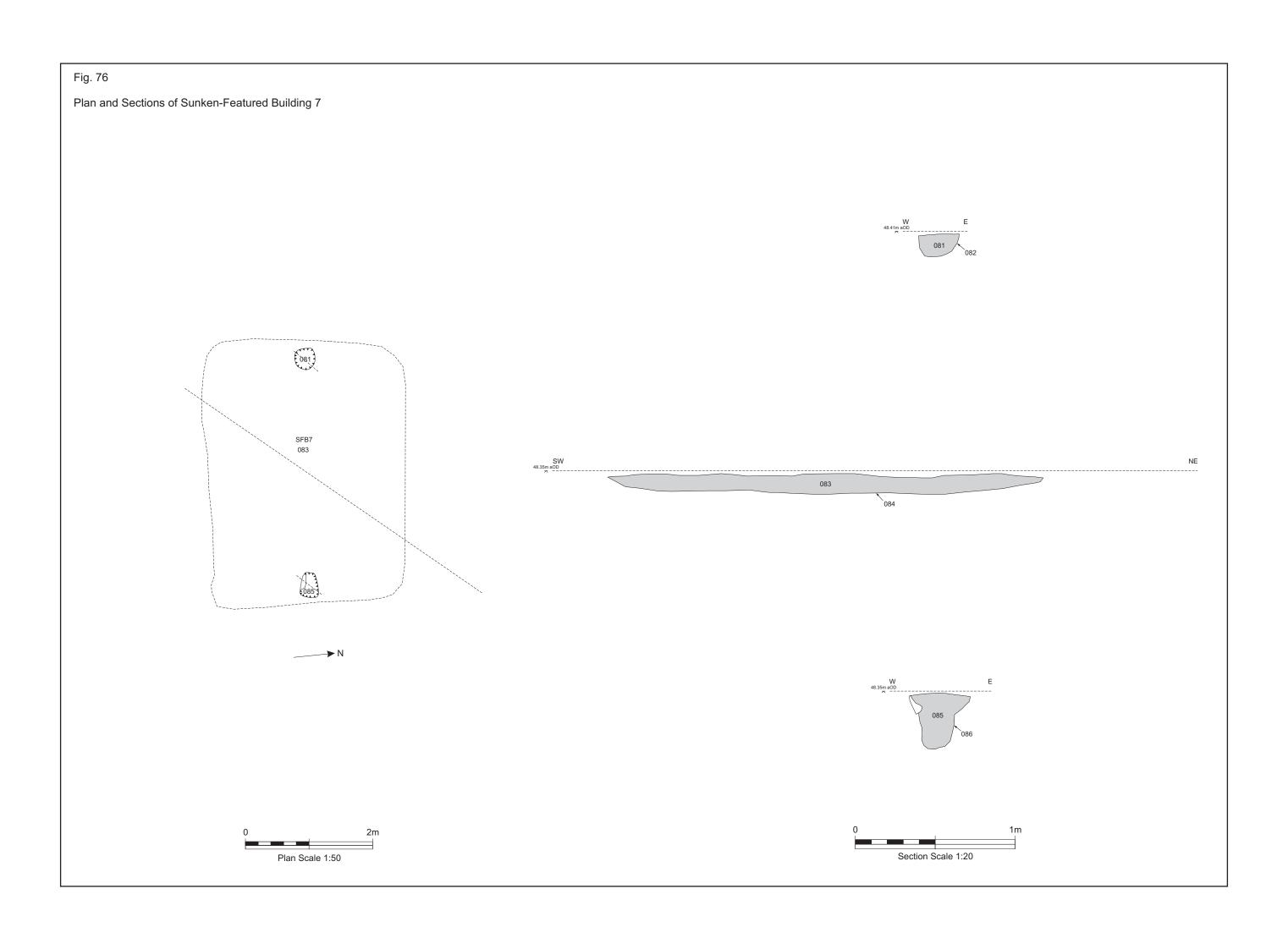




9.11. **Sunken Featured Building 7.** This sub-rectangular pit structure (Fig. 75 and 76) was heavily truncated. It measured 4.1m by 3.0m by 0.09m deep and was aligned east-west along its long axis. It was located 6.0m west of PBB 2 and 5.3m south-east of Post-Built Building 4. The western posthole (F081) measured 0.17m by 0.15m by 0.14m deep. The eastern posthole (F085) measured 0.4m by 0.39m by 0.31m deep and included post-packing. The pit feature produced daub, a single lithic find and a single black-and-white glass bead.



Figure 75. Sunken-Featured Building 7, looking east (scale = 2m)

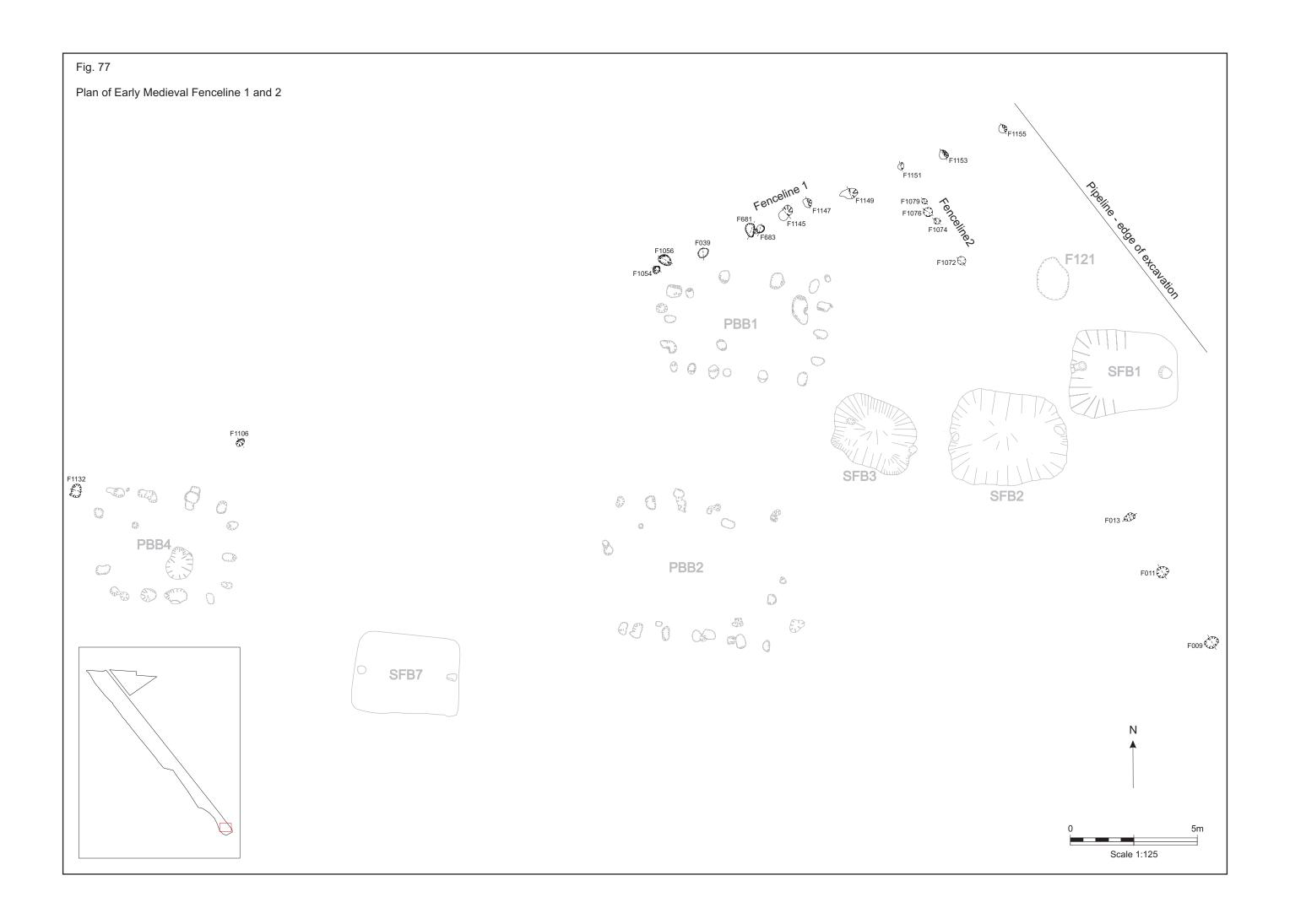



- 9.12. *Early Medieval Fence Line 1.* Located immediately north of the concentration of Early Medieval buildings was a fence line (Fig. 77 and 78) consisting of eleven postholes (F039, F681, F683, F1054, F1056, F1145, F1147, F1149, F1151, F1153 and F1155), orientated on a north-east south-west alignment which seems to terminate 0.85m north of the north-west corner of PBB1, whilst at the other end the fence line continued below the trench edge. The positioning marks the northern limits of the settlement. The feature most likely continues outside of the excavation area to the east and continued to the west of the settlement north of PBB4 with postholes F1106 and F1132. The postholes averaged 0.42m in diameter and 0.23m in depth.
- 9.13. *Early Medieval Fence line 2.* A line of postholes running south, perpendicular to Early Medieval Fence Line 1 was formed by postholes F1079, F1076, F1074 and F1072 and seems to terminate after 4.3m and continue again in the same alignment 3.0m south of SFBs 1 and 2, with F013, F011 and F009. This second fence alignment (Fig. 77 and 78) appears to represents an internal division within the settlement.

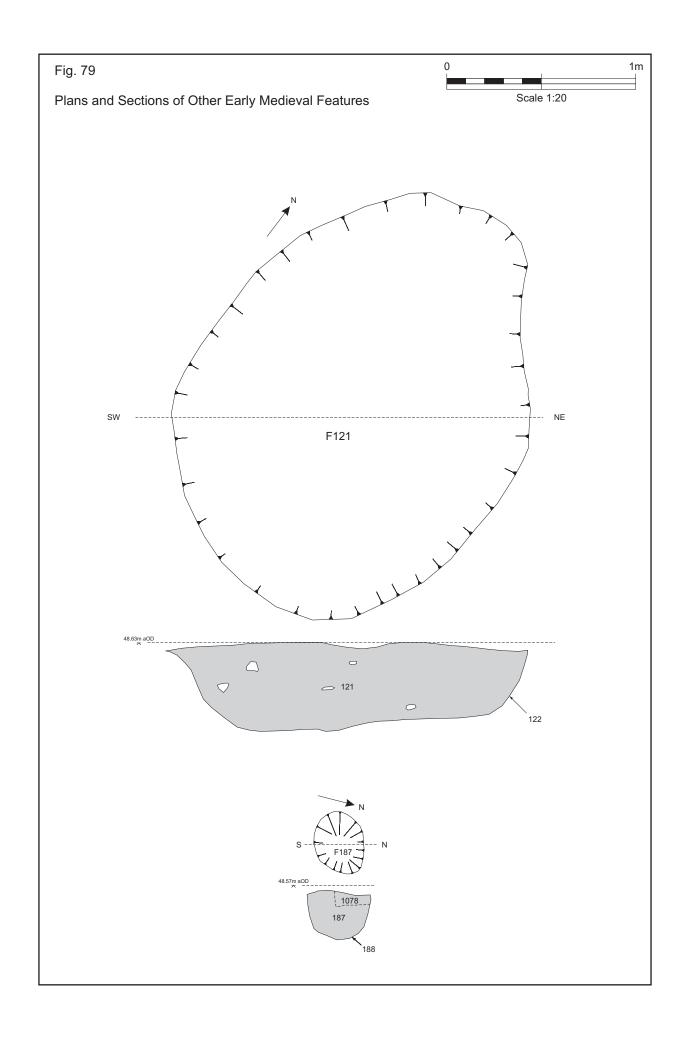
9.14. Other Early Medieval Features

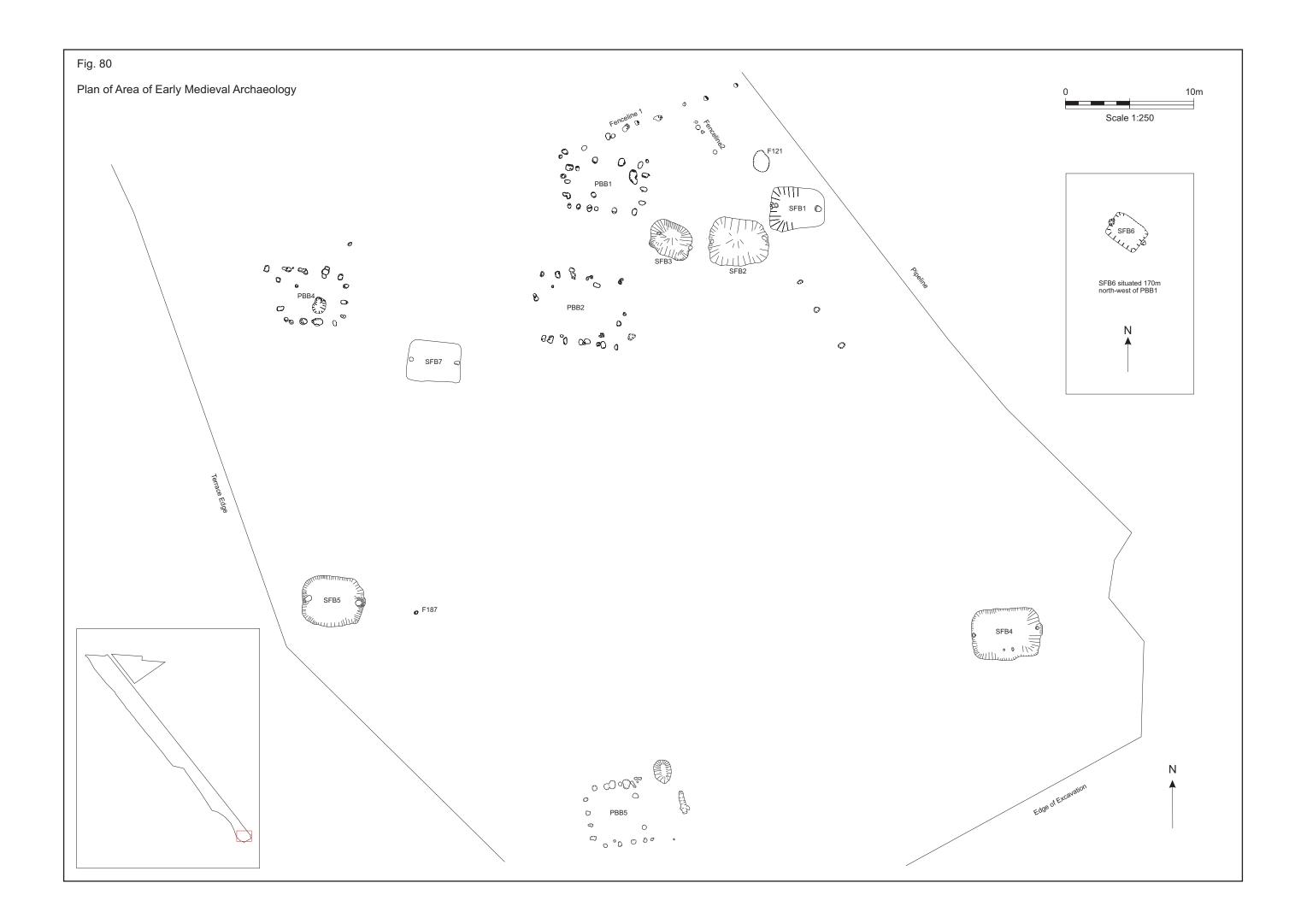
Pit F121. This pit (Fig. 79) was situated 17m due south of SFB2 and 15m north-west of SFB4. Circular in plan it measured 1.9m by 1.74m by 0.45m deep. The east side of the feature was steep and the west side was gently sloping. The base was flat with a single dark brown (7.5YR3/2) sandy silt fill. Three ceramic sherds, animal teeth, a metal find and charred organic material were recovered from the feature suggesting it to be of early medieval date.

Posthole F187. This posthole (Fig. 80) was situated 3.8m due east of SFB5. Sub-oval in plan it measured 0.43m by 0.39m by 0.23m deep. It had moderate to gently sloping sides, a u-shaped base with a single black (5YR2.5/1) sandy silt fill. A single pottery sherd was recovered from the feature.










10. Other Features of Unknown Date

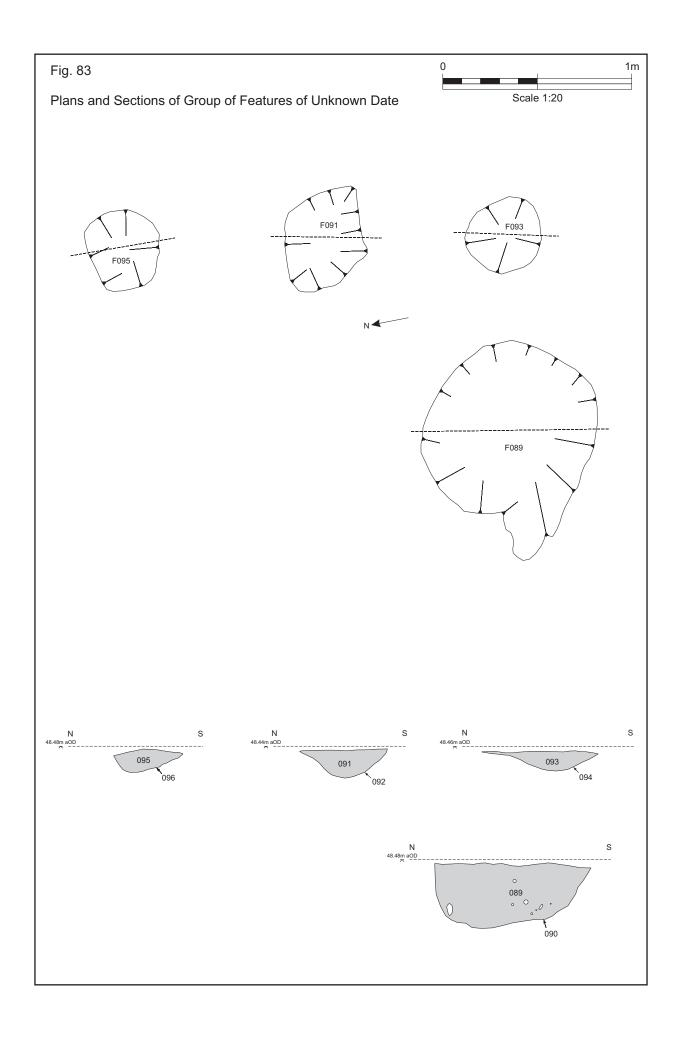
A number of other features (Fig. 81 - 103), which cannot easily be ascribed to a period, were also discovered during the excavation. They included:

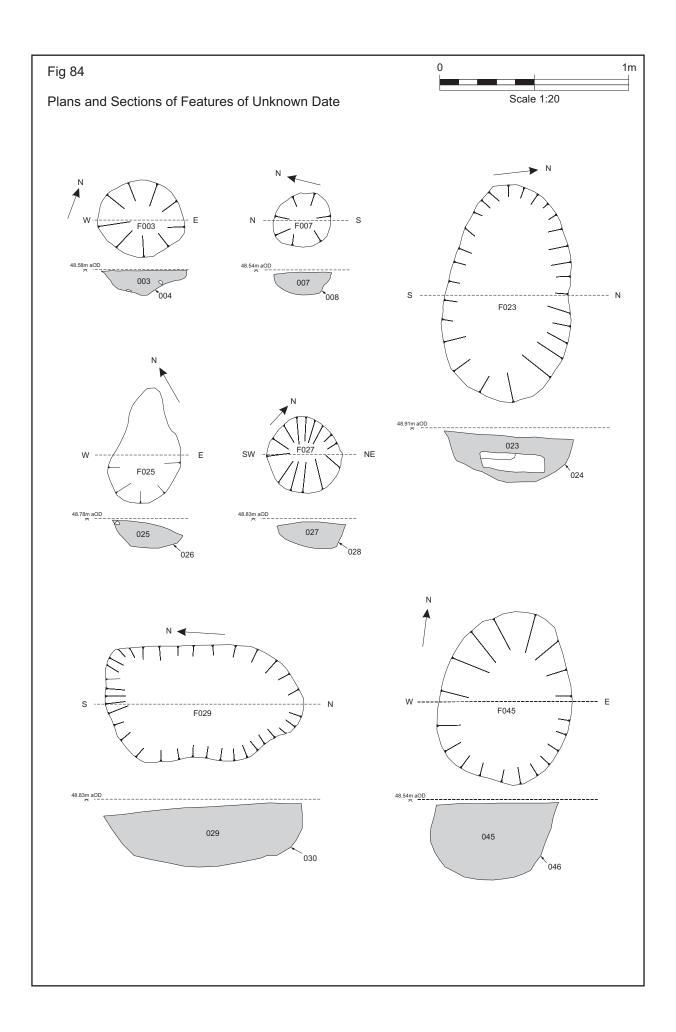
- **Possible Post-Built Structure 11.** This structure (Fig. 81 and 82) was located 36.0m south of PBB14 and 43.0m west of PBB12. Sub-circular in plan it measured 1.9m by 1.25m internally and comprised five double postholes (F419, F421, F425, F427 and F429) and one single posthole (F423). The presence of double postholes may represent a phased structure which has experienced alterations, strengthening or rebuild. No finds were recovered from the structure. The postholes produced a small amount of charred material.
- Group of Features. This group of features (Fig. 83) was situated 6.0m south of SFB7 and 10m north-east of SFB5 and comprised one pit (F089) and three postholes (F091, F093 and F095). Pit F089 was circular in plan and measured 0.98m by 0.9m by 0.38m deep with steep sloping sides, a shallow-U shaped base and a single dark brown (7.5YR3/3) silty sand fill. Animal teeth and bone fragments were recovered as well as a small amount of charred material. Three large postholes spaced 0.6m apart on a north-south alignment are positioned 0.4m to the east of pit F089. They averaged 0.49m in diameter by 0.09m deep. The fills were similar to that of F089 and given their proximity there may be an argument for some posthole installation around pit F089, the latter being used for domestic refuse.
- *Pits.* There was 88 individual pits (F003, F023, F025, F029, F045, F047, F049, F051, F053, F055, F057, F059, F061, F075, F089, F099, F109, F123, F157, F163, F169, F171, F249, F261, F271, F273, F277, F279, F283, F339, F343, F347, F351, F363, F405, F437, F439, F485, F487, F543, F575, F577, F583, F599, F601, F603, F625, F705, F707, F717, F719, F721, F723, F727, F731, F743, F745, F751, F753, F755, F757, F759, F761, F763, F785, F791, F793, F861, F869, F901, F911, F913, F915, F925, F937, F939, F943, F945, F947, F955, F957, F961, F965, F969, F979, F995, F1005 and F1011). Two produced unknown ceramic (F051 and F055), six produced quantities of animal bone/teeth (F049, F055, F089, F439, F599 and F943) and 30 produced charred organic material. 21 pits measured less than 0.5m in diameter, 37 were between 0.5m and 1.0m, and 26 were larger than 1.0m, and the maximum depth of any pit feature was 0.4m. Pit F055 was situated 17m due south of SFB2 and 15m north-west of SFB4. Sub-circular in plan it measured 1.2m by 1.18m by 0.35m deep with moderately sloping sides, a U-shaped base and a single dark brown (10YR3/3) sandy silt fill. Two sherds of unidentified pottery, animal teeth and a glass bead fragment were recovered from the feature. Charred organic material and an environmental sample were recovered from this feature.
- Postholes. There were 68 individual postholes (F007, F009, F011, F013, F027, F077, F087, F091, F093, F095, F101, F149, F159, F161, F175, F177, F179, F189, F191, F193, F303, F305, F327, F329, F333, F349, F359, F367, F373, F375, F389, F391, F393, F407, F409, F491, F493, F495, F497, F499, F511, F607, F617, F619, F621, F623, F627, F737, F739, F747, F851, F871, F923, F927, F931, F941, F963, F981, F983, F999, F1017, F1101, F1157, F1201, F1219, F1211, F1221 and F1213) and five double postholes (F307, F331, F365, F387 and F1140), of which 18 out of the 87 features produced charred organic material (F091, F159, F349, F359, F375, F407, F409, F491, F493, F499, F607, F627, F737, F927, F941, F305, F331 and F307). The features interpreted as double postholes

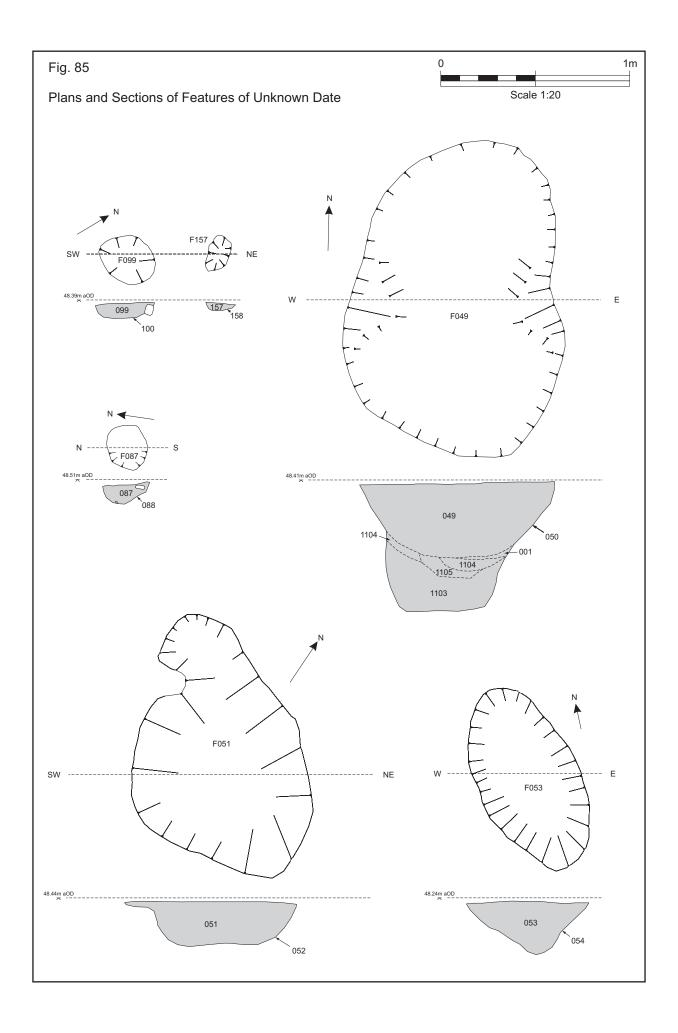
- averaged 0.51m in diameter by 0.18m in depth. The maximum width of any posthole was 0.6m with a maximum depth of 0.38m.
- *Hearths.* There were 16 hearths (F043, F115, F173, F263, F265, F269, F275, F309, F337, F371, F377, F385, F413, F415, F631, F685, F695 and F959) of which F275 produced a lithic, F265 produced a single ceramic sherd as well as a coarse stone implement, F043 produced a single coarse stone implement, two features produced animal bone (F371 and F377), and F263 produced daub. The average diameter was 0.86m by 0.14m in depth.
- *Linear features.* There were five linear features (F037, F065, F185, F379 and F489) of which two produced charred organic material. The maximum length surviving in the trench for any of these was 21.0m with the deepest feature measuring 0.2m deep.

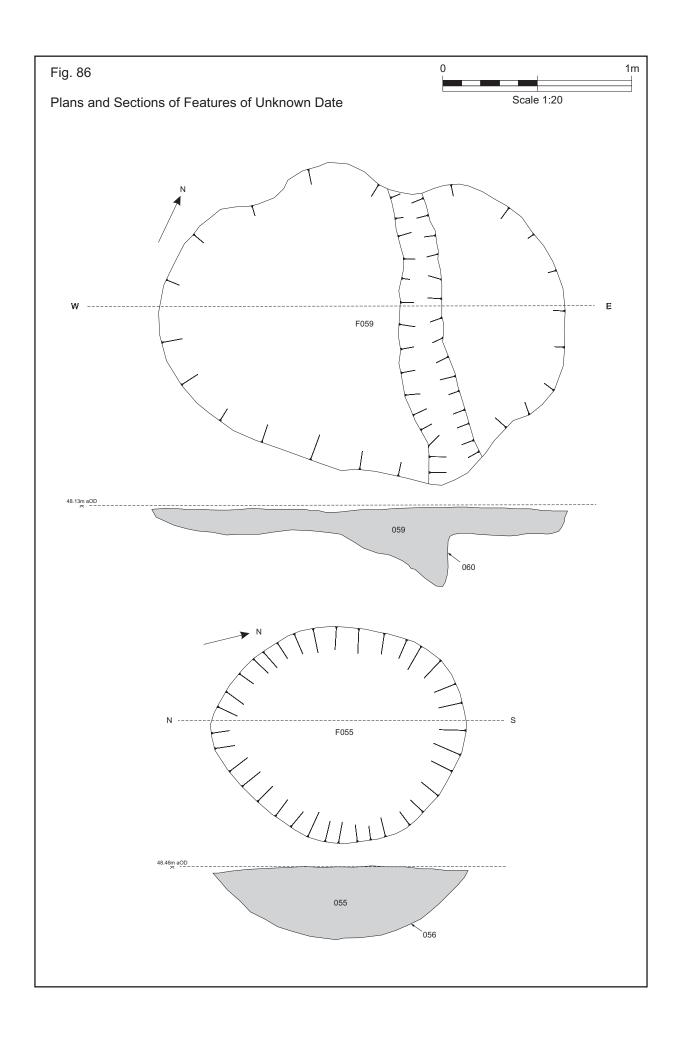
Fig. 81 Plan of Possible Post-Built Structure 11 Ν 1m Scale 1:20

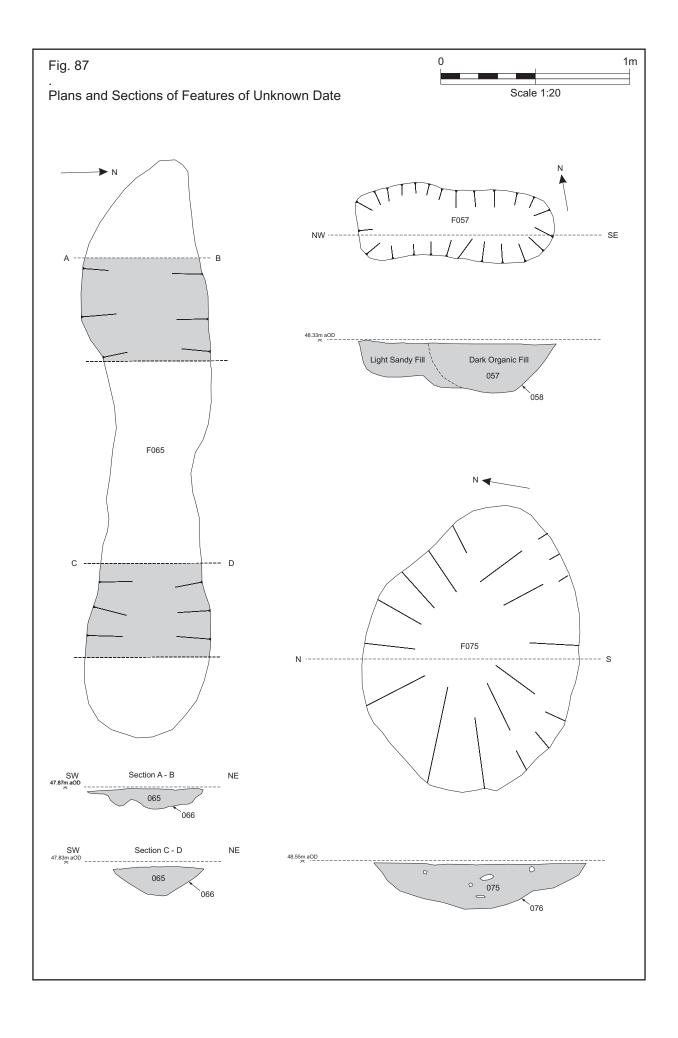


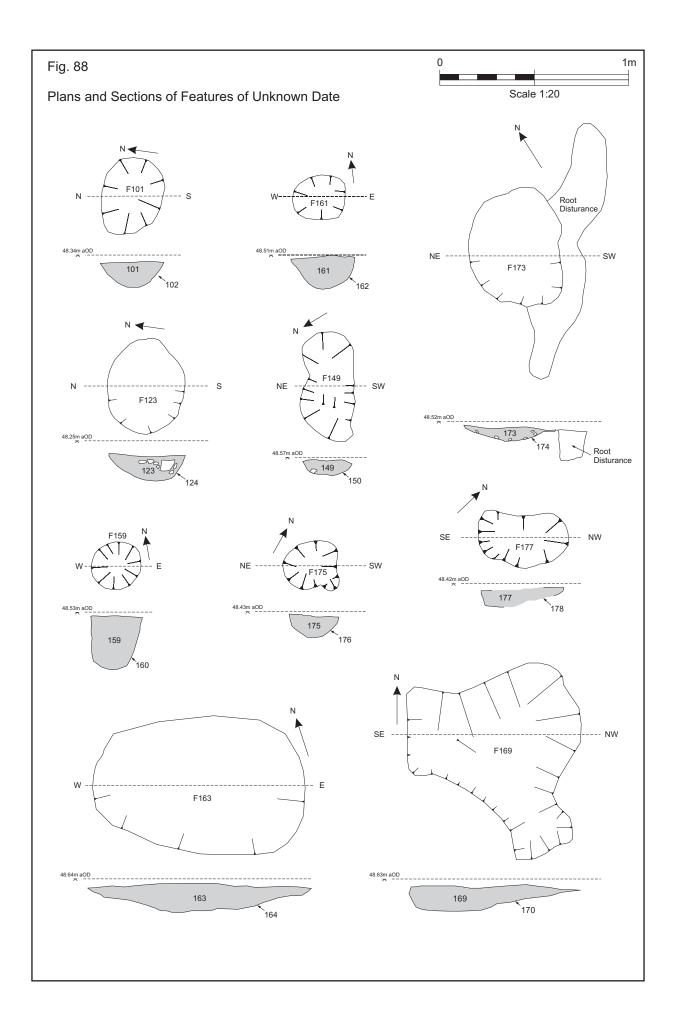


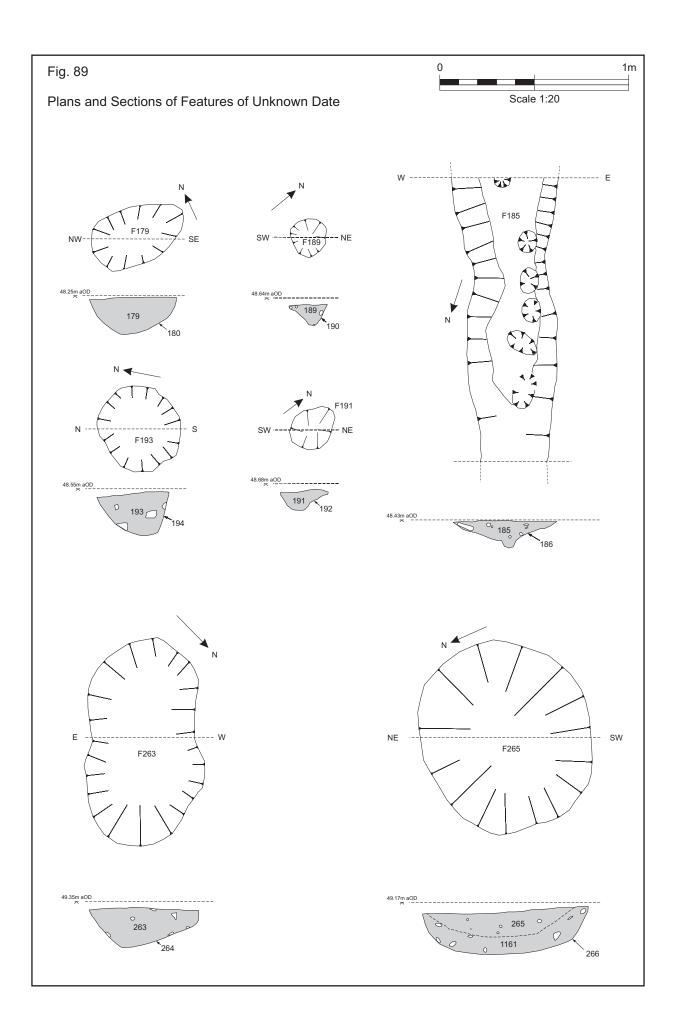


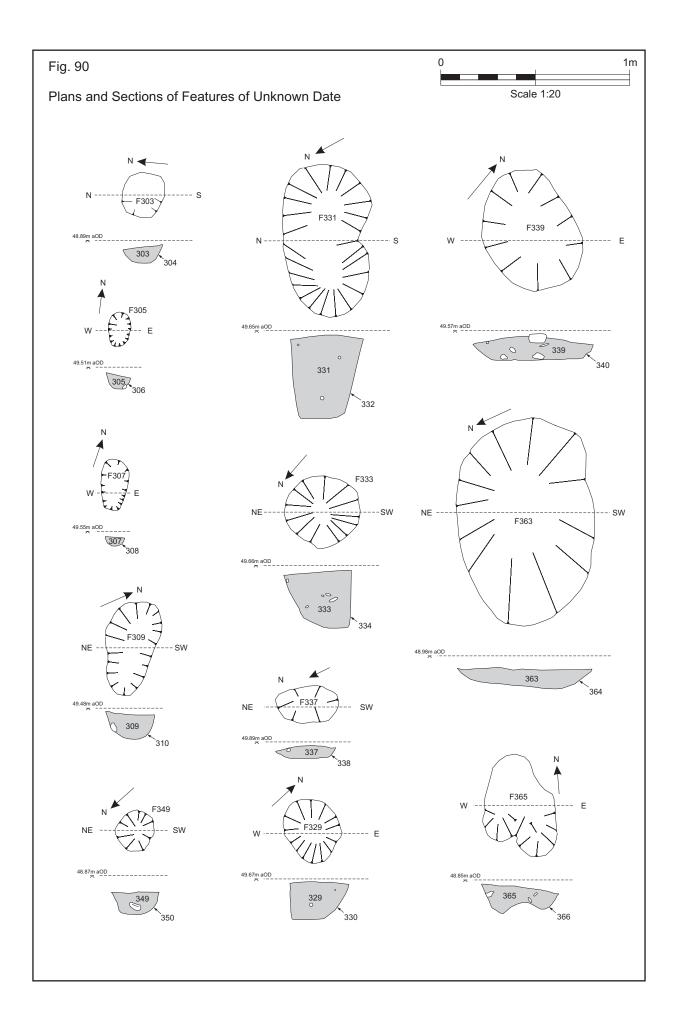


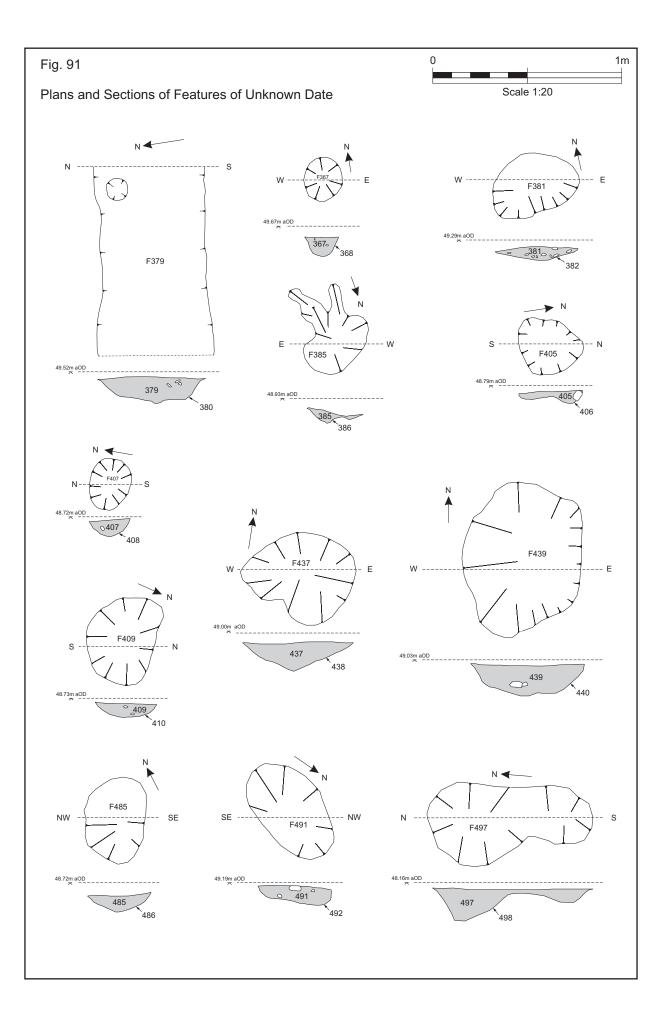


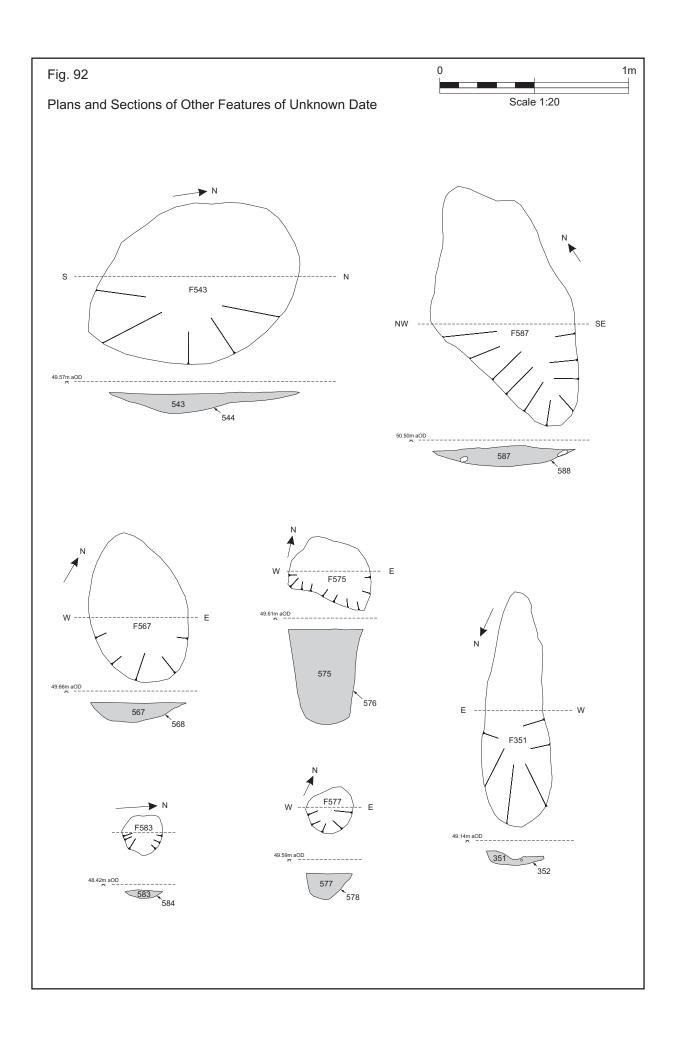


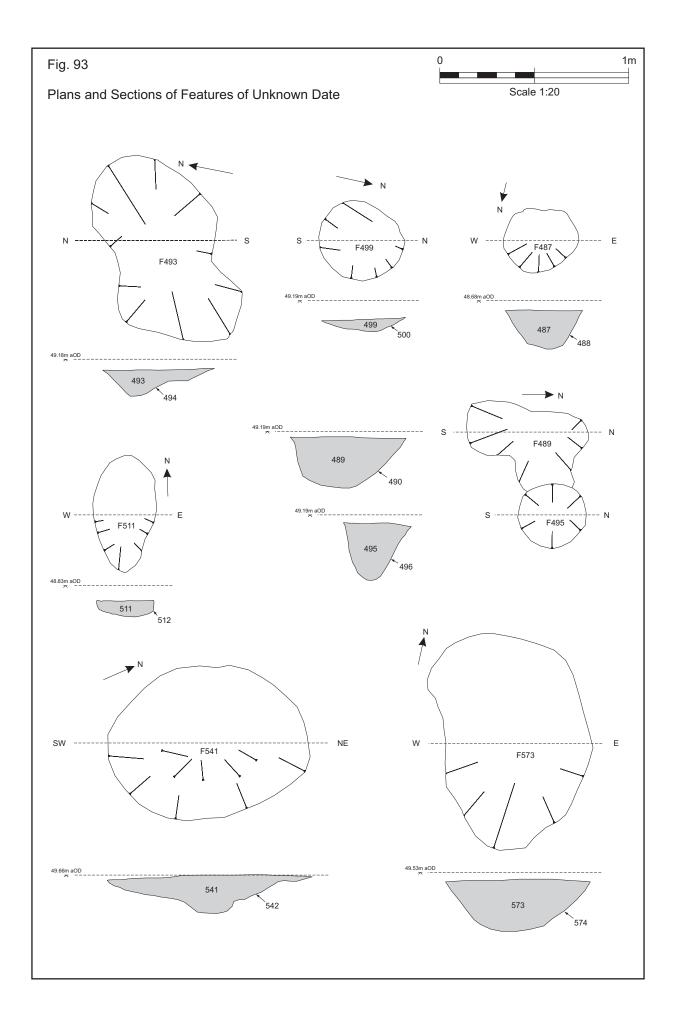


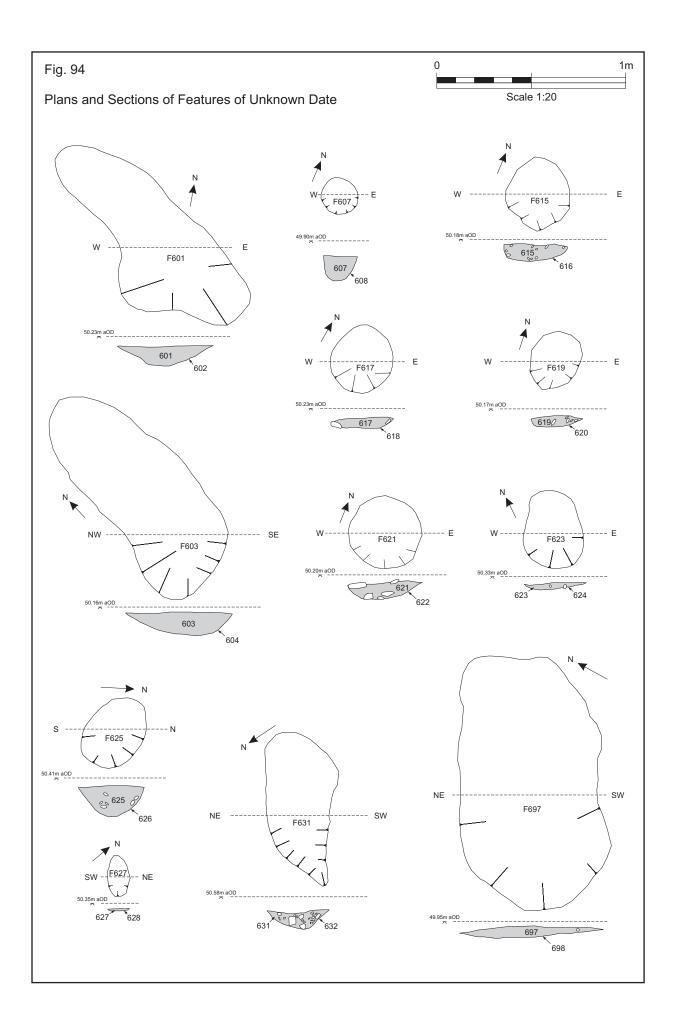


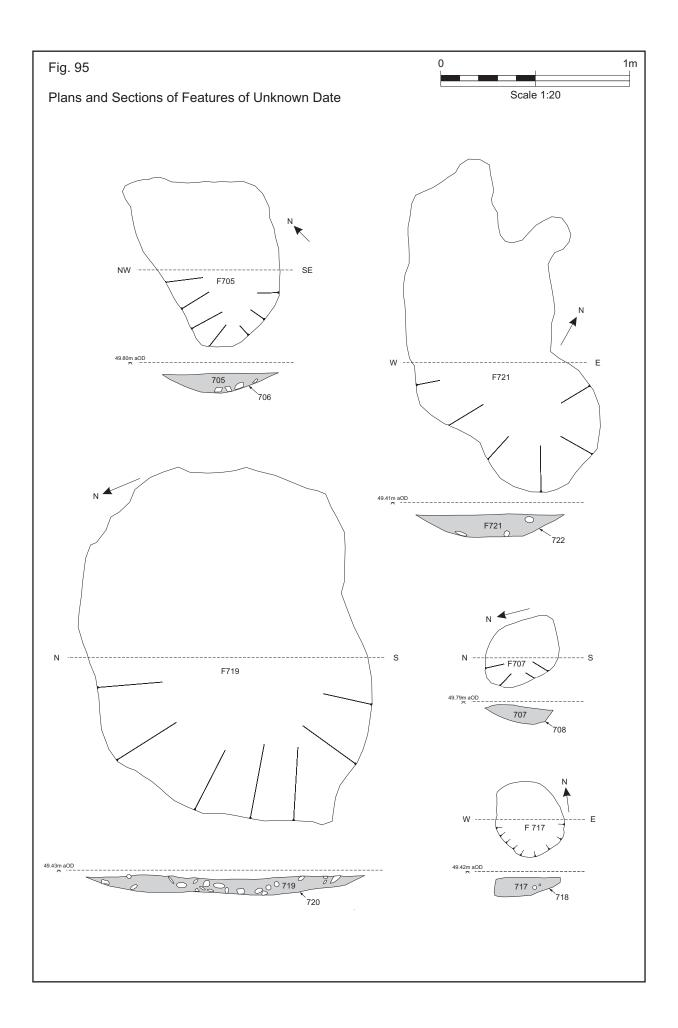


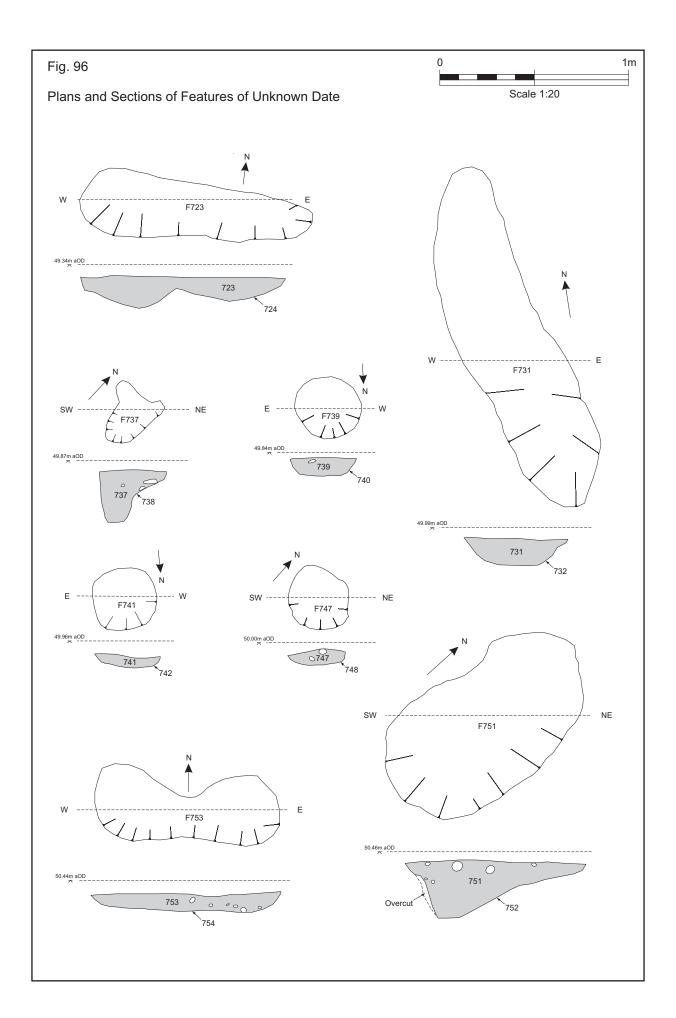


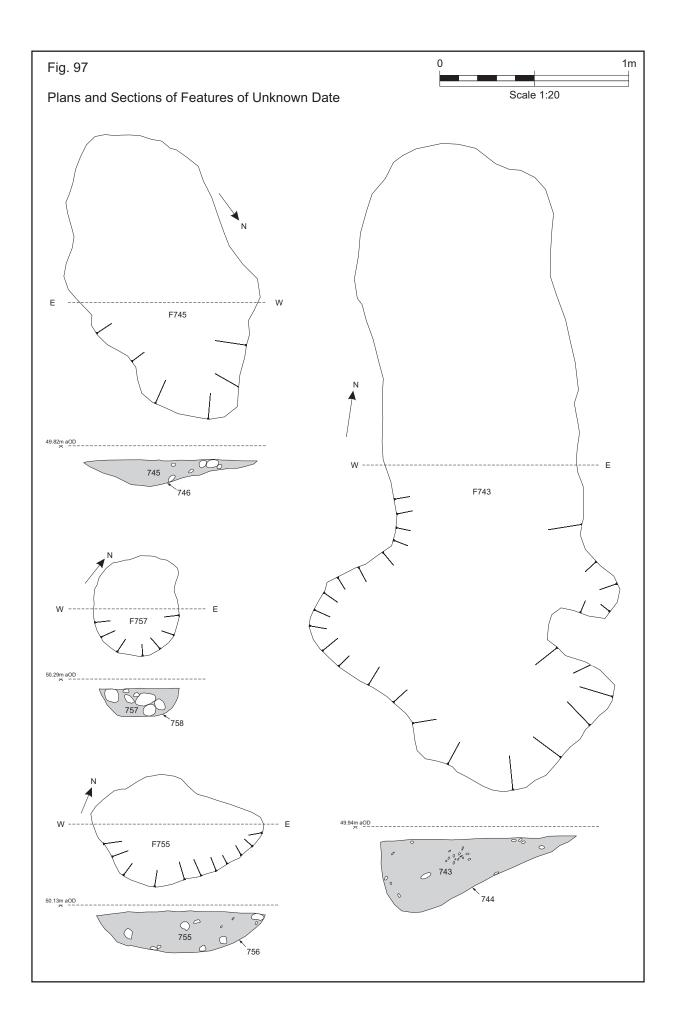


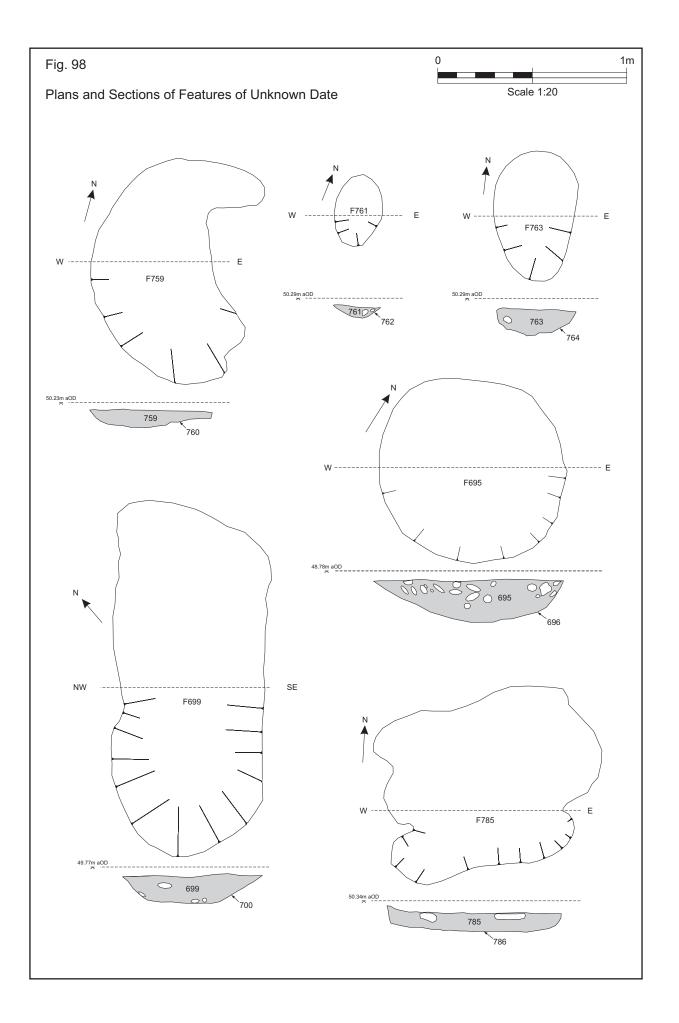


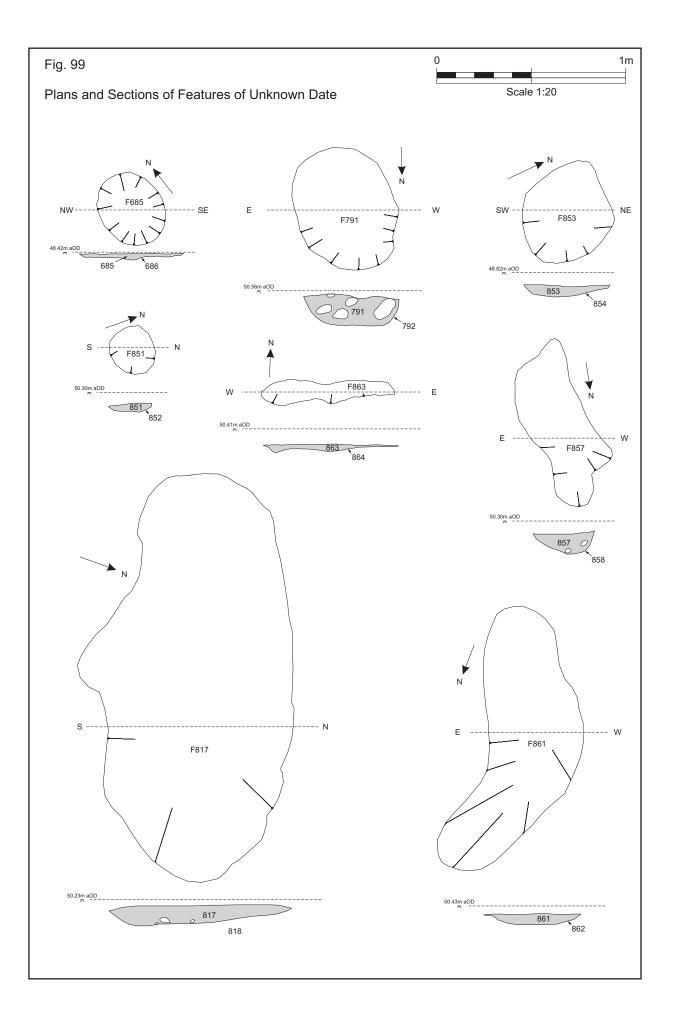


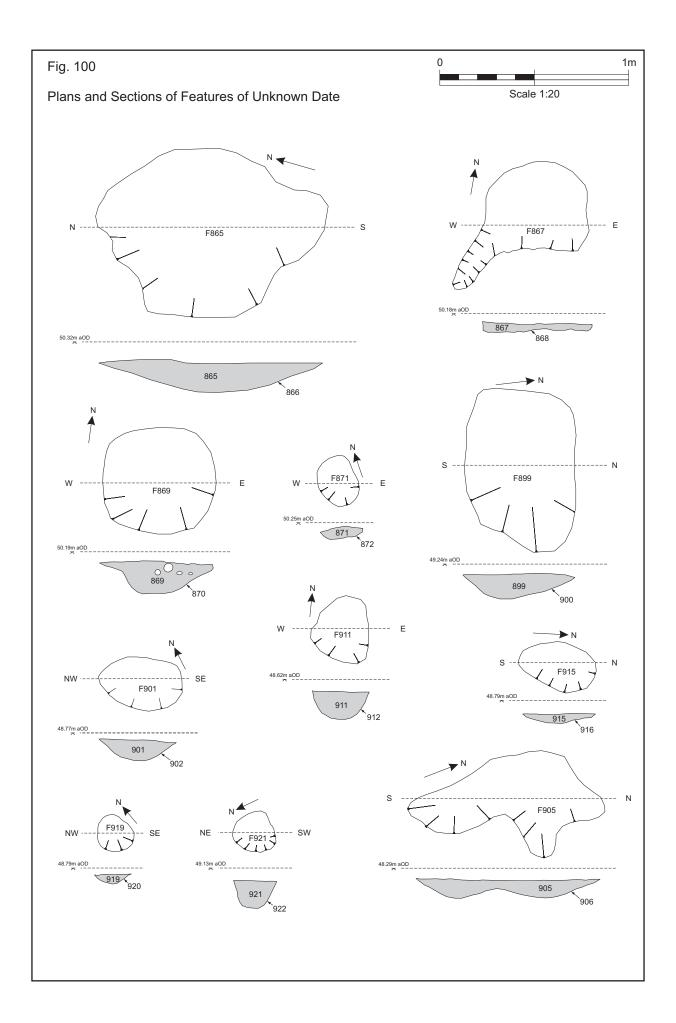


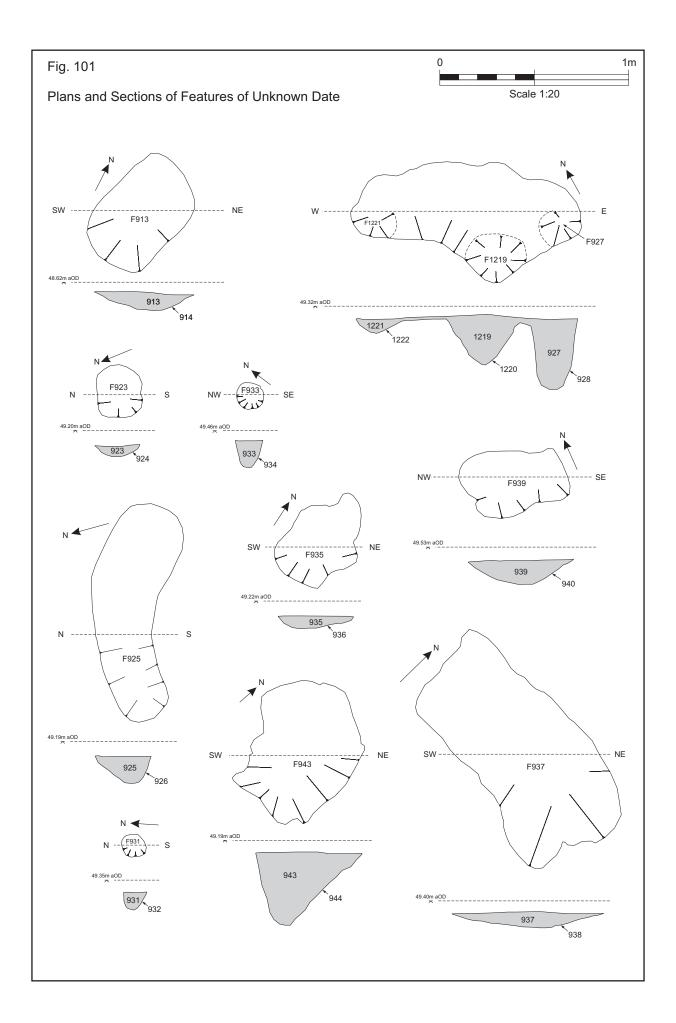


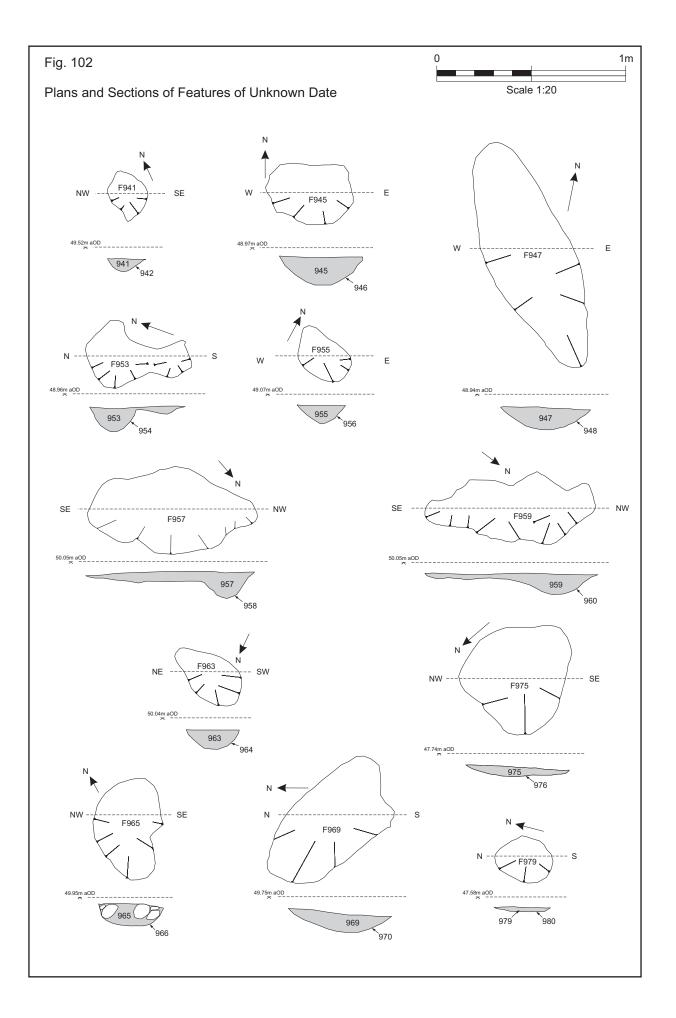












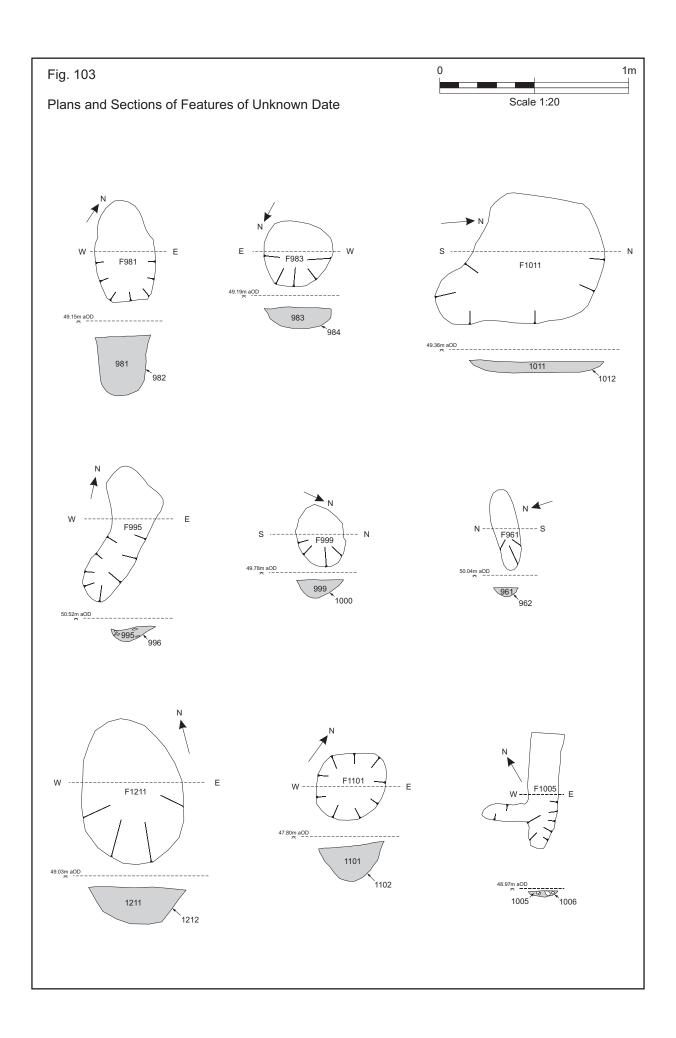


Table 8. Features of Unknown date

Context Number	Description	Max Dimensions (m.)	Max depth	Colour of fill	Texture of fill	Small Finds	Provisional Date / ¹⁴ Cdates bp (uncal.)
Possible Post-Built Structure 11							(uncan)
423	Sub-circular posthole	0.21 x 0.18	0.05	Dark greyish brown	Sandy-silt with rare charcoal flecking	Charred material	-
419	Possible double posthole	0.86 x 0.16	0.14	Dark greyish brown	Sandy-silt with rare charcoal flecking	Charred material	-
421	Sub-ovoid double posthole	0.72 x 0.22	0.15	Dark greyish brown	Sandy-silt with rare charcoal flecking	Charred material	-
425	Sub-ovoid double posthole	0.3 x 0.19	0.1	Dark greyish brown	Silty sand	-	-
427	Sub-ovoid double posthole	0.62 x 0.28	0.13	Dark greyish brown	Silty sand	-	-
429	Figure '8' double posthole	0.17 x 0.16	0.09	Dark greyish brown	Silty sand	-	-
Group of features of Unknown date							
089	Circular pit	0.98 x 0.9	0.38	Dark brown	Sandy-silt with rare charcoal flecking	Animal bone, teeth, charred material	-
091	Ovoid posthole	0.58 x 0.54	0.08	Dark brown	Silty-sand with rare charcoal flecking	Charred material	-
093	Circular posthole	0.53 x 0.44	0.09	Dark brown	Sandy silt	-	-
095	Circular posthole	0.38 x 0.34	0.11	Dark brown	Sandy silt	-	-
003	Ovoid shallow pit	0.44 x 0.36	0.13	Very dark brown	Silty sand	-	-
023 025	Ovoid pit Large ovoid	0.9 x 0.84 4.8 x 3.6	0.24	Dark brown Dark brown	Silty sand Silty sand	-	-
029	Possible pit	0.51 x 0.32	0.08	Dark yellowish brown	Silty sand	-	-
045	Ovoid pit	0.89 x 0.66	0.41	Dark brown	Sandy-silt with rare charcoal flecking	Charred material	-
047	Probably a large circular pit	.055 x 0.54	0.13	Dark brown	Silty sand	-	-
049	Large and complex deep ovoid pit with multiple depositions	1.57 x 1.1	0.7	Dark brown	Sandy silt	Burnt bone, daub coarse stone, fired & unfired clay	-
1103	Clay layer in (049)					-	-
1104	Clay layer in (049) Clay layer in					-	-
1105	(049)					_	-

051	Medium	1.24 x 0.78	0.23	Dark brown	Sandy-silt	Ceramic,	-
	sized ovoid				with rare	charred	
	pit				charcoal	material	
					flecking		
053	Ovoid pit	0.98 x 0.68	0.26	Dark brown	Sandy-silt	Charred	-
	*				with rare	material	
					charcoal		
					flecking		
055	Large sub-	1.2 x 1.18	0.35	Dark brown	Sandy-silt	Ceramic,	-
	circular pit				with rare	lithics, glass	
					charcoal	bead, animal	
					flecking	teeth	
057	Linear pit (2	01.17 x 0.46	0.21	Dark	Loose silty	-	_
007	phases)	01117 11 0110	0.21	reddish	sand		
	princes			brown	ourra		
				510 1111	Charred		
				Black	wood		
				Ditton	degraded into		
					sand matrix		
059	Large	2.12 x 1.72	0.4	Dark	Sandy-silt	Charred	_
037	irregular pit	2.12 X 1.72	0.4	vellowish	with rare	material	
	irregular pit			brown	charcoal	materiai	
				DIOWII	flecking		
071	T	0.40 0.44	0.12	Deal		Cl	
061	Irregular pit	0.69 x 0.44	0.13	Dark	Sandy-silt with rare	Charred material	-
				yellowish		materiai	
				brown	charcoal		
075	C-1 1	10.007	0.21	X7 1 1	flecking	Class	
075	Sub-circular	1.0 x 0.96	0.21	Very dark	Sandy-silt	Charred	-
	pit			brown	with rare	material	
					charcoal		
					flecking		
099	Ovoid pit	0.32 x 0.31	0.08	Dark brown	Sandy silt	-	-
109	Sub-circular	1.2 x 0.92	0.07	Dark brown	Silty sand	-	-
	pit						
123	Circular pit	0.52 x 0.41	0.26	Very dark	Sandy-silt	Charred	-
				brown	with rare	material	
					charcoal		
					flecking		
157	Oval pit	0.27 x 0.13	0.2	Dark brown	Sandy silt	-	-
163	Pit	1.25 x 0.8	0.11	Dark brown	Silty sand	-	-
169	Ovoid pit	0.81 x 0.76	0.12	Dark brown	Silty sand	-	-
171	Pit					-	-
271	Sub-ovoid pit	0.96 x 0.62	0.16	Dark brown	Sandy-silt	Charred	-
					with rare	material	
					charcoal		
					flecking		
273	Irregular	0.48 x 0.38	0.1	Black	Loose		-
	ovoid pit				charred silty		
					sand		
277	Ovoid pit	0.7 x 0.52	0.09	Very dark	Silty sand		-
	1			brown			
279	Circular pit	0.4 x 0.4	0.05	Dark brown	Silty sand		-
283	Sub-ovoid pit	0.9 x 0.78	0.1	Very dark	Sandy-silt	Charred	_
	Sab orona pit		1 ***	brown	with rare	material	
					charcoal		
					flecking		
339	Sub-circular	0.75 x 0.62	0.13	Very dark	Clay-sand	Charred	_
557	pit	0.73 A 0.02	0.13	greyish	with rare	material	
	Pit			brown	charcoal	macma	
				DIOWII	flecking		
343	Sub-circular	0.54 x 0.41	0.05	Dark	Sandy-silt	Charred	_
575	pit	0.57 A 0.41	0.03	reddish	with rare	material	_
	Pit			brown	charcoal	macma	
				DIOWII	flecking		
347	Ovoid pit		+	+	necking		-
351	Possible pit		+	+			-
363	Sub-ovoid pit	1.36 x 0.88	0.1	Dark brown	Silty sand		_
405	Possible Pit	0.36 x 0.26	0.1		Sandy-silt	Charred	1
403	POSSIDIE PIT	0.30 X 0.20		Dark brown			-
				1	with rare	material	
				1	charcoal		
			0.45	<u> </u>	flecking	01 .	
10=	0 .	1 () (() (1)	0.15	Dark greyish	Sandy-silt	Charred	-
437	Sub-ovoid pit	0.6 x 0.41					
437	Sub-ovoid pit	0.6 x 0.41		brown	with rare	material	
437	Sub-ovoid pit	0.6 x 0.41			charcoal	material	
437	Sub-ovoid pit	0.66 x 0.64	0.25			material Burnt bone	

	rectangular pit			brown			
485	Sub-circular pit	0.46 x 0.32	0.1	Dark yellowish brown	Silty and	-	-
487	Sub-circular pit	0.55 x 0.5	0.18	Dark yellowish brown	Sandy-silt with rare charcoal flecking	Charred material	-
543	Sub-ovoid pit	1.18 x 0.84	0.15	Dark brown	Sandy silt	-	-
575	Circular pit	0.44 x 0.43	0.31	Brown	Sandy silt	-	-
577	Circular pit	0.24 x 0.2	0.12	Black	Silty sand	-	-
583	Irregular hearth / possible pit	0.5 x 0.34	0.07	Black	Sandy silt	-	-
599	Circular pit	0.57 x 0.58	0.32	Very dark grey	Silty-sand with rare charcoal flecking	Animal bone, Charred material	-
601	Sub-circular pit	0.58 x 0.55	0.07	Very dark brown	Silty sand		-
603	Irregular pit or natural	0.62 x 0.49	0.16	Very dark brown	Silty-sand with rare charcoal flecking	Charred material	-
625	Pit/posthole	0.4 x 0.19	0.15	Dark brown	Silty-sand with rare charcoal flecking	Charred material	-
705	Irregular ovoid pit	1.03 x 0.68	0.1	Dark brown	Silty-sand with rare charcoal flecking	Charred material	-
	Ovoid pit	0.46 x 0.32	0.1	Dark brown	Silty-sand with rare charcoal	Charred material	-
707	Sub-ovoid pit	1.0 x 0.66	0.09	Dark brown	flecking Silty-sand with rare charcoal	Charred material	-
717	Pit or tree bowl	2.0 x 1.42	0.08	Dark brown	flecking Sandy silt	-	-
	Large irregular pit	1.8 x 0.79	0.11	Dark brown	Silty-sand with rare charcoal	Charred material	-
721 723	Pit/Natural	1.22 x 0.27	0.17	Dark brown	flecking Silty sand	-	
	Sub-circular	0.44 x 0.26	0.1	Black	Silty sand	_	-
727	Sub-circular	1.03 x 0.52	0.08	Very dark	Silty sand		-
731	pit Large Sub- circular pit	2.56 x 1.1	0.38	grey Very dark brown	Silty-sand with rare charcoal flecking	Charred material	-
745	Large sub- circular pit	1.06 x 0.8	0.13	Black	Silty sand	-	-
751	Irregular pit	1.4 x 0.78	0.23	Very dark brown	Silty sand	-	-
753	Possible irregular pit	0.98 x 0.39	0.12	Very dark brown	Sandy silt	-	-
755	Sub-circular pit	0.87 x 0.67	0.16	Black	Silty sand	-	-
757	Sub-circular pit	0.57 x 0.52	0.2	Black	Silty sand	-	-
759	Sub-circular Ovoid	0.87 x 0.45 0.27 x 0.24	0.06	Black Dark brown	Silty sand Silty sand	-	-
761	irregular feature	0.62 0.42	0.12	D 11	Cile 1		
763	Possible ovoid pit	0.63 x 0.42	0.13	Dark brown	Silty sand	- Channel	-
785	Irregular ovoid pit	1.1 x 0.69	0.1	Very dark brown	Silty-sand with rare charcoal flecking	Charred material	-

	1	1	•				1
	Sub-circular	0.9×0.5	0.19	Black	Silty-sand	Charred	-
	pit				with rare	material	
					charcoal		
791					flecking		
793	Irregular pit	1.25 x 0.66	0.2	Black	Sandy silt	-	-
	Sub-circular	1.1 x 0.85	0.15	Dark brown	Silty-sand	Charred	_
	pit	111 11 0100	0.13	Bain brown	with rare	material	
	pit				charcoal	materiai	
861					flecking		
	C: 1 :	0.54 0.54	0.10	D 11			
869	Circular pit	0.56 x 0.56	0.18	Dark brown	Silty sand	-	-
	Probable oval	0.49 x 0.31	0.13	Dark grey	Silty sand	-	-
901	pit			brown			
	Sub-circular	0.25 x 0.22	0.16	Very dark	Silty sand	-	-
911	pit/posthole			grey			
	Sub-circular	0.88×0.57	0.09	Dark brown	Silty sand	-	-
913	pit						
	Sub-circular	0.49 x 0.44	0.05	Brown	Silty sand	-	-
915	pit				_		
	Possible	1.15 x 0.36	0.09	Dark brown	Silty-sand	Charred	-
	linear Pit				with rare	material	
	micur 1 it				charcoal	THE CTAIL	
925					flecking		
723	Circular pit	0.65 x 0.34	0.06	Very dark	Silty-sand	Charred	-
	Circulat pit	0.03 A 0.34	0.00	brown/grey	with rare	material	1
				brown/grey	charcoal	matemai	
027							
937	0 11 1	0.50 0.04	0.4.6	5 11	flecking		
939	Ovoid pit	0.53 x 0.31	0.16	Dark brown	Silty sand	-	-
	Ovoid pit	0.77 x 0.53	0.35	Dark brown	Silty-sand	Burnt bone,	-
					with rare	charred	
					charcoal	material	
943					flecking		
945	Ovoid pit	0.52 x 0.37	0.15	Dark brown	Silty sand	-	-
947	Sub-linear pit	1.35 x 0.52	0.12	Dark brown	Sandy silt	-	-
	Ovoid pit	0.56 x 0.31	0.11	Dark	Silty-sand	Charred	-
	- · · · · · · · · · · · · · · · · · · ·			brown/grey	with rare	material	
				220, 820)	charcoal		
955					flecking		
733	Sub-circular	0.99 x 0.53	0.15	Dark brown	Silty-sand	Charred	_
	pit with	0.77 X 0.33	0.13	Dark blown	with rare	material	_
	bioturbation				charcoal	materiai	
057							
957	disturbance	0.10 0.14	0.04	D 11	flecking	Cl l	
	Sub-circular	0.18 x0.14	0.04	Dark brown	Silty-sand	Charred	-
	pit				with rare	material	
					charcoal		
961					flecking		
	Sub-circular	0.3 x 0.25	0.17	Dark brown	Silty sand	-	-
1178	posthole						
	Sub-circular	0.42×0.23	0.09	Black	Silty sand	-	-
965	pit						
	Sub-circular	0.43 x 0.35	0.05	Dark grey	Silty sand	-	-
969	pit						
	Sub-circular	0.31 x 0.29	0.03	Very dark	Silty and	-	-
979	pit			grey	,		
995	Sub-ovoid pit	0.73 x 0.18	0.1	Dark brown	Sandy silt	-	-
1005	Linear Pit	1.36 x 0.4	0.07	Black	Sandy silt	_	-
1005	Sub-ovoid pit	0.94 x 0.82	0.07			-	-
				Dark brown	Silty sand		
007	Sub-circular	0.29 x 0.27	0.1	Dark	Sandy silt	-	-
	posthole			reddish			
				brown			
027	Sub-circular	0.4 x 0.33	0.14	Dark	Sandy silt	-	-
	posthole			yellowish			
		<u> </u>		brown	<u> </u>		<u> </u>
077	Sub-circular	0.51 x 0.49	0.13	Dark brown	Silty sand	-	-
	posthole						
087	Ovoid	0.44 x 0.4	0.09	Dark brown	Silty sand	-	-
	posthole with				,		
	postriole with						
101	Ovoid	0.52 x 0.39	0.14	Dark	Sandy silt	_	-
101	posthole	U.J4 A U.J3	0.17	reddish	Sandy Silt		1
	posmoie						
		0.28 x 0.28	0.05	brown	C J - '1.		
1.40	D .1 1	L 0 28 x 0 28	0.05	Brown	Sandy silt	-	-
149	Posthole		0.00				
149 159	Circular	0.27 x 0.26	0.29	Dark brown	Silty-sand	Charred	-
			0.29	Dark brown	with rare	Charred material	-
	Circular		0.29	Dark brown			-

161	Circular posthole	0.33 x 0.32	0.18	Dark brown	Sandy silt	-	-
175	Ovoid pit or posthole	0.3 x 0.28	0.09	Dark brown	Sandy silt	-	-
177	'kidney'	0.52 x 0.27	0.09	Very dark brown	Sandy silt	-	-
179	Sub-circular posthole	0.47 x 0.42	0.1	Dark brown	Silty sand	-	-
189	Sub-circular posthole	0.31 x 0.26	0.11	Very dark brown	Silty sand	-	-
191	Circular posthole	0.31 x 0.26	0.11	Dark brown	Silty sand	-	-
193	Circular posthole	0.39 x 0.34	0.2	Dark brown	Silty sand	-	-
303	Posthole	0.23 x 0.23	0.08	Dark brown	Silty sand	-	_
327	Circular	0.2 x 0.18	0.12	Dark brown	Silty sand	-	-
220	Posthole	0.00	0.40	5 1	0.7		
329	Sub-circular posthole	0.32 x 0.29	0.18	Dark reddish brown	Silty sand	-	-
333	Sub-circular	0.38 x 0.37	0.28	Dark	Silty sand	-	-
<u> </u>	posthole			reddish brown	Ž		
349	Sub-circular	0.35 x 0.33	0.09	Dark brown	Silty-sand	Charred	-
	posthole	1			with rare	material	
					charcoal flecking		
359	Circular	0.42 x 0.32	0.21	Brown	Silty-sand	Charred	-
	posthole				with rare charcoal flecking	material	
367	Sub-circular	0.25 x 0.24	0.12	Dark	Silty sand		-
	posthole			reddish brown	·		
389	Sub-circular posthole	0.48 x 0.42	0.26	Dark brown	Sandy silt	-	-
391	Sub-circular posthole	0.46 x 0.36	0.3	Dark brown	Sandy silt	-	-
393	Circular posthole	0.4 x 0.36	0.37	Dark brown	Sandy silt	-	-
407	Possible	0.36 x 0.26	0.08	Black	Silty-sand	Charred	-
	circular posthole				with rare charcoal	material	
409	Circular	0.44 x 0.38	0.08	Dark brown	flecking Silty-sand	Charred	-
402	posthole	0.44 & 0.50	0.00	Dark blown	with rare	material	
					charcoal flecking		
491	Sub-circular	0.38 x 0.34	0.1	Black	Silty-sand	Charred	-
	posthole				with rare	material	
					charcoal		
493	Irregular	0.53 x 0.5	0.14	Black	flecking Silty-sand	Charred	_
493	posthole	0.55 x 0.5	0.14	Diack	with rare	material	-
	disturbed				charcoal		
	through				flecking		
495	bioturbation Sub-circular	0.31 x 0.3	0.23	Dark brown	Silty sand	-	-
497	posthole Sub-circular	0.42 x 0.41	0.16	Dark brown	Silty sand	-	-
	posthole				,		
499	Sub-circular	0.45 x 0.44	0.07	Dark brown	Silty-sand	Charred	-
	posthole	1			with rare charcoal	material	
		1			flecking		
511	Sub-circular posthole	0.6 x 0.35	0.08	Dark reddish	Silty sand	-	-
	positioie			brown	0.1		
	•						
607	Ovoid posthole	0.4 x 0.29	0.14	Very dark brown	Silty-sand with rare charcoal	Charred material	-
	Ovoid posthole			brown	with rare charcoal flecking	material	
607 617 619	Ovoid	0.4 x 0.29 0.22 x 0.26 0.29 x 0.27	0.14		with rare charcoal		-

621	Circular posthole	0.39 x 0.38	0.06	Dark brown	Silty sand	-	-
623	Sub-ovoid posthole	0.41 x 0.2	0.03	Dark brown	Silty sand	-	-
627	Ovoid posthole	0.22 x 0.11	0.07	Dark brown	Silty-sand with rare charcoal flecking	Charred material	-
737	Sub-circular posthole	0.34 x 0.23	0.23	Very dark brown	Silty-sand with rare charcoal flecking	Charred material	-
739	Circular posthole	0.44 x 0.43	0.08	Very dark brown	Sandy silt		-
747	Circular posthole	0.42 x 0.36	0.09	Dark brown	Silty sand	-	-
851	Circular posthole	0.23 x 0.22	0.03	Very dark greyish brown	Sandy silt	-	-
871	Sub-circular posthole	0.19 x 0.18	0.06	Dark brown	Silty sand	-	-
923	Circular posthole	0.31 x 0.27	0.08	Dark brown	Silty sand	-	-
927	Circular posthole	0.24 x 0.24	0.38	Dark brown	Silty-sand with rare charcoal flecking	Charred material	-
931	Circular stakehole	0.15 x 0.15	0.09	Dark brown	Silty sand	-	-
941	Circular posthole	0.32 x 0.22	0.04	Dark brown	Silty-sand with rare charcoal flecking	Charred material	-
963	Sub-circular posthole	0.16 x 0.11	0.03	Dark brown	Silty sand	-	-
981	ovoid posthole	0.52 x 0.3	0.29	Dark brown	Sandy silt	-	-
983	Circular posthole	0.41 x 0.39	0.08	Dark brown	Sandy silt	-	-
999	Circular posthole	0.33 x 0.24	0.09	Very dark brown	Silty sand	-	-
1017	Sub-circular posthole	0.43	0.25	Dark bluish grey	Silty sand with post packing stones	-	-
1056	Posthole	0.5 x 0.41	0.18	Dark brown	Silty sand with probable post packing stones	-	-
1101	Circular posthole	0.34 x 0.32	0.18	Dark yellowish brown	Silty sand	-	-
1157	Ovoid posthole	0.28 x 0.24	0.12	Dark reddish brown	Sandy silt	-	-
1201	Sub-circular posthole	0.37 x 0.37	0.23	Dark brown	Sandy silt	-	-
1219	Circular posthole	0.4 x 0.3	0.23	Dark brown	Silty sand	-	-
1221	Circular posthole	0.18 x 0.16	0.07	Dark brown	Silty sand	-	-
1211	Ovoid posthole/pit	0.38 x 0.32	0.11	Dark brown	Silty sand	-	-
1213	Sub-circular pit	0.54 x 0.39	0.06	Dark brown	Silty sand	-	-
305	Circular stakehole	0.17 x 0.17	0.10	Very dark brown	Silty-sand with rare charcoal flecking	Charred material	-
331	Ovoid double posthole	0.68 x 0.48	0.44	Dark reddish brown	Silty-sand with rare charcoal flecking	Charred material	-
365	Possible sub- ovoid double posthole with	0.42 x 0.4	0.09	Brown	Silty sand	-	-

	T	1	1	1	Ţ	1	
	disturbance from bioturbation						
387	Ovoid double posthole	0.56 x 0.34	0.19	Dark brown	Sandy silt	-	-
1140	Ovoid double posthole	0.61 x 0.37	0.19	Very dark brown	Silty sand	-	-
307	Elongated ovoid double stakehole	0.24 x 0.12	0.09	Very dark brown	Silty-sand with rare charcoal flecking	Charred material	-
043	Small oval hearth	0.52 x 0.43	0.03	Black	Silty-sand with rare charcoal flecking	Coarse stone	-
115	Hearth	0.46 x 0.44	0.16	Black	Sandy	Charcoal, charred material	-
173	Ovoid hearth	0.45 x 0.34	0.07	Bluish black	Charred wood degraded into silty sand matrix	Charred material	-
263	Sub-ovoid hearth	1.06 x 0.64	0.2	Black	Sandy silt	Daub	-
265	Secondary fill of hearth	0.72 x 0.72	0.11	Brown	Silty sand	Ceramics, coarse stone.	-
1161	Primary fill of (265)	1.14 x 0.98	0.1	Black	Sandy-silt with rare charcoal flecking	Charred material	-
269	Sub-circular hearth	0.96 x 0.62	0.18	Black	Charred wood degraded into sand matrix	Charred material	-
275	Sub-circular hearth	1.45 x 1.1	0.18	Black	Charred silty sand with occasional small stones	Worked quartz	-
309	Sub-circular hearth	0.19 x 0.18	0.14	Black	Charred sandy silt	Charred material	-
337	Sub-circular hearth	0.33 x 0.29	0.09	Black	Silty-sand with rare charcoal flecking	Charred material	-
385	Hearth	0.62 x 0.38	0.07	Black	Silty-sand with rare charcoal flecking	Charred material	-
413	Sub-ovoid hearth	0.55 x 0.4	0.1	Very dark brown	Silty-sand with rare charcoal flecking	Charred material	-
415	Sub-ovoid hearth	0.95 x 0.85	0.065	Black	Charred silty sand	-	-
631	Ovoid hearth	0.84 x 0.38	0.11	Very dark brown	Silty sand	-	-
685	Sub-circular hearth	0.4 x 0.36	0.04	Dark brown	Sandy silt	-	-
695	Circular hearth	0.99 x 0.95	0.25	Black	Silty-sand with rare charcoal flecking	Charred material	-
959	Sub-circular hearth with bioturbation disturbance	0.91 x 0.25	0.11	Dark greyish brown	Silty-sand with rare charcoal flecking	Charred material	-
037	Linear	1.7 x 2.0 (in trench)	0.1	Dark brown	Silty sand	-	-
065	Disturbed linear	2.82 x 0.52	0.14	Dark brown	Silty-sand with rare charcoal flecking	Charred material	-
185	Linear	7.42 (in	0.15	Brown	Silty sand	-	-

		trench) x 0.53					
379	Linear ditch	21.0 (in trench) x 0.68	0.16	Dark brown grey	Sandy silt	-	-
489	Irregular linear	1.08 x 0.9	0.2	Dark brown	Silty-sand with rare charcoal flecking	Charred material	-

11. Discussion

- 11.1. The archaeological remains from Lanton Quarry have produced a wealth of features belonging to the prehistoric and Early Medieval periods. The presence of Neolithic, Bronze Age, Early Medieval and possible Mesolithic and Iron Age features at the site, along with the extensive cultural assemblages and associated environmental information, is of huge value in understanding human habitation and activity within the Milfield basin, and throughout the wider region of northern England and southern Scotland. It is notable that the location of much of the archaeology was close to the terrace edge, a similar pattern to that found at Cheviot Quarry, and shows that such locales have formed important *foci* for human activity in the past.
- 11.2. The domestic Neolithic buildings and structures, along with associated hearths and pits containing pottery, lithics and coarse stone tools, as well as environmental samples, will add considerable information to the debate on settlement, land-use and ceremonial activity during the Neolithic and Early Bronze Age. Additionally the building styles are in keeping with known examples from elsewhere in the Milfield basin and the wider region, and an increasingly comprehensive picture of Neolithic domestic architecture is being established. Relating the results of this investigation to those from the nearby Cheviot Quarry excavations (Johnson and Waddington in press) and the results from the Milfield fieldwalking and palaeoenvironmental analyses (Waddington and Passmore in prep.), could provide a landscape-scale picture of land-use and settlement organisation in an area which also contain the region's main Neolithic ritual complex.
- 11.3. The domestic late Bronze Age buildings provide further evidence for settlement on the valley floor during this period, something which has long been argued for, but only recently discovered.
- 11.4. The area of Early Medieval industrial activity will provide important information to build into the somewhat fragmentary understanding of this period within Northumberland. The site is clearly delineated and shows a planned layout, overlooking the fording point of the River Glen. It also sits between the royal sites of Maelmin and Yeavering and obviously featured as an important place in the landscape. The post-built buildings are similar in construction style to those found at Thirlings (O'Brien and Miket 1991)and Cheviot Quarry (Johnson and Waddington in press), but there are differences between them that must relate to different functions. Interpreting the Sunken-Featured and Post-Built Buildings, along with the associated features, will dramatically increase the present level of knowledge and understanding of the period and begin to fill out the broader picture of Early Medieval occupation in the Milfield basin and beyond. Future work at the quarry may also reveal further evidence of Early Medieval occupation and activity.

Table 9. Comparison of building types

Building No.	Date	Shape	Floor area within postholes (sq. m)
PBB3	Possible Mesolithic	Circular	9.24
PBB7	Neolithic	Sub-Triangular	3.13
PBB8	Neolithic	Triangular	8.63
PBB10	Neolithic	Trapezoidal	3.52
PBB11	Neolithic	Sub-Circular	1.12
PBB12	Neolithic	Sub-triangular	2.73
PBB15	Neolithic	Linear Alignment	N\A
PBB16	Neolithic	Linear Alignment	N\A
PBB17	Neolithic	Linear Alignment	N\A
PBB9	Bronze Age	Rectangular	4.36
PBB13	Bronze Age	Rectangular	5.64
PBB14	Bronze Age	Circular	34.47
PBB6	Iron Age	Circular	52.05
PBB1	Early Medieval	Rectangular	16.47
PBB2	Early Medieval	Rectangular	27.35
PBB4	Early Medieval	Rectangular	15.04
PBB5	Early Medieval	Sub-Rectangular	14.06
SFB1	Early Medieval	Rectangular	12.67
SFB2	Early Medieval	Rectangular	14.73
SFB3	Early Medieval	Rectangular	7.76
SFB4	Early Medieval	Rectangular	19.57
SFB5	Early Medieval	Rectangular	16.59
SFB6	Early Medieval	Rectangular	9.39
SFB7	Early Medieval	Rectangular	12.42

- 11.5. The site has produced a wealth of small finds, including 607 prehistoric ceramic sherds, 67 Early Medieval ceramic sherds, 28 lithics, 24 coarse stone objects, numerous loom weight fragments, daub, 15 metal objects and three glass beads. These finds can provide significant information, particularly in relation to Neolithic domestic occupation and Early Medieval industrial occupation of the gravel terraces of the Milfield basin. In addition increased knowledge of Mesolithic, Bronze Age and Iron Age activity can also be gained, through the study of artefacts, residues and a comprehensive dating programme. The SFB's recorded on this site have doubled the amount excavated in the old kingdom of Northumberland.
- 11.6. The large quantities of burnt deposits, including 256 single entity charred material and samples and 287 flotation samples recovered from a large number of contexts, will allow for examination of the botanical macrofossils which will shed light on diet, subsistence practices, land-use and landscape setting. This is particularly important for the Early Medieval material as it is the first such assemblage recovered from the county. With single entity charred wood samples collected from all buildings and most pits and hearths, the potential exists to date those features of most importance and to answer questions relating to date, duration of occupation and phasing of the site.

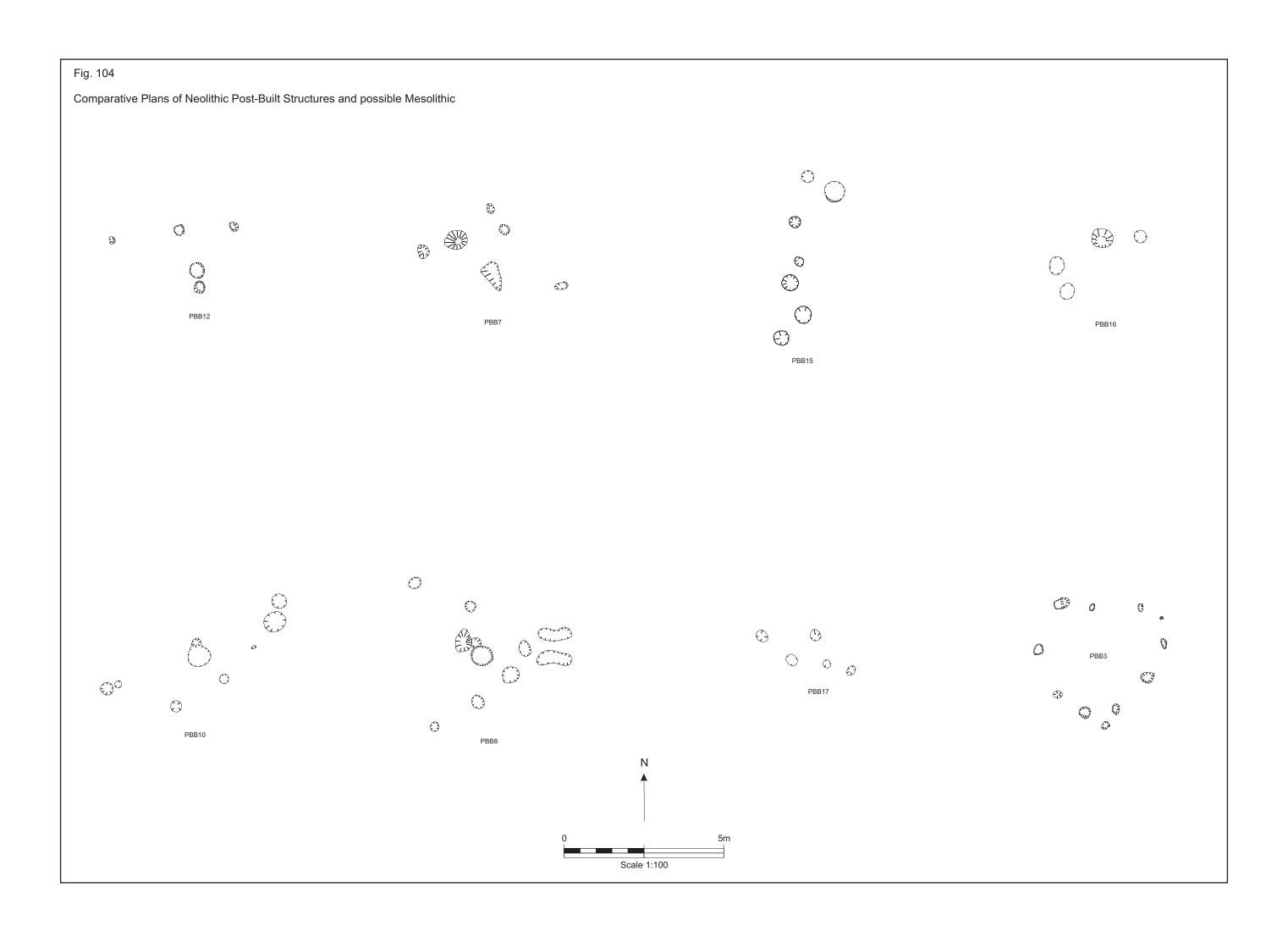



Fig. 105 Comparative Plans of Sunken-Featured Buildings 2,0 SFB7



12. Publicity, Confidentiality and Copyright

- 12.1. Any publicity will be handled by the client.
- 12.2. Archaeological Research Services will retain the copyright of all documentary and photographic material under the Copyright, Designs and Patent Act, 1988.

13. Statement of Indemnity

13.1. All statements and opinions contained within this report arising from the works undertaken are offered in good faith and compiled according to professional standards. No responsibility can be accepted by the author/s of the report for any errors of fact or opinion resulting from data supplied by any third party, or for loss or other consequence arising from decisions or actions made upon the basis of facts or opinions expressed in any such report(s), howsoever such facts and opinions may have been derived.

14. Acknowledgements

14.1. ARS Ltd would like to thank Mike Young and Dave Phillips of Tarmac Northern Ltd for their keen interest and support during all phases of the work at the site. We are also grateful to Northumberland County Council Conservation Team for their support throughout. the various volunteers who helped on the for their assistance with the site. The work was kindly funded by Tarmac Northern Ltd.

15. References.

Gates, T. and O'Brien, C. 1988. Cropmarks at Milfield and New Bewick and the Recognition of Grubenhauser in Northumberland. *Archaeologia Aeliana* 16(5th series): 1-9.

Harding, A. 1981. Excavations in the prehistoric ritual complex near Milfield, Northumberland. *Proceedings of the Prehistoric Society* 46: 87-135.

Keeney, G. S. 1935. Anglo-Saxon burials at Galewood, within Ewart, near Milfield. *Proceedings of the Society of Antiquaries of Newcastle upon Tyne* 4th Series 7: 15-17.

Miket, R. 1981. Pit Alignments in the Milfield Basin, and the Excavation of Ewart 1. *Proceedings of the Prehistoric Society* 47: 137-146.

Miket, R. 1987. *The Milfield Basin, Northumberland 4000 BC - AD 800*, Mlitt Thesis (unpub.) University of Newcastle Upon Tyne.

O'Brien, C. and R. Miket 1991. The Early Medieval Settlement of Thirlings, Northumberland. *Durham Archaeological Journal* 7: 57-91.

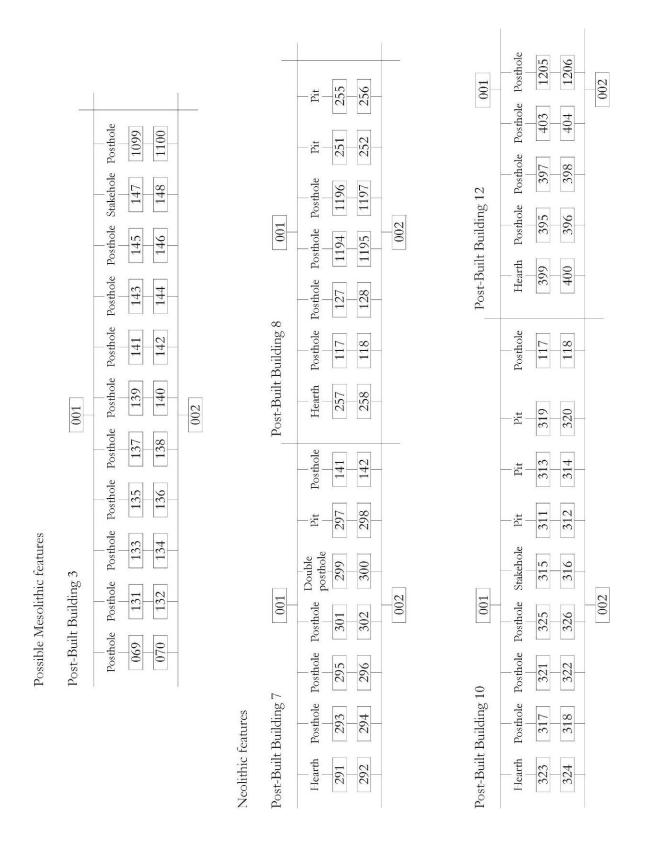
Passmore, D. G., C. Waddington, and Houghton, S.J. 2002. Geoarchaeology of the Milfield Basin, northern England; towards an integrated archaeological prospection, research and management framework. *Archaeological Prospection* 9: 71-91.


Waddington, C. 1999. A Landscape Archaeological Study of the Mesolithic-Neolithic in the Milfield Basin, Northumberland. Oxford, British Archaeological Reports, British Series 291.


Waddington, C. 2000. Neolithic pottery from Woodbridge Farm, The Old Airfield, Milfield. *Archaeologia Aeliana* 5th series 28: 1-9.


Waddington, C. and Passmore, D. G., in prep. Landscape Archaeology in Northern Britain: A biography of the Milfield Basin and the surrounding area. Oxford, Oxbow

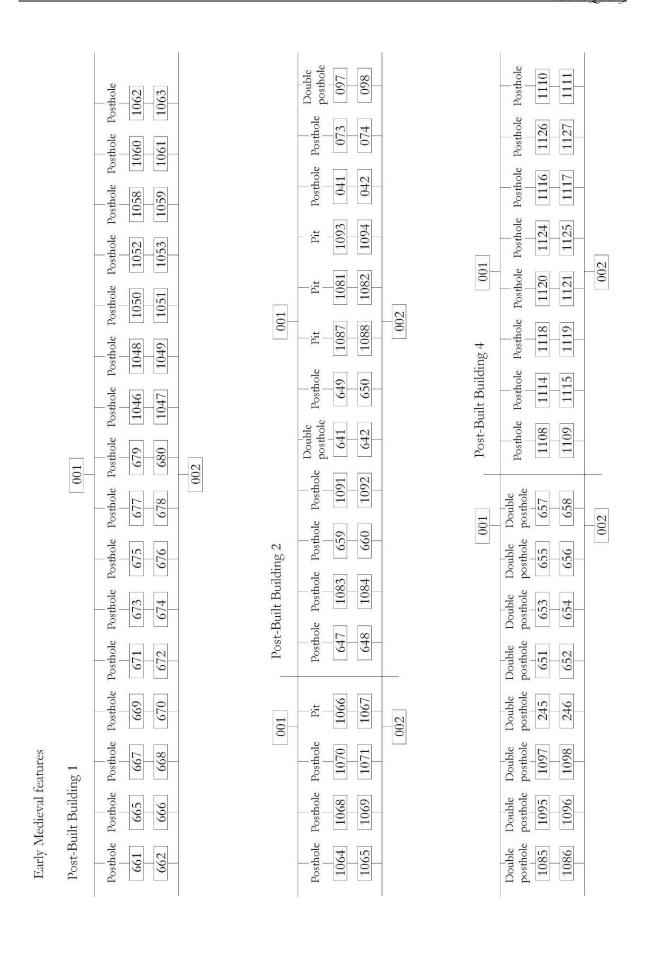
Appendix I. Harris Matrices

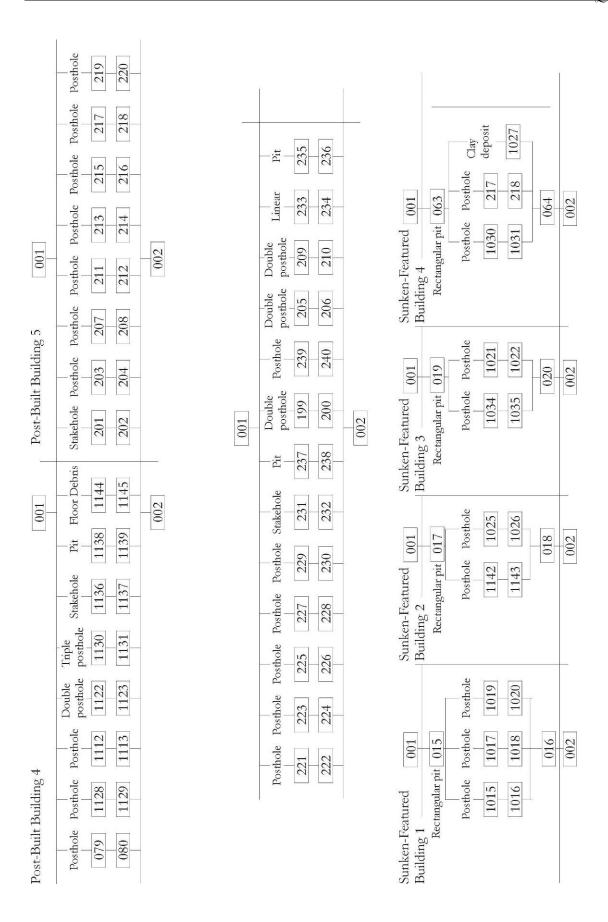


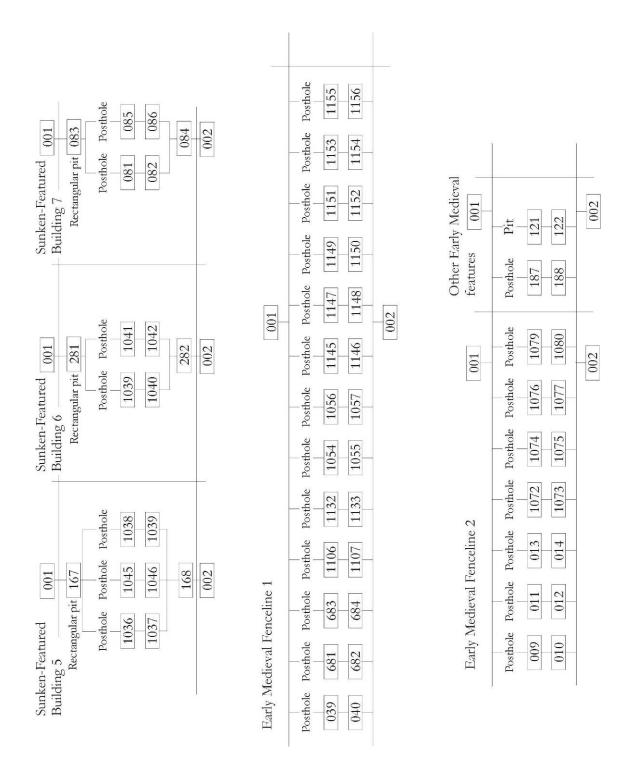














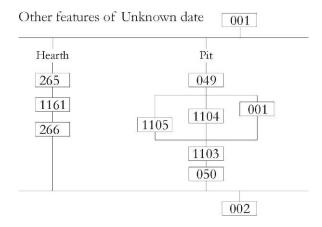












Appendix II

Lanton Environmental Samples Assessment

Ben Johnson ARS Ltd

The section headings in the following assessment report refer to those in the 'Management of Archaeological Projects' (HBMC 1991), Appendix 4.

1. FACTUAL DATA

1.1 Quantity

A total of 241 environmental samples were recovered from the Lanton excavations and were identified as being of prehistoric and Early Medieval date. A total of 54 of these samples are deemed suitable for further analysis, primarily because they contained cereals, or evidence of the harvesting of wild resources. These 54 samples cover all the archaeological periods potentially identified at the site.

1.2 **Provenance**

Table 1 below lists the contexts from which the material was recovered. These comprised isolated postholes, pits and hearths, as well as post-built buildings and structures, and sunkenfeatured buildings.

1.3 **Dating**

Provisional dating has been supplied by material culture found with each sample (primarily lithics and ceramics of various periods) and is included in Table 1.

1.4 Range and variety

The matrix of most samples was almost entirely charcoal, with a degree of modern root and seed material. The amount of these modern intrusions varied from sample to sample and is presented in Table 1. The charcoal was variously a mixture of taxa, or dominanted by oak. The oak varied in size but was typically in very flaky pieces. The mixed taxa were chunks of heartwood with some sections of small roundwood and occasional twigs. Very few weed seeds were noted. Cereals were present in samples from all periods of possible activity at the site, barring the potential Iron Age roundhouse deposits. They were predominantly *Hordeum vulgare* (Barley), although some *Triticum* sp. (Wheat) were noted. The apparent absence of any chaff fragments, other than a rachis segment of barley, makes the provenancing of the wheat seeds problematic. Charred hazelnut shells were also noted, primarily from those contexts thought to be Neolithic in date, and one possible *Prunus* sp., showing evidence of the harvesting of wild resources.

Table 1 Environmental samples from Lanton Quarry

Context no.	Sample no	Description	Total bulk volume (L)	Flot. sample (ml)	Matrix and notes	Cereal	Chaff	Weed	Other	Action required
Mesolithic										
69	54	Posthole	10	50	Abraded charcoal (5), mixed taxa, modern root and seed (2)	Hordeum 1	0	0	0	Analysis
131	64	Posthole	5	10	Abraded charcoal (5), silt and sand (3), modern root (1)	0	0	0	Hazelnut 1	Analysis
133	55	Posthole	10	50	Silt and sand (5), few charcoal fragments	0	0	0	0	NFA
135	53	Posthole	10	50	Silt and sand (5), few charcoal fragments	0	0	0	0	NFA
137	59	Posthole	10	25	Silt and sand (5), abraded charcoal (4)	0	0	0	0	NFA
139	62	Posthole	10	25	Silt and sand (5), abraded charcoal (3), modern root and seed (2)		0	0	0	NFA
147	57	Posthole	4	5	Tiny fragment of abraded charcoal (5), modern root and seed (3)	0	0	0	0	NFA
1099	61	Circular posthole	10	25	Abraded charcoal (5), mixed taxa, modern root and seed (2)	0	0	0	0	NFA
Neolithic										
PBB7										
291	119	Ovoid hearth	20	500	Very small abraded charcoal (5), modern root (1)	0	0	0	0	NFA
293	124	Irregular sub- circular posthole	10	25	Good charcoal (5), mixed taxa, mosern root and seed (1)	0	0	0	0	NFA
295	125	Circular posthole	10	50	Good charcoal (5), mixed taxa, modern root and seed (2)	0	0	0	0	NFA
297	129	Sub-ovoid pit	10	50	Good charcoal (5), mixed taxa, modern root and seed (2)	0	0	0	0	NFA
299	131	Sub-ovoid double posthole	2	10	Tiny charcoal (5), modern root and seed (2)	0	0	0	0	NFA

Context no.	Sample no	Description	Total bulk volume (L)	Flot. sample (ml)	Matrix and notes	Cereal	Chaff	Weed	Other	Action required
301	132	Circular posthole	0.5	10	Tiny charcoal (5), mixed taxa, modern root and seed (3)	0	0	0	0	NFA
PBB8				1						
117	170	Posthole	10	10	Moder root	0	0	0	0	NFA
117	170	Postnoie	10	10	and seed (5), tiny charcoal fragments (1)					NFA
127	139	Posthole	10	25	Good charcoal (5), mixed taxa, modern root and seed (1)	0	0	0	0	NFA
251	112	Sub- circular pit	12	25	Good charcoal (5), mixed taxa, modern root and seed (2)	0	0	0	0	NFA
253	120	Oval pit	30	50	Good charcoal (5), mixed taxa, modern root and seed (2)	0	0	0	0	NFA
255	122	Circular pit	20	100	Abraded charcoal (5), mixed taxa, modern root and seed (2)	0	0	1	0	NFA
257	123	Circular hearth	20	25	Modern root and seed (5), good charcoal (3), mixed taxa	0	0	0	0	NFA
259	171	Sub ovoid pit	10	50	Good charcoal (5), mixed taxa, modern root and seed (3)	0	0	0	0	NFA
1182	126	Ovoid pit	40	100	Good charcoal (5), mixed taxa	0	0	0	Hazelnut (3)	Analysis 2
1184	151	Circular pit	1	10	Modern root and seed (5), good charcoal (3), mixed taxa	0	0	0	0	NFA
1194	164	Circular posthole	5	25	Good charcoal (5), mixed taxa, modern root and seed (2)	Hordeum 1	0	-1	0	Analysis
				<u> </u>						
1196	191	Circular posthole	10	25	Good charcoal (5), mixed taxa, modern root and seed (1)	0	0	0	0	NFA
PBB10										

Context no.	Sample no	Description	Total bulk volume (L)	Flot. sample (ml)	Matrix and notes	Cereal	Chaff	Weed	Other	Action required
311	194	Circular pit	20	350	VGC charcoal (5), predom, Quercus with other taxa	0	0	0	Hazelnut (1)	Analysis 2
313	184	Circular pit	10	50	Good charcoal (5), mixed taxa, modern root and seed (1)	0	0	0	0	NFA
315	197	Ovoid stakehole	1	5	Few tiny charcoal fragments	0	0	0	0	NFA
317	158	Circular posthole	5	25	Good charcoal (5), mixed taxa, modern root and seed (1)	0	0	0	0	NFA
319	177	Sub-ovoid pit with internal posthole	20	100	Good charcoal (5), mixed taxa, modern root and seed (1)	Indet cereal 1	0	0	0	Analysis
321	159	Circular posthole	5	10	Small charcoal (5), modern root and seed (2)	0	0	0	0	NFA
323	180	Circular hearth	10	50	Heavily abraded small charcoal (5) of mixed taxa, modern weed (3)	0	0	0	0	NFA
325	198	Circular posthole	0.5	5	Few tiny charcoal fragments, modern root and seed (2)	0	0	0	0	NFA
PBB12										
395	193	Sub-circular posthole	10	25	Good charcoal (5), mixed taxa, modern root and seed (2)	0	0	0	0	NFA
397	196	Sub-circular posthole	10	50	Good charcoal (5), mixed taxa, modern root and seed (2)	0	0	0	0	NFA
399	192	Sub-circular hearth	10	150	Good charcoal (5), mixed taxa, modern root and seed (1)	0	0	0	Prunus?	Analysis
403	195	Sub-circular posthole	10	50	Good charcoal (5), mixed taxa, modern root and seed (4)	0	0	0	0	NFA
PBB15										

Context no.	Sample no	Description	Total bulk volume (L)	Flot. sample (ml)	Matrix and notes	Cereal	Chaff	Weed	Other	Action required
799	280	Circular hearth	5	25	Good charcoal (5), mixed taxa, modern root and seed (2)	0	0	0	0	NFA
PBB16										
	207	C: 1 :	-	-	Modern	0	0	0	0	NFA
779	287	Circular pit	5	5	root and seed (5), tiny charcoal fragments (4)	0	0	0	0	NFA
783	286	Large sub- circular pit	5	50	Abraded charcoal (5), mixed taxa, modern root and seed (3)	0	0	0	0	NFA
Feature 18										
589	240	Circular hearth	10	25	Good charcoal (5), mixed taxa, modern root and seed (2)	0	0	0	0	NFA
591	245	Circular pit	5	10	Good charcoal (5), mixed taxa, modern root and seed (2)	0	0	0	0	NFA
593	266	Circular pit	10	25	Good charcoal (5), mixed taxa, modern root and seed (2)	0	0	0	0	NFA
595	261	Ovoid pit	10	50	Good charcoal (5), mixed taxa, modern root and seed (1)	0	0	0	Hazelnut (2)	Analysis
597	260	Ovoid pit	10	50	Good charcoal (5), mixed taxa, modern root and seed (1)	0	0	0	0	NFA
Other Neolithic features										
335	115	Sub-circular hearth	100	400	Abraded Charcoal (5) of mixed taxa and size, modern root and seeds (1)	0	0	-1		NFA
907	267	Sub-circular hearth	5	50	Good charcoal (5), mixed taxa, modern root	0	0	0	0	NFA
533	257	Circular pit	10	25	(1) Good charcoal (5), mixed taxa, modern root and seed (2)	0	0	-1	0	NFA

Context no.	Sample no	Description	Total bulk volume (L)	Flot. sample (ml)	Matrix and notes	Cereal	Chaff	Weed	Other	Action required
535	256	Circular pit	10	50	Tiny charcoal (5), mixed taxa	0	0	0	0	NFA
615	248	Circular pit	10	25	Good charcoal (5) predom Quercus, modern root and seed (1)	0	0	0	0	NFA
853	274	Circular pit	5	25	Good charcoal (5), mixed taxa, modern root and seed (1)	0	0	-1	0	NFA
899	255	Circular pit	10	50	Good charcoal (5), mixed taxa, modern root and seed (1)	0	0	-1	0	NFA
921	264	Circular pit	5	25	Good charcoal (5), mixed taxa, modern root and seed (1)	0	0	0	0	NFA
1009	236	Circular pit	10	25	Good charcoal (5), mixed taxa, modern root and seed (1)	0	0	0	0	NFA
1013	252	Circular pit	10	25	Good charcoal (5), mixed taxa, modern root and seed (2)	0	0	0	0	NFA
181	52	Sub-circular pit	30	150	Good charcoal (5), mixed taxa, modern root and seed (2)	0	0	0	Hazelnut (2)	Analysis
561	254	Sub-circular pit	10	100	Good charcoal (5), mixed taxa					
571	250	Sub-circular pit	10	25	Good small charcoal (5), modern root and seed (1)	0	0	0	0	NFA
973	246	Large Sub- circular pit	10	100	Good charcoal (5), mixed taxa, modern root and seed (2)	0	0	0	0	NFA
975	262	Sub-circular pit	10	300	Good charcoal (5) predom Quercus	0	0	0	0	NFA
977	268	Sub-circular pit	5	50	Good Charcoal (5) mixed taxa, modern root and seed (1)	0	0	0	Hazelnut 1	Analysis
949	282	Ovoid pit	10	100	Good charcoal (5) of mixed taxa	0	0	0	0	NFA
267	113	Ovoid pit	30	100	Good Charcoal (5) mixed taxa, modern root and seed (2)	0	0	0	0	NFA

Context no.	Sample no	Description	Total bulk volume (L)	Flot. sample (ml)	Matrix and notes	Cereal	Chaff	Weed	Other	Action required
285	175	Ovoid pit	20	10	Abraded charcoal (5), mixed taxa, modern root and seed (4)	0	0	0	0	NFA
287	135	Sub-ovoid pit	10	10	Abraded charcoal (5) mixed taxa, modern root (2)	0	0	0	0	NFA
361	186	Sub-ovoid pit	10	25	Abraded charcoal (5) mixed taxa, modern root (2)	0	0	0	0	NFA
1189	108	Sub-ovoid pit	140	600	Abraded charcoal (5) mixed taxa, modern root (3)	1 indet.	0	0	0	Analysis
749	281	Irregular pit	5	50	Good charcoal (5), mixed taxa, modern root and seed (1)	0	0	0	0	NFA
Bronze-Age										
451	219	Sub-circular posthole	5	10	Tiny charcoal (5), modern root and seed (3)	0	0	0	0	NFA
455	224	Sub-circular posthole	4	10	Modern root and seed (5), tiny charcoal fragments (3)	0	0	0	0	NFA
459	231	Sub-circular posthole	5	10	Small charcoal (5), modern root and seed (2)	Triticum 1	0	0	0	Analysis
1207	223	Sub-circular posthole	3	5	Tiny charcoal fragments (5), modern root and seed (3)	0	0	0	0	NFA
465	222	Sub-circular posthole	10	25	Good charcoal (5), mixed taxa, modern root and seed (1)	Hordeum 1		-1	0	Analysis
445	234	Sub-ovoid posthole	10	10	Modern root and seed (5), tiny charcoal fragments	0	0	0	0	NFA
513	220	Sub-ovoid posthole	10	10	Modern root and seed (5), small charcoal fragments	Hordeum 1	0	0	0	Analysis
471	221	Posthole with disturbed fill caused by extraction or bioturbation	5	5	Modern root and seed (5), small charcoal fragments	0	0	0	0	NFA

Context no.	Sample no	Description	Total bulk volume (L)	Flot. sample (ml)	Matrix and notes	Cereal	Chaff	Weed	Other	Action required
467	216	Sub-circular western posthole of a double posthole	5	10	Small charcoal (5), mixed taxa, modern root and seed (2)	0	0	0	0	NFA
469	226	Sub-circular eastern posthole of a double posthole	10	10	Good Charcoal (5) predom. Quercus, modern weed (1)	0	0	0	0	NFA
461	217	Sub-ovoid double posthole	20	80	VGC Charcoal (5) predom. Quercus, modern weed (1)	0	0	0	0	NFA
477	235	Sub-circular pit	10	10	Good charcoal (5), mixed taxa, modern root and seed (3)	Hordeum 1	0	0	0	Analysis
479	218	Sub-circular pit	10	50	Good charcoal (5), mixed taxa, modern root and seed (2)	Indet cereal 1	0	0	-2	Analysis
515	227	Sub-circular pit	5	25	Good charcoal (5), mixed taxa, modern root and seed (3)	0	0	-1	0	NFA
475	233	Sub-ovoid pit	10	25	Good charcoal (5), mixed taxa, modern root and seed (2)	Triticum 1	0	0	0	Analysis
PBB9				1						
387	185	Ovoid double posthole	5	5	Modern root and seed (5), few tiny charcoal fragments	0	0	0	0	NFA
PBB13										
521	201	Circular posthole	10	10	Modern root and seed (5), tiny charcoal fragments (2)	0	0	0	0	NFA
523	204	Circular posthole	10	5	Modern root and seed (5), tiny charcoal fragments (1)	0	0	0	0	NFA
525	206	Circular posthole	10	5	Modern root and seed (5), tiny charcoal fragments (3)	0	0	0	0	NFA
527	202	Circular posthole	10	10	Modern root and seed (5), tiny charcoal fragments (1)	0	0	0	0	NFA

Context no.	Sample no	Description	Total bulk volume (L)	Flot. sample (ml)	Matrix and notes	Cereal	Chaff	Weed	Other	Action required
529	203	Circular posthole	10	5	Modern root and seed (5), tiny charcoal fragments (1)	0	0	0	0	NFA
531	205	Circular posthole	10	10	Modern root and seed (5), tiny charcoal fragments (3)	0	0	0	0	NFA
Iron-Age										
Post-Built Building 6										
111	174	Irregular pit	10	25	Modern root and seed (5), small abraded charcoal (2)	0	0	0	Hazelnut 1	Analysis
113	109	Curved ditch	50	100	Modern root and seed (5), abraded charcoal (3), mixed taxa	0	0	0	0	NFA
107	136	Large irregular shaped pit	10	50	Abraded charcoal (5), mixed taxa. modern root and seed (2)	0	0	0	0	NFA
1162	99	Circular posthole	2	5	Modern root and seed (5), few tiny fragments of charcoal	0	0	0	0	NFA
1164	100	Circular posthole	4	5	Modern root and seed (5)	0	0	0	0	NFA
1168	102	Circular posthole	0.5	5	Modern root and seed (5)	0	0	0	0	NFA
1170	103	Circular posthole	3	10	Tiny fragments of abraded charcoal (5), modern root and seed (3)	0	0	0	0	NFA
1172	104	Sub-circular posthole	2	10	Modern root and seed (5), few tiny fragments of abraded charcoal	0	0	0	0	NFA
1174	105	Circular posthole	1	5	Silt and sand (5), few tiny charcoal fragments	0	0	0	0	NFA
1176	106	Circular posthole	5	5	Modern root and seed (5), few tiny fragments of abraded charcoal	0	0	0	0	NFA

Context no.	Sample no	Description	Total bulk volume (L)	Flot. sample (ml)	Matrix and notes	Cereal	Chaff	Weed	Other	Action required
1178	107	Sub-circular posthole	10	10	Abraded charcoal (5), mixed taxa, modern root and seed (4)	0	0	0	0	NFA
1180	137	Ovoid double posthole	10	5	Tiny charcoal fragments (5), modern root and seed (3)	0	0	0	0	NFA
Early Medieval										
Post-Built Building 2										
1095	9	Sub-ovoid double posthole	-	50	Fine silt and gravel(5), abraded charcoal (4), mixed taxa, modern root and seed (2)	Hordeum? 1	0	0	0	Analysis
Post-Built Building 4										
1128	71	Ovoid posthole	10	25	Abraded charcoal (5), mixed taxa, modern root and seed (3)	0	0	0	0	NFA
Post-Built Building 5										
201	92	Circular stakehole	0.5	5	Modern root and seeds (5), few tiny fragments of charcoal	0	0	0	0	NFA
203	93	Posthole with disturbed fill from bioturbation	10	10	Modern root and seed (5), few tiny fragments of charcoal	0	0	0	0	NFA
205	94	Ovoid double posthole	20	25	Good charcoal (5), mixed taxa, modern root and seed (2)	0	0	0	0	NFA
207	95	Circular posthole	1	5	Modern root and seed (5), few tiny fragments of charcoal	0	0	0	0	NFA
209	97	Sub ovoid double posthole	10	10	Abraded charcoal (5), modern root and seed (4)	0	0	0	0	NFA
211	98	Ovoid posthole	10	10	Abraded charcoal (5), modern root and seed (3)	0	0	0	0	NFA

Context no.	Sample no	Description	Total bulk volume (L)	Flot. sample (ml)	Matrix and notes	Cereal	Chaff	Weed	Other	Action required
213	160	Sub ovoid posthole	5	5	Modern root and seed (5), tiny charcoal fragments	0	0	0	0	NFA
215	161	Sub ovoid posthole	5	5	Modern root and seed (5), tiny charcoal fragments	0	0	0	0	NFA
217	162	Circular posthole	5	5	No charcoal	0	0	0	0	NFA
221	84	Circular posthole	10	5	Modern root and seed (5), tiny fragments of abraded charcoal	0	0	0	0	NFA
223	81	Circular posthole	15	5	Modern root and seed (5), tiny fragments of abraded charcoal	0	0	0	0	NFA
225	85	Sub-circular posthole	5	10	Modern root and seed (5), few tiny fragments of charcoal	0	0	0	0	NFA
227	86	Sub-circular posthole	10	5	Modern root and seed (5), few tiny abraded fragments of charcoal	0	0	0	0	NFA
229	87	Ovoid posthole	5	5	Modern seed (5), tiny fragmentsof charcoal	0	0	0	0	NFA
237	90	Circular posthole	5	5	Modern root and seed (5), few tiny charcoal fragments	0	0	0	0	NFA
239	83	Circular posthole	15	5	Modern root and seed (5), tiny fragments of abraded charcoal	0	0	0	0	NFA
233	89	Linear	10	25	Silt and sand (5), very abraded charcoal (3), modern root and seed (1)		0	0	0	NFA
Sunken Featured building 1										
015 SFB1	25	Sub-rectangular sunken floor building	10	50	Abraded charcoal (5), mixed taxa, modern root and seed (2)	Indet cereal 1	0	0	0	Analysis

Context no.	Sample no	Description	Total bulk volume (L)	Flot. sample (ml)	Matrix and notes	Cereal	Chaff	Weed	Other	Action required
	26	Sub-rectangular sunken floor building	10	50	Abraded charcoal (5), mixed taxa, modern root and seed (2		0	0	0	Analysis
1015	24	Sub-circular posthole	10	50	Good charcoal (5), mixed taxa, silt and sand (3), modern root and seed (2)	0	0	0	0	NFA
1019	22	Sub-rectangular posthole	10	10	Good charcoal (5), mixed taxa, silt and sand (3)	0	0	0	0	NFA
Sunken Featured building 2										
017 SFB2	34	Sub-rectangular sunken floor building	10	50	Abraded charcoal (5), mixed taxa, modern root and seed (3)	Hordeum 1	0	0	0	Analysis
		NE Quadrant								
	30	Sub-rectangular sunken floor building	10	150	Good charcoal (5), mixed taxa, modern root and seed (2)	Hordeum 1	0	0	0	Analysis
	33	Sub-rectangular sunken floor building SW Quadrant	10	200	Good charcoal (5), mixed taxa, modern root	Hordeum 1	0	0	0	Analysis
	32	Sub-rectangular sunken floor building	10	150	and seed (1) Abraded charcoal (5), mixed taxa, modern root and seed (2)	0	0	0	0	Analysis
1025	20	Circular posthole	10	100	Good charcoal (5), mixed taxa, modern root and seed (2)	0	0	0	0	NFA
Sunken Featured building 3										
019 SFB3	38	Sub-rectangular sunken floor building	10	25	Very dirty charcoal (5), mixed taxa?, modern root and seed (3)	0	0	0	0	Analysis
	41	Sub-rectangular sunken floor building	10	100	Abraded charcoal (5), mixed taxa, silt and fine sand (3), modern root and seed (2)	Hordeum 1	0	0	0	Analysis

Context no.	Sample no	Description	Total bulk volume (L)	Flot. sample (ml)	Matrix and notes	Cereal	Chaff	Weed	Other	Action required
	35	Sub-rectangular sunken floor building	10	250	Silt and sand (5), abraded charcoal (4), mixed taxa, modern root and seed (2)	0	0	0	-1	Analysis
	36	Sub-rectangular sunken floor building	10	250	Abraded charcoal (5), silt and sand (3) mixed taxa, modern root and seed (2)	Hordeum 1	0	0	-1	Analysis
1034	43	Posthole within SFB3	10	150	Good charcoal (5), mixed taxa, silt and sand (3), modern root and sed (1)	Hordeum 1	0	0	0	Analysis
1021	21	Circular posthole	10	50	Fine silt and gravel (5), abraded charcoal (3), modern root and seed (2)	0	0	0	0	NFA
Sunken Featured building 4										
063 SFB4	14	Sub-rectangular sunken floor building	10	50	Abraded charcoal (5), mixed taxa, modern root and seed (3)	0	0	0	0	Analysis
	13	Sub-rectangular sunken floor building	10	50	Good charcoal (5), mixed taxa, modern root and seed (2)	0	0	0	0	Analysis
	16	Sub-rectangular sunken floor building	10	50	Good charcoal (5), mixed taxa, silt and sand (2), modern root and seed (1)	0	0	0	0	Analysis
	15	Sub-rectangular sunken floor building	10	50	Good charcoal (5), mixed taxa, silt and sand (2), modern root and seed (1)	Hordeum 1	0	0	0	Analysis
1027	1	Clay deposit SFB4	-	10	Abraded charcoal (5), silt and sand (3), modern root and seed (2)	0	0	0	0	NFA
1028	10	Circular posthole	10	75	Very dirty charcoal (5), mixed taxa?, modern root and seed (3)	0	0	0	0	RC Dating
1030	11	Circular posthole	10	10	Abraded charcoal (5), mixed taxa, modern root and seed (2)	Hordeum 1	0	0	0	Analysis

Context no.	Sample no	Description	Total bulk volume (L)	Flot. sample (ml)	Matrix and notes	Cereal	Chaff	Weed	Other	Action required
Sunken Featured building 5										
167	46	Secondary fill of SFB 5	10	50	Good charcoal (5), mixed taxa, modern root and seed (3)	0	0	-1	0	Analysis 2
	47	NW Quadrant	10	50	Abraded charcoal (5), mixed taxa, modern root and seed (2)	Hordeum 1	0	0	0	Analysis
	44	SE Quadrant	10	150	Dirty charcoal (5), mixed taxa, silt and sand (4), modern root and seed (2)	0	0	0	0	Analysis
1036	45	Ovoid posthole	10	-		0	0	0	0	Needs sieving
1038					(-7					
Sunken Featured building 6										
281 SFB6	50	Sub-rectangular sunken floor building	10	50	Good charcoal (5), mixed taxa, modern root and seed (2)	0	Rachis segme nt 1	0	0	Analysis
	70	Sub-rectangular sunken floor building	10	25	Silt and sand (5), abraded charcoal (3)	0	0	0	0	Analysis
	48	Sub-rectangular sunken floor building	10	100	Good charcoal (5), mixed taxa, modern root and seed (3)	Hordeum 1	0	0	0	Analysis
	72	Sub-rectangular sunken floor building	10	100	Good charcoal (5), mixed taxa, modern root and seed (3)	Hordeum 1	0	0	0	Analysis
1039	49	Posthole within SFB6	10	100	Good charcoal (5), mixed taxa, modern root and seed (1)	Indet. cereal 1	0	0	0	Analysis
1041	51	Posthole within SFB6	10	50	Good charcoal (5), mixed taxa, modern root and seed (3)	Hordeum 1	0	0	0	Analysis
Unknown Date					(-)					
Post-Built Building 11										
419	214	Possible double posthole	10	100	Good chanrcoal (5) predom Quercus, modern root and seed (2)	0	0	0	0	NFA

Context no.	Sample no	Description	Total bulk volume (L)	Flot. sample (ml)	Matrix and notes	Cereal	Chaff	Weed	Other	Action required
421	212	Sub-ovoid double posthole	7	125	Good Charcoal (5) mixed, predom Quercus	0	0	0	0	NFA
423	199	Sub-circular posthole	1	50	Good charcoal (5), mixed taxa, modern root and seed (2)	0	0	0	0	NFA
425	215	Sub-ovoid double posthole	7	50	Small charcoal (5), modern root and seed (1)	0	0	0	0	NFA
427	211	Sub-ovoid double posthole	5	25	Abraded small charcoal (5) of mixed taxa, modern root and seed (2)	0	0	0	0	NFA
429	210	Figure '8' double posthole	7	25	Good charcoal (5), predom Quercus, modern root and seed (2)	0	0	0	0	NFA
Other features										
3	39	Ovoid shallow pit	10	25	Silt and sand (5), abraded	0	0	0	0	NFA
11	73	Sub-circular posthole	10	150	charcoal (2) Good charcoal (5), mixed taxa, modern root and seed (3)	Hordeum 1	0	0	0	Analysis
21	76	Ovoid pit	60	150	Good charcoal (5), mixed taxa, modern root and seed (4)	0	0	0	0	NFA
23	37	Ovoid pit	10	150	Good charcoal (5), mixed taxa, modern root and seed (2)	Hordeum 1	0	0	0	Analysis
25	40	Large ovoid pit	10	25	Abraded charcoal (5), mixed taxa, modern root and seed (3)	Hordeum 1	0	0	0	Analysis
37	17	Linear	10	50	Silt and sand (5), abraded charcoal (1)	0	0	0	0	Needs sieving
49	60	Large and complex deep ovoid pit with multiple depositions	20	50	Fine sand and gravel (5), abraded charcoal (3), mixed taxa	0	0	0	0	NFA
55	67	Medium sub- circular pit	20	100	Good charcoal (5), mixed taxa, fine silt and sand (3)	0	0	0	0	NFA
109	168	Sub-circular pit	5	25	Modern root and seed (5), good	0	0	0	0	NFA

Context no.	Sample no	Description	Total bulk volume (L)	Flot. sample (ml)	Matrix and notes	Cereal	Chaff	Weed	Other	Action required
			(L)		charcoal (3)					
115	169	Hearth	10		Abraded charcoal (5), mixed taxa, modern root and seed (1)	0	0	0	0	NFA
121	19	Sub-circular pit	10	25	Modern root and seed (5), abraded charcoal (1)	0	0	0	0	NFA
123	127	Circular pit	20	50	Abraded charcoal (5), mixed taxa, modern root and seed (1)	0	0	0	0	NFA
163	31	Pit	10	50	Abraded charcoal (5), mixed taxa, modern root and seed (3)	0	0	0	0	NFA
169	28	Ovoid pit	10	100	Abraded charcoal (5), silt and sand (3), modern root and seed (2)	0	0	0	0	NFA
185	18	Linear	10	200	Abraded charcoal (5), mixed taxa, silt and sand (1), modern root and seed (1)	0	0	0	0	NFA
187	5	Sub-ovoid posthole	10	50	Abraded charcoal (5), mixed taxa, modern root and seed (2)	0	0	0	Hazelnut 1	Analysis
189	7	Sub-circular posthole	10	50	No charcoal	0	0	0	0	NFA
191	6	Circular posthole	10	25	Silt and sand (5), very abraded charcoal (2)	0	0	0	0	NFA
249	75	Sub-ovoid pit	120	400	Very abraded charcoal (5), silt and sand (2), modern root and seed (2)	0	0	0	0	NFA
261	77	Ovoid pit	5	50	Good charcoal (5), mixed taxa, modern root and seed (3)	0	0	0	0	NFA
263	79	Sub-ovoid hearth	60	400	Good chracoal (5), mixed taxa, modern root and seed (3)	0	0	0	0	NFA
265	118	Ovoid hearth	40	1000	Small abraded charcoal (5), mixed taxa	0	0	0	0	NFA

Context no.	Sample no	Description	Total bulk volume (L)	Flot. sample (ml)	Matrix and notes	Cereal	Chaff	Weed	Other	Action required
269	144	Sub-circular hearth	20	250	Abraded charcoal (5), mixed taxa, modern root and seed (2)	0	0	0	0	NFA
271	190	Sub-ovoid pit	20	150	VGC charcoal (5), mixed taxa, modern root and seed (2)	Hordeum 1	0	0	0	Analysis
273	134	Irregular ovoid pit	5	200	Good charcoal (5), mixed taxa, modern root and seed (1)	0	0	0	0	NFA
275	110	Sub-circular hearth	85	1000+	Good charcoal (5), mixed taxa, modern root (1)	0	0	-1	0	NFA
277	176	Ovoid pit	10	50	Good charcoal (5), mixed taxa, modern root and seed (2)	0	0	0	0	NFA
279	143	Circular pit	2	10	Good charcoal (5), mixed taxa, modern root (1)	0	0	0	0	NFA
283	130	Sub-ovoid pit	20	500	Good Charcoal (5) predom Quercus	0	0	-1	0	NFA
303	133	Posthole	2	5	Modern root and seed (5), few tiny charcoal fragments	0	0	0	0	NFA
309	183	Sub-circular hearth	10	350	Abraded charcoal (5), mixed taxa	0	0	0	0	NFA
327	140	Circular Posthole	5	10	Modern root and seed (5), tiny charcoal fragments	0	0	0	0	NFA
329	142	Sub-circular posthole	10	50	Modern root (5), Abraded small charcoal (3)	0	0	0	0	NFA
331	146	Ovoid double posthole	20	100	Modern root (5), heavily abraded small charcoal (3) mixed taxa, modern seed (2)	0	0	0	0	NFA
333	128	Sub-circular posthole	20	100	Modern root (5), Abraded small charcoal (2)	0	0	0		NFA
337	157	Sub-circular hearth	5	10	Good charcoal (5), mixed taxa, modern root and seed (4)	0	0	0	0	NFA

Context no.	Sample no	Description	Total bulk volume (L)	Flot. sample (ml)	Matrix and notes	Cereal	Chaff	Weed	Other	Action required
339	114	Sub-circular pit	10	50	Good charcoal (5), mixed taxa, modern root and seed (2)	Hordeum 1	0	0	0	Analysis
343	163	Sub-circular pit	5	25	Abraded charcoal (5), mixed taxa, modern root and seed (2)	0	0	0	0	NFA
347	111	Ovoid pit	6	75	VGC Charcoal (5) predom Quercus, modern rootlet (1)	0	0	0	0	NFA
349	153	Sub-circular posthole	1	10	Good charcoal (5), mixed taxa, modern root and seed (1)	0	0	0	0	NFA
351	188	Possible pit	10	25	Good charcoal (5), mixed taxa, modern root and seed (1)	0	0	0	0	NFA
359	179	Circular posthole	10	10	Abraded charcoal (5), mixed taxa, modern root and seed (2)	0	0	0	0	NFA
363	121	Sub-ovoid pit	20	25	Abraded charcoal (5), mixed taxa, modern root and seed (2)	0	0	0	0	NFA
365	172	Possible sub- ovoid double posthole with disturbance from bioturbation	10	10	Modern root and seed (5), few tiny charcoal fragments	0	0	0	0	NFA
367	195	Sub-circular posthole	10	10	Modern root and seed (5), charcoal (3)	0	0	0	0	NFA
371	156	Ovoid hearth	10	10	Abraded charcoal (5), mixed taxa, modern root and seed (2)	0	0	0	0	NFA
373	154	Circular posthole	5	10	Modern root and seed (5), charcoal (3)	0	0	0	0	NFA
375	148	Posthole	4	10	Modern root and seed (5), charcoal (3)	0	0	0	0	NFA
377	132	Hearth	0.5	5	Modern root and seed (5), few tiny charcoal fragments	0	0	0	0	NFA
381	149	Sub-ovoid pit	1	10	Good charcoal (5), modern root and seed (4)	0	0	0	Hazelnut 1	Analysis
382		Cut of (381)			(1)					

Context no.	Sample no	Description	Total bulk volume (L)	Flot. sample (ml)	Matrix and notes	Cereal	Chaff	Weed	Other	Action required
385	155	Pit/hearth	5	10	Good charcoal (5), mixed taxa. modern root and seed (2)	0	0	0	0	NFA
391	189	Sub-circular posthole	5	25	Modern root and seed (5), tiny charcoal	0	0	0	0	NFA
393	181	Circular posthole	10	25	Modern root and seed (5), abraded charcoal (3)	0	0	0	0	NFA
405	165	Possible Pit	2	25	Small charcoal (5), predom Quercus, modern root and seed (1)	0	0	0	0	NFA
407	166	Possible circular posthole	2	10	Tiny charcoal (5), predom Quercus, modern root and seed (1)	0	0	0	0	NFA
413	229	Sub-ovoid hearth	5	25	Good charcoal (5), predom Quercus, modern root and seed (1)	0	0	0	0	NFA
415	208	Sub-ovoid hearth	7	25	Good charcoal (5), mixed taxa, modern root and seed (2)	0	0	0	0	NFA
437	207	Sub-ovoid pit	7	25	Good charcoal (5), mixed taxa, modern root and seed (2)	0	0	0	0	NFA
439	209	Sub-rectangular pit	5	25	Good charcoal (5), mixed taxa, modern root and seed (2)	Triticum 1	0	0	0	Analysis
489	200	Irregular linear	9	25	Good charcoal (5), predom Quercus, modern root and seed (1)	0	0	0	0	NFA
491	225	Sub-circular posthole	10	25	Good charcoal (5), predom Quercus, modern root and seed (1)	0	0	0	0	NFA
493	230	Irregular posthole disturbed through bioturbation	10	25	Good charcoal (5), predom Quercus, modern root and seed (1)	0	0	0	0	NFA
497	232	Sub-circular posthole	10	10	Good charcoal (5), predom Quercus, modern root and seed (1)	0	0	0	0	NFA

Context no.	Sample no	Description	Total bulk volume (L)	Flot. sample (ml)	Matrix and notes	Cereal	Chaff	Weed	Other	Action required
499	228	Sub-circular posthole	3	10	Good charcoal (5), predom Quercus, modern root and seed (3)	0	0	0	0	NFA
541	251	Ovoid pit	10	50	Abraded charcoal (5), mixed taxa, modern root and seed (1)	0	0	0	0	NFA
599	244	Circular pit	10	25	Good charcoal (5), mixed taxa, modern root and seed (2)	0	0	0	0	NFA
601	263	Sub-circular pit	5	10	Good charcoal (5), mixed taxa, modern root and seed (2)	0	0	0	0	NFA
603	258	Irregular pit or natural	10	50	Good charcoal (5), Quercus, modern root and seed (1	0	0	0	0	NFA
623	276	Sub-ovoid posthole	1	25	Good charcoal (5), Quercus, modern root and seed (1)	0	0	0	0	NFA
625	238	Pit/posthole	5	120	Good charcoal (5) predom. Quercus	0	0	0	0	NFA
631	239	Ovoid hearth	5	5	Modern root and seed (5), tiny fragments of charcoal	0	0	0	0	NFA
695	247	Circular hearth	10	150	Good charcoal (5), mixed taxa, modern root (1)	0	0	0	0	NFA
717	249	Sub-ovoid pit	10	100	Good Charcoal (5) predom Quercus, modern root and seed (1)	0	0	0	0	NFA
737	277	Sub-circular posthole	5	50	Good Charcoal (5) predom Quercus, moder root and seed	0	0	0	0	NFA
743	285	Large Sub- circular pit	20	200	Good Charcoal (5) predom Quercus	0	0	0	0	NFA
745	283	Large sub- circular pit	10	125	Good charcoal (5) of mixed taxa, modern root (1)	0	0	0	0	NFA

Context no.	Sample no	Description	Total bulk volume (L)	Flot. sample (ml)	Matrix and notes	Cereal	Chaff	Weed	Other	Action required
763	279	Possible ovoid pit	10	125	Good charcoal (5) of mixed taxa, modern root (1)	0	0	0	0	NFA
785	275	Irregular ovoid pit	5	100	Good charcoal (5), mixed taxa	0	0	0	0	NFA
791	278	Sub-circular pit	10	50	Good Charcoal (5), predom. Quercus, modern root and weeds (1)	0	0	0	0	NFA
925	270	Possible linear Pit	5	25	Good charcoal (5), predom Quercus, modern root and seed (1)	0	0	0	0	NFA
927	253	Circular posthole	10	100	Good charcoal (5), predom Quercus, modern root and seed (1)	0	0	0	0	NFA
937	259	Circular pit	10	10	Good Charcoal (5) mixed taxa modern root and seed (1)	0	0	0	0	NFA
941	237	Circular posthole	10	25	Good charcoal (5), predom Quercus, modern root and seed (1)	0	0	0	-1	NFA
943	265	Ovoid pit	10	300	Good Charcoal (5) mixed taxa modern root and seed (1)	0	0	0	0	NFA
945	271	Ovoid pit	5	10	Good charcoal (5), predom Quercus, modern root and seed (1)	0	0	-1	0	NFA
953	269	Probable sub- ovoid double posthole	5	60	Good Charcoal (5) mixed taxa modern root and seed (1)	0	0	0	0	NFA
957	241	Linear sub- circular pit with bioturbation disturbance	10	25	Good charcoal (5), Quercus	0	0	0	0	NFA
959	242	Sub-circular hearth with bioturbation disturbance	5	50	Good charcoal (5), predom Quercus, modern root and seed (1)	0	0	0	0	NFA
1017	23	Sub-circular posthole	10	10		0	0	0	0	NFA

Context no.	Sample no	Description	Total bulk volume (L)	Flot. sample (ml)	Matrix and notes	Cereal	Chaff	Weed	Other	Action required
1079	66	Circular posthole	0.5	5	Silt and sand (5), tiny fragments of abraded charcoal	0	0	0	0	NFA
1161	80	Ovoid hearth	20	400	Good charcoal (5), mixed taxa	0	0	0	0	NFA
1201	182	Sub-circular posthole	10	5	Modern root and seed (5), tiny charcoal fragments	0	0	0	0	NFA
1203	173	Circular posthole	20	10	Modern root and seed (5), tiny charcoal fragments	0	0	0	0	NFA

1.5 *Contamination*

There is little possibility that any of the samples are contaminated, as the site lies wholly with an agricultural landscape.

1.6 **Residuality**

Any non-charred material within the samples (rootlets, seed cases and invertebrate casings) is considered intrusive to the deposit and shows that residual material has been collected with each sample that does not relate to its primary age or function. Residual material may also exist within each sample as all deposits had been truncated by agricultural practices and no deposits were sealed. Some of the samples with abraded charcoal may represent the fact that the material has been moved around prior to final deposition. The range of periods represented on the Lanton Quarry site indicate that this area of landscape has been favoured for settlement from Mesolithic through Neolithic, Bronze Age, Iron Age and Early Medieval times, and therefore the potential for earlier material to be become incorporated in the fills of features cut into the ground at a later date will always remain.

1.7 *Condition*

Most of the samples are clean, with little adherence of fine silts, and all are dry. Few charcoal fragments show signs of modern breakage.

1.8 Primary sources and documentation

There are no primary sources or documentation that might enhance the study of this collection

1.9 *Methodology*

All features were excavated by hand and all material excavated was processed on site by flotation. The bulk samples, of varying volumes (from 0.5 to 100 litres) were sieved to 500 microns. Each sample was bagged separately, in sealed plastic bags, and assigned a unique sample number, which was written on each sample bag, along with context information. All bags were stored in two large plastic boxes. A sample register, context register and context sheets were supplied with the samples. At least 50 ml of each sample, or the whole sample if it was less than 50ml, was placed in a Petri dish and scanned at low magnifications (up to x50), using a BMSV zoom stereomicroscope. Notes on the matrix, and scores for cereals, chaff, weeds and other botanical residues such as charred hazelnut shells were made and are presented in Table 1. Bracketed numbers within the table represent relative abundance in each sample from (1), very little, through to (5), very abundant. Unbracketed numbers are actual counts of each item. All data was

entered into an Excel spreadsheet and a judgment made as to whether further work needed to be undertaken.

2. STATEMENT OF POTENTIAL

2.1 Value of the Data

The Lanton environmental samples can add some very useful data to the presently sparse environmental record for north Northumberland. Thirlings (van der Veen 1982), Whitton Hill (Miket 1985), and Cheviot Quarry (Johnson and Waddington in press) have all provided prehistoric environmental data, but no data exists for the Early Medieval period locally. The nearest contemporary site is at Ratho (Smith 1995) to the south of Edinburgh. The small Early Medieval assemblage from Lanton Quarry is therefore of great potential value in understanding Early Medieval land-use and economic practices in the Milfield Basin, an area which hosts a large quantity and variety of Early Medieval activity.

2.2 Aims of Research

Given the very small quantity of environmental samples from northern England generally, and north Northumberland particularly, the suitable material should be thoroughly analysed. Full assessment of the small numbers of carbonised plant remains, and comparison with other assemblages, will allow the full research potential of these samples to be achieved.

2.3 Integration of Study with Other Research

The study of this assemblage could be enhanced through comparison with the data from the nearby sites of Cheviot Quarry (Johnson and Waddington in press), Thirlings (Miket 1987), and Whitton Hill (Miket 1985), as well as sites further afield, such as Ratho (Smith 1995).

3. ARCHIVE REQUIREMENTS

3.1 Storage and Curation

The environmental samples are presently contained in sealed, labelled plastic bags. Each sample is individually bagged. These bags are stored in a two plastic storage boxes.

3.2 Retention and Discard Policy

It is recommended that all of this collection is kept for future study.

4. REFERENCES

HBMC 1991. Management of Archaeological Reports. English Heritage.

Huntley, J and Stallibrass, S. 1995. *Plant and vertebrate remains from archaeological sites in northern England: Data reviews and future directions.* Research report No. 4 Architectural and Archaeological Society of Durham and Northumberland. Durham

Johnson, B and Waddington, C. In press. Prehistoric and Dark Age Remains from Cheviot Quarry, Milfield Basin, Northumberland. *Archaeological Journal*

Miket, R. 1985. Ritual Enclosures at Whitton Hill, Northumberland. *Proceedings of the Prehistoric Society* 51: 137-148.

Smith, A. 1995. The excavations of Neolithic, Bronze Age and Early Historic features near Ratho, Edinburgh. *Proceedings of the Society of Antiquaries Scotland* 125: 69-138

van der Veen, M. 1982. Carbonised plant remains from Whitton hill (Northumberland). *Ancient Monuments Laboratory Report* 3832. English Heritage. London

van der Veen, M. 1002. Crop Husbandry Regimes: An archaeobotanical study of farming in norther England, 1000BC – AD 500. Sheffield Archaeological Monographs 3. Sheffield.

Appendix III

Lanton Vertebrates Assessment.

John R. Stewart,
Department of Biology,
U.C.L.,
Gower St.,
London
WC1E 6BT.

1. **FACTUAL DATA**

1.1 Quantity of Material

57 bags of vertebrate remains were received for assessment from Lanton Quarry in north Northumberland. An assessment of the potential information the contain follows.

Table 1 lists all the material from Lanton Quarry with the provenance, age where known, condition, taxonomic identities and skeletal elements. The number of fragments in each of the 56 bags of bones is quantified with an indication of the size range of the undetermined bone fragments.

1.2. Condition of the Material

The condition of material is generally poor with non burnt bones lacking mechanical strength with a crumbly texture. Few (only 1) of the bones is complete enough for identification. Similarly many of the ungulate teeth are damaged and are loosing their dentine. Presumably this is a result of the burial conditions they were subjected to. It may be of interest to note that the bone material identifiable as Neolithic contained no identifiable material. The Anglo Saxon material was however also very poor.

The burnt material consisted of comminuted bone fragments that were calcined (white in colour) indicating that temperatures endured were relatively high. None of the burnt bone was identifiable taxonomically.

1.3. Provenance of Material

The provenance of the material is listed in Table 1.

1.4. Range and Variety of Material

Three species of mammal are present among the skeletal remains. They are domestic cattle *Bos taurus*, horse *Equus ferus* and pig *Sus scrofa*. The domestic cattle is the best represented by numbers of identifiable element (N=12) followed by horse (N=8) while pig was represented by a single M₃. The identifiable assemblage is dominated by teeth with a single humerus of domestic cattle forming the sole identified post-cranial element. This is no doubt due to the poor condition of the bones.

1.5. The existence of primary sources or relevant documentation to enhance the site data

N/A

1.6. Statement of Potential

The potential of the material is not inherently high although the contextual information may have an impact on this. It is clear that the assemblage suffers from preservation bias and that the Neolithic contexts in particular have undergone loss of bone due to poor chemical burial poor.

All the project design questions etc should be addressed by the excavation team.

Site specific questions should include the correlation between the occurrence of burnt bone and other burnt material and the types of contexts involved. I am not entirely sure that none of the burnt bone could be human coming from cremations.

1.7. Storage and Curation

Any storage and curation of this collection should consider the poor physical condition of the bone. The value of the collection is not great unless the contextual information has an impact.

Table 1. List of material vertebrate material from Lanton Quarry.

Finds Number	Context number	Finds category	Age	Description of the bone	Size (cm)	Surface alteration	Elements	Taxon
6	015	Tooth	A-S	Tooth frags.	5	Not Burnt	Molar/Premolar	Ungulate
30	Unstrat.	-	Modern	10+ frags. of bone + dust	1.5 - 0.3	Poor condition. Not Burnt	3	Vertebrate
34	015	Bone/Teeth	A-S	1 tooth + many more frags. of at least 1 more tooth + 4 bone frags	3	Not Burnt	Upper/Lower molar. Frags. of at least 1 more molar	Bos + Large mammal
46	017	Bone/Teeth	A-S	1 tooth, 2 frags. of tooth/teeth + 1 bone frag.		Not Burnt	1 Molar/premolar + molar/premolar frags. + undet bone frag.	Equus + Large mammal
57	019	Bone/Teeth	A-S	12 teeth of frags., 20+ tooth frags., 20+ bone frags	?	Not Burnt	3 upper mollars/premolars, 1 lower molar/premolar, 1 frag. of U/L molar premolar, 1 lower M3, 2 lower M3s, 1 lower M1/M2, 1 lower M1/M2, 1 m1/M2, 1 frag. of metapodial shaft, 1 bone frag. with facet. + many frags of teeth and bone	3 Equus, 6 Bos, 1 Sus, 40+ Large mammal
82	167	Bone	A-S	1 tooth and 4 frags of tooth	;	Not Burnt	1 Lower M3 and 4 frags of molar/premolar?	Bos
86	063	Bone	A-S	12 frags. of tooth	5	Not Burnt	Molar / Premolar	Artiodactyle (Bos?)

107	121	Bone		10+ long bone frags and 2 tooth frags	;	Poor condition. Not burnt	10+ long bone frags + 2 molar/premolar frags.	Artiodatyle
108	121	Teeth		12 frags. of tooth/teeth	5	Poor condition. Not burnt	Molars/premolars	Ungulate - Uquus/Bos
121	167	Bone	A-S	1 frag. of cortical bone	2.5	Calcined	;	Large mammal
122	167	Bone	A-S	1 frag. of cortical bone	4	Not Burnt	5	Large mammal
123	167	Bone	A-S	1 frag. of cortical bone	4	Not Burnt	5	Large mammal
124	167	Bone	A-S	Tooth frag.	5	Not Burnt	Molar/Premolar	cf. Equus?
125	167	Bone	A-S	1 frag. of long bone	5	Not Burnt	3	Large mammal
148	281	Bone	A-S	11 frags. of cortical bone	3.5 - 0.5	Calcined	5	cf. Large mammal
158	089	Teeth		1 tooth and 4 frags of tooth/teeth	5	Not burnt	Lower M3 + frags. of molars/premolars	Bos + Artiodactyles
164	089	Teeth		1 tooth + 7 frags. of tooth/teeth	5	Not Burnt	Lower M3 + frags. of molars/premolars	Bos + Artiodactyle/Persisodactyle
165	089	Bone		2 frags. of bone (1 cortical 1 spongy)	2.3 - 2	Not burnt	?	Vertebrate
169	049	Bone	A-S	1 frag. of bone	0.7	Calcined	}	Vertebrate
172	055	Teeth		2 teeth, 1 frag. of tooth, 7 other frags. of teeth	?	Not Burnt	2 lower molars/premolars, 1 frag. of 3rd lower molar and 7 enamel frags of molars/premolars	Equus and cf. Equus
176	049	Bone		6 frags. of thick cortical bone	0.5 - 1	Not Burnt	?	cf. Large mammal
214	181	Bone		1 frag. of	2	Not Burnt	}	Large mammal

				cortical bone				
217	049	Bone		2 frags. of long bone?, 2 frags. of teeth	3	Poor condition. Not burnt.	5	Ungulate + Large mammal
219	181	Bone		7 frags. of bone	1.6 - 0.4	Calcined and Not burnt	3	Large mammal + Vertebrate
222	055	Teeth		20 ish frags. of tooth	;	Poor condition. Not burnt	;	Equus/Bos?
281	1189	Bone		6 frags. of bone	1 - 0.45	Calcined	?	Vertebrate
315	255	Bone		1 frag. of bone?	0.4	Calcined	?	Vertebrate
336	255	Bone		3 frags. of cortical bone	0.3 - 0.7	Calcined	;	Vertebrate
391	257	Bone		6 frags. of bone	0.8 - 0.3	Calcined	?	Vertebrate
402	287	Bone	Neo.	20+ frags. of bone (includes cortical long bone frags.)	<1.2	Calcined	5	Vertebrate
454	323	Bone		3 frags. of bone	0.6 - 0.15	Calcined	?	Vertebrate
461	377	Bone		1 frag. of bone	1	Calcined	5	Vertebrate
468	319	Bone		1 frag. of bone	0.4	Calcined	5	Vertebrate
500	533	Bone		20+ (nearer 50) frags. of bone	<2	Calcined	;	Vertebrate/Large mammal
510	465	Bone		20+ frags. of bone	<1.2	Calcined	;	Vertebrate
511	1209	Bone		1 frag. of bone	1.5	Calcined	?	Vertebrate
516	461	Bone		2 frags. of cortical bone	2.3 & 0.8	Calcined	;	Vertebrate
517	477	Bone		6 frags. of cortical bone	>0.1 - 0.2	Not burnt	5	cf. Large mammal
519	475	Bone		15 frags. of bone	1.2 - 0.2	Calcined	5	Vertebrate
520	479	Bone		5 frags. of cortical bone	2.5 - 0.7	Calcined	5	Vertebrate
521	467	Bone		3 frags. of bone	0.2 - 0.3	Calcined	5	Vetrebrate

526	439	Bone		11 bone frags.	1.5 - 0.4	Calcined	?	Vertebrate
527	571	Bone		20+ frags. of	< 1	Calcined	?	Vertebrate
				bone				
534	477	Bone		20+ frags. of	1.4 - 0.2	Calcined	5	Vertebrate
				bone				
545	399	Bone		8+ frags of	1 - 0.2	Not burnt	?	Vertebrate
				bone				
546	469	Bone		5+ frags. of	0.3 - 0.15	Calcined	?	Vetebrate
				bone				
600	597	Bone	Neo.	8 frags. of bone	1.6 - 0.15	Calcined	?	Vetrebrate
602	943	Bone		4 frags. of bone	1.3 - 0.3	Calcined	?	Vertebrate
634	599	Bone		20+ frags. of	2 - 0.2	Calcined	?	Vertebrate
				bone				
643	1013	Bone		1 frag. of bone	1	Calcined	5	Vertebrate
644	535	Bone	Neo.	1 frag. of bone	1.5	Not burnt	?	Vertebrate
672	533	Bone	Neo.	20+ frags. of	;	Calcined and	Large mammal	
				bone		Not burnt		
728	803	Bone		15 ish frags. of	0.7	Calcined	?	Vertebrate
				bone				
762	479	Bone		3 frags. of bone	1 - 0.7	Calcined	?	Vertebrate
842	799	Bone		1 frag. of bone	0.7	Calcined	5	Vertebrate
843	1028	Bone	A-S	2 frags. of long	?	Not burnt	Left humerus	Bos (small breed?)
				bone?, 2 frags.				, , , , , , , , , , , , , , , , , , ,
				of teeth				
848	1182?	Bone	5	4 bone frags.	0.6 - 0.3	Calcined	5	Vertebrate

Appendix IV

Lanton Lithic Assessment

Dr Clive Waddington ARS Ltd

The section headings in the following assessment report refer to those in the 'Management of Archaeological Projects' (HBMC 1991), Appendix 4.

1. FACTUAL DATA

1.1 **Quantity**

A total of 51 chipped lithics were recovered form the Lanton excavations and were identified as being of prehistoric date.

1.2 **Provenance**

Table 1 below lists the feature numbers/contexts from which the material was recovered. Most of the Neolithic pieces came from pit fills in and around the Neolithic structures with a few more from posthole fills. Most of the Mesolithic material came from within the sand and gravel substratum.

Table 1. Lithic counts by context.

Context No	Context Type	No Lithics	Lithic Types Present	Period
245		1	Flake	
015		1	Flake	
019		2	Flake, Core	
783		2	Blades	Neo
637		1	Flake	
181		10	Flakes, Point, Knife, Scraper	Neo
281		1	Flake	
1076		1	Flake	
083		2	Flake, Core	Mes
255		1	Bladelet	Mes
267		1	Retouched Blade	Mes-Neo
1066		1	Blade	Neo
011		1	Flake	
311		1	Blade	Neo?
535		2	Blades	
319		1	Flake (tuff)	Neo
595		1	Flake	
799		1	Flake	
103		1	Flake	
907		1	Flake	
1009		1	Flake	
533		2	Flake, Blade	
1215		1	Core	Mes
467		1	Flake	
431		1	Blade	Mes

055	1	Flake	
597	1	Flake	
593	1	Flake	
921	1	Flake	
595	1	Flake	
779	1	Core	
587	1	Flake	
017	1	Core	
Unstrat	4	Blades, Flake	Neo
Total	51		

1.3 *Dating*

The Lanton assemblage of lithics contains diagnostic material of Mesolithic and Neolithic date. The diagnostic Mesolithic material is all made on non-flint locally occurring material such as agate, while the Neolithic material is made exclusively of flint – much of it of good quality. There is also one piece of chipped tuff, probably from Langdale in the Lake District, and this is likely to have been chipped from a stone axe head.

1.4 Contamination

Most of the Neolithic material came from discrete pit features that had not been disturbed by later activity. The Mesolithic pieces were retrieved from within the sand and gravel substratum and so are likely to have been chipped and discarded in another location before the being flushed downstream by the glacial melt-waters that deposited these gravel spreads.

1.5 **Residuality**

The range of periods represented on the Lanton Quarry site indicate that this area of landscape has been favoured for settlement from Mesolithic through Neolithic, Bronze Age, Iron Age and Early Medieval times, and therefore the potential for earlier material to be become incorporated in the fills of features cut into the ground at a later date will always remain. However, the location of the various features across the site indicates that activity in succeeding periods took place at different foci across the terrace surface.

1.6 Range and Variety

The assemblage contains a mixture of waste flakes and blades, broken blade tools, and other blade-based tools including knives, scraper, point and retouched blades. These pieces are Neolithic in date and are made from good quality flint, including some nodular flint clearly imported to the North East region. A good example of the latter is the long unmodified blade from context 783. The Mesolithic material includes flakes and some micro-cores for microlith production made predominantly on agates and chert. The quantities of lithics made from the different raw materials are shown in Table 2 below.

Table 2. Breakdown of lithics by raw material.

Raw Material	Quantity
Flint	29
Agate	12
Chert	8
Other	2
Total	51

1.7 Condition

None of the pieces show fresh breaks and therefore the broken pieces have been broken in antiquity prior to discard. The flint pieces from the Neolithic pits are in mint condition and none show any signs of patina development. Conversely the agate and chert Mesolithic pieces from the gravel substratum sometimes show evidence of rolling and abrasion and many have developed patinas on them indicating their greater antiquity and the taphonomic processes that have brought them to their resting place.

1.8 Primary Sources and Documentation

There are no primary sources or documentation that might enhance the study of this collection.

1.9 Means of Collecting the Data

The lithics were excavated from the ground using hand tools (trowels and small tools) and from sieves with a 1cm² mesh. Each lithic was washed in tap water and gently cleaned with a toothbrush before being left to air dry. Each lithic was placed in an individual plastic bag that was labelled with a unique small find number and the context number.

For the assessment, the lithics were un-bagged and laid out on tables and grouped by context. Lithic counts and weights were recorded and a preliminary examination made of all pieces. The sherds were then re-bagged and packed, by context, into a sturdy plastic storage box.

2. STATEMENT OF POTENTIAL

2.1 Value of the Data

The Lanton lithic assemblage adds some useful data to that collected at Cheviot Quarry and Thirlings. In particular, the finds of Neolithic material from features associated with Neolithic activity and buildings provides a rare glimpse of definite Neolithic material. In North East England very little is known about Neolithic flint assemblages and there is very little in the way of dating control for such Neolithic artefacts. This collection, though small, provides the potential for some associated dating of the various forms. The observation that the Neolithic material is all flint, and much of this good quality imported material, supports similar observations made on the surface fieldwalking collection from Lanton, but also for the Neolithic material recovered from Cheviot Quarry and Bolam Lake.

2.2 Aims of Research

Given the low quantity of Neolithic material known from northern England generally the lithics should be documented thoroughly by production of an illustrated catalogue. The following aspects would be worthy of further study.

2.2.i Dating and Cultural Associations

The dating of the lithics can be partly determined on the basis of typology; however, more secure direct dating of the Neolithic material from discrete pit features is possible. AMS dating of surviving organic residues in the pit fills from short-lived specie, single entity samples would be the ideal.

2.2.ii Characterisation

Full assessment of the material types and comparison with other assemblages will allow the full research potential of this small, but useful assemblage, to be realised.

2.2.iii Function

Insights into the function of the various pieces can be suggested on the basis of typological form. The other way of assessing lithic function is to examine the organic residues and/or wear patterns surviving on the lithic surface. These techniques, though potentially informative, may be better focussed on larger assemblages or as part of a project that looks at other Neolithic lithics from a larger group of sites.

2.3 Integration of Study with Other Research

The study of this assemblage could be enhanced through comparison with the dates, styles and circumstances of discard with Neolithic assemblages from the nearby sites of Cheviot Quarry (Waddington 2000; Johnson and Waddington in press), Thirlings (Miket 1987), Bolam Lake (Waddington and Davies 2002) and elsewhere (e.g. Harding 1981; Miket 1976; 1981; 1985; Waddington 1996).

3. ARCHIVE REQUIREMENTS

3.1 Storage and Curation

The lithics are currently contained in sealed and labelled plastic bags. Each lithic is individually bagged and those lithics from the same context all bagged again in a context specific larger bag. These bags are stored in a sturdy plastic storage box.

3.2 Retention and Discard Policy

It is recommended that all of this collection is kept for future study.

4. REFERENCES

Harding, A. 1981. Excavations in the prehistoric ritual complex near Milfield, Northumberland. *Proceedings of the Prehistoric Society* 46: 87-135.

HBMC 1991. Management of Archaeological Reports. English Heritage.

Herne, A. 1988. A time and place for the Grimston Bowl. In J.C. Barrett and I.A. Kinnes (ed.) *The Archaeology of Context in the Neolithic and Bronze Age: Recent Trends.* Sheffield, Department of Archaeology and Prehistory: 9-29.

Miket, R. 1976. The evidence for Neolithic activity in the Milfield Basin, Northumberland. In C.B. Burgess and R. Miket (ed.) *Settlement and Economy in the Third and Second Millenia BC*. Oxford, British Archaeological Reports: 113-142.

Miket, R. 1981. Pit Alignments in the Milfield Basin, and the Excavation of Ewart 1. *Proceedings of the Prehistoric Society* 47: 137-146.

Miket, R. 1985. Ritual Enclosures at Whitton Hill, Northumberland. *Proceedings of the Prehistoric Society* 51: 137-148.

Needham, S. 2005. Transforming Beaker culture in North-West Europe; processes of fusion and fission. *Proceedings of the Prehistoric Society* 71: 171-217.

Piggott, S. 1954. Neolithic Cultures of the British Isles. Cambridge University Press.

Waddington, C. 1996. The 1995 Excavation on the Coupland Enclosure and Associated 'Droveway' in the Milfield Plain, Northumberland. *Universities of Durham and Newcastle Upon Tyne Archaeological Reports for 1995* 19: 9-15.

Waddington, C. 2000. Neolithic pottery from Woodbridge Farm, The Old Airfield, Milfield. *Archaeologia Aeliana* 5th series 28: 1-9.

Waddington, C. and J. Davies. 2002. Excavation of a Neolithic settlement and late Bronze Age burial cairn near Bolam Lake, Northumberland. *Archaeologia Aeliana* 5th series, 30: 1-47.

Appendix V

Coarse stone assessment

Ann Clarke

1. Brief description of assemblage:

The coarse stone assemblage comprises 24 objects.

There are 10 possible cobble tools, all of which are of a similar shape and size, and 1.3 come from pits of a Neolithic or later date.

There is also a large quern rubber from one of the Neolithic pits.

The rest of the stone objects are saddle querns or large blocks of stone. These are mainly just fragments and these will be examined for possible refits across the site.

Geological identification will need to be undertaken. Initial observation suggests that the identified saddle querns are fine-grained limestone. It is likely that the stone is locally derived.

It is of interest that there are no rotary querns of lava to be found in the Anglo Saxon contexts at Milfield. This stone is derived from the continent and its use for querns appears to be peculiar to the Anglo Saxon communities.

The querns and larger stone blocks come from a variety of contexts, in particular pits 15 and 17 in the Anglo Saxon Grubenhausen.

2. Work to be undertaken to produce catalogue and report.

Cleaning the artefacts.

Check for refits of fragments.

Geological identification

Use wear analysis

Measurements

Analysis of artefact type by context

Literature search of other Anglo Saxon sites in the north of England/Scotland in order to compare and contrast the use of coarse stone for querns, anvils and structural use.

3. List of coarse stone artefacts and context:

115, 017, SFB 2

Large broken block. Anglo Saxon - pit

in Grubenhausen

114, 015, SFB 3

Large broken block. Anglo Saxon – pit

in Grubenhausen

103, 1066

Large broken block. Anglo Saxon – pit

in posthole building.

in

116, 017, SFB 2

Large broken block. Anglo Saxon - pit

in Grubenhausen

504, 319

Cobble tool. Neolithic pit.

459, 319

Grubenhausen?

Cobble tool. Neolithic pit.

443, 311

Pit/post-

Cobble tool. Pit

689, 533

Cobble tool. Neolithic pit.

Anglo Saxon -

569, 597

Cobble tool. Neolithic pit.

from

538, 313

Cobble tool. Pit

458, 319

Neolithic pit.

Cobble tool. Neolithic pit

457, 319

hole.

Cobble tool. Neolithic pit.

112, 015 Large boulder. Anglo Saxon – pit in Grubenhausen.

473, 265

Cobble tool. Pit

633, 595

Cobble tool. Pit

554, 017

Saddle quern. Anglo Saxon – pit

in Grubenhausen.

113, 015 SFB 3

?quern. Anglo Saxon – pit

Grubenhausen.

472, 255

Large block. Posthole

393, ?1028/1030

Large granite block. Anglo

Saxon

474, 117

Quern fragment.

hole

555, 017

Large stone slab.

Pit in Grubenhausen

394, 205

Saddle quern. Posthole

post building 5

499, 355

Quern rubber.

547, 467

Large block. Post

Appendix VI

Lanton Prehistoric Ceramics Assessment

Dr Clive Waddington, Archaeological Research Services Ltd.

The section headings in the following assessment report refer to those in the 'Management of Archaeological Projects' (HBMC 1991), Appendix 4.

1. FACTUAL DATA

1.1. **Quantity**

A total of 591 prehistoric pottery sherds were recovered form the Lanton excavations and were identified as being of prehistoric date. It is possible that a few sherds of early historic material is present as a result of the Anglo-Saxon activity on the site, but this is by no means certain. The great bulk of the material is of Neolithic date with most of this belonging to the Early Neolithic.

A large number of vessels are represented and this can only be quantified with any certainty at the analysis stage.

The pottery weighed in total 6232.08g reflecting the large size of this assemblage overall.

1.2. Provenance

Table 1 below lists the feature numbers from which the material was recovered, ordered by pottery style. Most of the Neolithic sherds came from pit fills in and around Neolithic structures with a few more from posthole fills. The Late Bronze Age Flat-Rimmed Ware came from the Late Bronze Age roundhouse and a nearby rectangular building. A few fragments of later prehistoric pot were recovered from features associated with the supposed Iron Age roundhouse.

Table 1. Sherd counts and weight by context and pottery type

Type	Context	No Sherds	Weight
Early Neolithic Wares			
	285	24	106.8
	597	33	222.2
	749	95 plus crumbs	774.42
	251	9	121.8
	297	66	925.9
	55	2	55.0
	291	5	29.9
	021	5	66.5
	183	2	47.6
	535	17	297.0
	319	11	65.4
	595	11	109.4
	1189	33	261.73
	287	9	65.7
	561	18	93.2
	529	6	94.7

	265	3	5.0
	591	2	2.5
	593	2	24.6
	369	1	9.2
	431	2	13.9
	267	13	258.3
	335	44	
			385.9
	121	3	139.4
	533	16	379.8
	977	1	5.5
	615	2	17.9
	949	8	55.3
	1192	7	76.1
	361	1	32.9
	1183	1	15.3
	571	5	8.5
	381	1	16.6
	1013	3	8.4
	899	15	90.9
Impressed Ware			
	783	9	312.8
	355	5	129.7
	1215	3	111.9
	799	3	33.5
Grooved Ware			
	973	5	121.6
Beaker			
	181	28 plus crumbs	250.7
Flat-Rimmed Ware			
	475	1	29.0
	1203 (rectangular	2	23.3
	PBB 9)		
	465	2	8.73
	521 (rectangular	3	29.6
	PBB 13)		
	ĺ		
Iron Age (?)			
<u> </u>	107	1	14.6
	255	24	110.2
Unknown			
	907	4	13.9
	949	12	44.0
	973	9	48.1
	435	1	40.0
	1009	1	20.1
	589	1	3.4
	113	1	3.7
	113	1	J. 1
	54 Contouts	501	
	54 Contexts	591	

1.3. *Dating*

The Lanton assemblage of prehistoric pottery is of considerable interest as it contains evidence for all the main pottery styles associated with the Neolithic. This includes Early Neolithic forms such as Carinated Bowls, Shouldered Bowls and plain upright vessels, and the subsequent Impressed Ware, Grooved Ware and Beaker. The Beaker sherds appear to be from a single collapsed vessel that is of All-Over-Cord (AOC) type and which is thought to typify early beakers in Britain. Based on dates from nearby sites with similar pottery the Neolithic sequence is likely to date from ϵ . 4000 cal BC through to ϵ . 2000 cal BC.

1.4. *Contamination*

For the most part, the areas of prehistoric activity were not disturbed by later features and there is no reason to suppose that there is contamination by later material in these cases. The exception was the Beaker pit and a few pits containing Neolithic pottery in and around the area of the Anglo-Saxon settlement, however, the finds from the Beaker pit were exclusively of Beaker from the same collapsed vessel.

1.5. *Residuality*

The range of periods represented on the Lanton Quarry site indicate that this area of landscape has been favoured for settlement from Mesolithic through Neolithic, Bronze Age, Iron Age and Early Medieval times, and therefore the potential for earlier material to be become incorporated in the fills of features cut into the ground at a later date will always remain. However, the location of the various features across the site indicates that activity in succeeding periods took place at different foci across the terrace surface.

1.6. Range and Variety

Early Neolithic Bowls

A wide range of Early Neolithic ceramic forms are present ranging from classic rolledover rim, everted rim, flared rim and upright rim forms to some expanded flat-rimmed
pieces that could potentially belong to a transitional vessel form that links Early Neolithic
styles to the Impressed Ware tradition. Other notable pieces include the plain ware vessel
with a handle recalling southern traits typical in of 'Windmill Hill Ware' (see Piggott
1954). There are Carinated Bowls, Shouldered Bowls as defined by Herne (1988), as well
as upright bag-shaped vessels and small open bowls. There is a wide range in vessel size
from small to large suggesting uses for a variety of purposes – from storage and cooking
to serving and eating. The fabric is generally of a very high quality and displays the usual
very highly burnished finish typical on Northumbrian Early Neolithic pottery.
Carbonised residues are present on some sherds. The combined weight of the total
unwashed Early Neolithic sherds was 4883.25g.

Impressed Ware

Some good examples of Impressed Ware are evident including fragments from very substantial thick-walled vessels. It has a distinctive rough fabric with developed rims and abundant fingernail impressions. The rim sherds show the presence of a high shoulder in some cases reminiscent of the Early Neolithic 'Shouldered Bowls'- again suggesting a typological link with the preceding ceramic styles. Much of this pottery is in more

delicate condition than the more finely-made Early Neolithic wares. The combined weight of the total unwashed Impressed Ware sherds was 587.9g.

Grooved Ware

Some sherds of Grooved Ware were recovered from a single pit fill. This includes a large rim sherd with decorated cavetto zone below the rim. The combined weight of the total unwashed Impressed Ware sherds was 121.6g.

Beaker

A single example of a Beaker with an all-over-cord (AOC) decorative scheme was recovered from a pit at the southern end of the site. All the sherds from this context are from the same vessel, with the exception of one small fragment from a potentially different vessel. AOC Beakers with a low carination, and this appears to be such a vessel, are generally considered to be an early form of Beaker in Britain (see Needham, 2005, 182). The vessel had clearly collapsed due to soil pressure and may relate to a Beaker burial that has since decayed in the acidic conditions that prevail in the sand and gravel deposits. The combined weight of the total unwashed Beaker sherds was 250.7g.

Flat-Rimmed Ware

A small assemblage of at least seven sherds of Flat-Rimmed Ware related material was recovered from the pit fills in and around the Late Bronze building towards the centre of the stripped area. The combined weight of the total unwashed Flat Rimmed Ware sherds was 90.63g.

Possible Iron Age Pottery

A small assemblage of small sherds of undiagnostic later prehistoric ceramic were recovered from features associated with, and near to, the roundhouse supposed as being of Iron Age date on account of its large size. These sherds are relatively unremarkable but given the paucity of Iron Age ceramics from the region make this small assemblage worthy of note. The combined weight of the total unwashed possible Iron Age sherds was 124.8g.

A further 29 sherds of unknown attribution were also recovered with a combined weight of 173.2g.

1.7. *Condition*

A few of the sherds show fresh breaks indicating the delicate condition of some of the pottery, in particular the Beaker and Impressed Ware sherds. None of the pottery was washed after excavation so that any adhesing organic residues could be identified and, if suitable, submitted for chemical analysis of the residues or radiocarbon dating. Burnt organic deposits were noted on several sherds.

1.8. Primary Sources and Documentation

There are no primary sources or documentation that might enhance the study of this collection.

1.9. *Means of Collecting the Data*

The ceramics were excavated from the ground using hand tools (trowels and small tools) and from sieves with a 1cm² mesh. Each sherd was air dried, bagged and the bag labelled

with a unique small find number. After drying each sherd was placed in acid free paper and then wrapped in bubble wrap before being placed in a sealed individual plastic bag that was labelled.

For the assessment, the sherds were un-bagged and laid out on tables and grouped by context. Sherd counts and weights were recorded and a preliminary examination made of all pieces. Some pieces were able to be re-fitted at this stage and stylistic and decorative traits noted. The sherds were then re-bagged and packed, by context, into a sturdy plastic storage box.

2. STATEMENT OF POTENTIAL

2.1 Value of the Data

The Lanton assemblage of prehistoric pottery adds an important collection to the assemblages already recovered from Cheviot Quarry, Thirlings and Yeavering. In particular, the finds of Impressed Ware, Grooved Ware and Beaker make important additions to the otherwise meagre representation of these pottery styles in the Milfield plain. The Early Neolithic pottery is also of importance as there is some pottery with everted and flattened rims that could feasibly belong to a typologically transitional pottery form that could link Carinated Bowls sensu-stricto to the later Impressed Wares. This is particularly promising as there is a distinct chronological gap emerging, as indicated by the radiocarbon chronologies now available, between the end of use of Carinated Bowls and the beginning of Impressed Ware use.

2.2 Aims of Research

Given the low quantity of Neolithic material known from northern England generally the pottery should be documented thoroughly by production of an illustrated catalogue. The following aspects would be worthy of further study.

Dating and Cultural Associations

The dating of the pottery can be partly determined on the basis of typology, however, more secure direct dating of the possible transitional Early Neolithic bowls and the handled vessel, the Impressed Ware, Grooved Ware and Beaker are important priorities. AMS dating of any surviving organic inclusions in the pottery fabric or from short-lived specie, single entity samples from the associated context fills would be the ideal dating samples. Previous results from dating the organic residues themselves adhesing to the pot surfaces from the Cheviot Quarry site have shown that this technique does not always provide reliable results. Thermoluminescence dating of the vessels would also be possible, but would be a destructive process. The rest of the pottery should be able to be dated according by relating to the typological and cultural schemes that already exist.

Characterisation

No prehistoric pottery from the region has been subject to petrological or geochemical analysis and this could provide information as to the source of the clay and inclusions in the pottery. This could provide insights into whether pottery production was geared around local production or the importation of vessels or materials from further a field.

Function

Insights into the function of the various vessels will be possible through the study of vessel form and size and the presence and position of use traces on their surfaces. The other way of assessing vessel function is to examine the organic residues surviving on and in the pot surfaces. As the sherds were deliberately left unwashed they could still be analysed for chemical residues. Residue analysis is, however, a slightly destructive process as small amounts of the pot surface (internal and external) are required to undertake the analysis.

2.3 Integration of Study with Other Research

The study of this assemblage could be enhanced through comparison with the dates, styles and circumstances of discard with Neolithic assemblages from the nearby sites of Cheviot Quarry (Waddington 2000; Johnson and Waddington in press), Thirlings (Miket 1987) and elsewhere (e.g. Harding 1981; Miket 1976; 1981; 1985; Waddington 1996).

3. ARCHIVE REQUIREMENTS

3.1. Storage and Curation

The pottery is currently wrapped in acid-free tissue paper and then wrapped I bubble wrap which is itself contained in a sealed and labelled plastic bag. Each sherd is individually bagged and those sherds from the same context all bagged again in a context specific larger bag. These bags are stored in a sturdy plastic storage box with bags of sherds separated by further layers of bubble wrap.

3.2. Retention and Discard Policy

It is recommended that all of this collection is kept for future study.

4. REFERENCES

5.

Harding, A. 1981. Excavations in the prehistoric ritual complex near Milfield, Northumberland. *Proceedings of the Prehistoric Society* 46: 87-135.

HBMC 1991. Management of Archaeological Reports. English Heritage.

Herne, A. 1988. A time and place for the Grimston Bowl. In J.C. Barrett and I.A. Kinnes (ed.) *The Archaeology of Context in the Neolithic and Bronze Age: Recent Trends.* Sheffield, Department of Archaeology and Prehistory: 9-29.

Miket, R. 1976. The evidence for Neolithic activity in the Milfield Basin, Northumberland. In C.B. Burgess and R. Miket (ed.) *Settlement and Economy in the Third and Second Millenia BC*. Oxford, British Archaeological Reports: 113-142.

Miket, R. 1981. Pit Alignments in the Milfield Basin, and the Excavation of Ewart 1. *Proceedings of the Prehistoric Society* 47: 137-146.

Miket, R. 1985. Ritual Enclosures at Whitton Hill, Northumberland. *Proceedings of the Prehistoric Society* 51: 137-148.

Needham, S. 2005. Transforming Beaker culture in North-West Europe; processes of fusion and fission. *Proceedings of the Prehistoric Society* 71: 171-217.

Piggott, S. 1954. Neolithic Cultures of the British Isles. Cambridge University Press.

Waddington, C. 1996. The 1995 Excavation on the Coupland Enclosure and Associated 'Droveway' in the Milfield Plain, Northumberland. *Universities of Durham and Newcastle Upon Tyne Archaeological Reports for 1995* 19: 9-15.

Waddington, C. 2000. Neolithic pottery from Woodbridge Farm, The Old Airfield, Milfield. *Archaeologia Aeliana* 5th series 28: 1-9.

Appendix VII

Lanton Anglo-Saxon Pottery Assessment

Alan Vince

The section headings in the following assessment report refer to those in the *Management of Archaeological Projects* (HBMC 1991), Appendix 4.

1. FACTUAL DATA

1.1. **Quantity**

Sixty three sherds of pottery were identified as being of Anglo-Saxon date. It is possible that some earlier, prehistoric, sherds are present but certainly all of the sherds large enough for the shape and size of the vessel to be determined were consistent with this identification.

The sherds come from no more than 40 vessels, perhaps considerably less. However, since none of the material was washed and was all unmarked it was not possible at this stage to compare sherds from different contexts to see if they joined.

The pottery weighed in total 791 gm, giving an average sherd weight of 12.55 gm, which is quite large for collections of this date.

1.2. **Provenance**

Table 1 lists the context of the material. Almost all the sherds come from the backfill of sunken-featured buildings and range between one and 13 vessels represented in each context. The only other sherds are from the fill of a pit in the area of the Anglo-Saxon buildings, 51 and from the fill of a post hole in Post-Built Building 1. However, the sherd from pit 51 has lost its external surface and only weighs 6gm and so its identification must be taken as tentative and that from the posthole only weighs 3gm.

Table 9

context group	Context	Sum of Nosh	Sum of NoV	Sum of Weight
Pit 051	051	1	1	6
Post-Built Building 1	"POST BUILT BLDG 1"	1	1	3
Sunken Featured building 1	015	6	5	96
Sunken Featured building 2	017	5	3	27
Sunken Featured building 3	019	2	2	49
	1021	22	3	389
Sunken Featured building 4	063	9	8	82
Sunken Featured building 5	167	4	4	54
Sunken Featured building 6	281	13	13	85
Grand Total		63	40	791

1.3. Dating

One vessel is represented by a complete profile, and rims from at most seven other vessels were found. In addition, three stamped body sherds were present. All of these featured sherds are consistent with an early Anglo-Saxon date.

The three stamped body sherds come from the same context, the fill of sunken featured building 6, and bear a cross in a circle stamp combined with burnished lines. Dr J N L Myres was of the opinion that stamps could occur on decorated vessels at any time between the mid 5th and the mid 7th centuries but that there peak of popularity was in the mid to late 6th century (Myres 1969, 45). The profile is of a crude bowl, of the type termed "accessory vessels" by Myres, which were clearly used for cooking. These vessels occur on domestic settlements throughout the early Anglo-Saxon period but closelydated examples tend to be found in later 6th and 7th-century contexts. This is almost certainly due to the increase in inhumation burial at that time and the use of these vessels as grave goods, presumably symbolising food for the deceased. The rims are mainly simple rounded forms, sometimes with an external bead. This form is found throughout the early Anglo-Saxon period and was replaced by the everted rim, often with a thickened neck (reflecting where the rim has been added to the inside of the last coil of the body). These everted types occur late in the early Anglo-Saxon period and are current in the succeeding Mid-Saxon period. Sherds from the body indicate that most come either from simple bowls or from jars with a globular body where the neck profile flows from the shoulder to the rim without a sharp change of angle. This form is not closely dated and probably occurs throughout the early Anglo-Saxon period. Indeed, some of the earlier Mid Saxon vessels from Lundenwic have a similar profile, indicating that it continued in use into the 7th century (e.g. Vince 1990, Figs 50-51).

In summary, the internal dating evidence is consistent with an occupation at any date between the later 5th and the early 7th centuries but is probably more in favour of a mid to late 6th century date.

1.4. Contamination

The area of early Anglo-Saxon settlement is not disturbed by later features and there is no reason to suppose that there is any contamination by later material.

1.5. **Residuality**

The area of early Anglo-Saxon settlement was also occupied in the prehistoric period and there is a strong possibility of odd sherds of prehistoric date being present within the fills of the sunken featured buildings. However, if so, these would only be featureless body sherds.

1.6. Range and variety

Table 2 lists the identifiable vessel forms present in the collection. Three vessel forms were identified: the bowl, with a rounded or flattened rounded base, straight sides and rounded rim; the jar, with a globular body, rounded neck and rounded rim and a large jar, represented by a single sherd from the fill of sunken featured building 3 whose large size is indicated by the curvature of the sherd and its thickness. One of the bowls was produced using the standard coiling technique but because of the thinness of the body extra clay was added both inside and outside. This indicates a fairly low level of competence or that the purpose for which the pot was made did not require attention to such details.

Table 10

Form	context group	Sum of Nosh	Sum of NoV	Sum of Weight
BOWL	Sunken Featured building 1	2	2	51
	Sunken Featured building 3	22	3	389
	Sunken Featured building 4	1	1	7
	Sunken Featured building 5	1	1	3
	Sunken Featured building 6	2	2	30
JAR		1	1	6
	Post-Built Building 1	1	1	3
	Sunken Featured building 1	3	2	44
	Sunken Featured building 2	3	1	14
	Sunken Featured building 4	4	3	39
	Sunken Featured building 5	1	1	9
JAR/BOWL	Sunken Featured building 1	1	1	1
	Sunken Featured building 2	2	2	13
	Sunken Featured building 3	1	1	11
	Sunken Featured building 4	4	4	36
	Sunken Featured building 5	2	2	42
	Sunken Featured building 6	11	11	55
LARGE JAR	Sunken Featured building 3	1	1	38
Grand Total		63	40	791

1.7. **Condition**

Two of the bowl sherds and one jar showed fresh breaks and this indicates the friable nature of the pottery. One bowl sherd and two jars had lost their external surfaces, either through spalling during use or through weathering (frost damage). None was washed, so that it might be possible to carry out organic chemical analysis of the vessels and perhaps C14 dating of the organic deposits on the interior and exterior of the pot. However, this does limit any attempt to determine the frequency of traces of use, such as sooting and burnt food. Such traces can be used to determine the details of use, such as whether vessels were sat in embers or at the edge of a fire and whether they were burnt dry or whether food stuck to the base through not being stirred.

Despite this, black deposits were noted on the interior of three vessels, all identified as jars, and sooting was noted on the exterior of six vessels, two of which were bowls and the others jars.

1.8. Primary sources & documentation

There are no primary sources or documentation which might enhance the study of this collection.

1.9. *Means of collecting the data*

This assessment is made from a study of all of the sherds, recording the sherd count, number of vessels, weight, use and condition. Any decoration was noted.

2. STATEMENT OF POTENTIAL

2.1. The value of the data

The Lanton Quarry material is the first sizeable collection of early Anglo-Saxon pottery from any site north of the Tees. It is therefore important to document the material and make that data available to others. The site is also likely to have been contemporary to the central place of Yeavering which is situated within sight of the quarry. The relative abundant of pottery from the quarry site contrasts with the very low quantity of pottery found by Hope-Taylor at Yeavering (Hope-Taylor 1977) and therefore helps us to understand that site better. It indicates that Yeavering's relative lack of pottery is not due to the inability or unwillingness of the local population to use pottery but rather a function of the differences in activity being carried out at the two sites and probably also to differences in taphonomy. It is possible, for example, that refuse disposal zones await discovery at Yeavering.

2.2. Aims of research

Given the low quantity of other material of this date from the north-east of England the pottery should be documented thoroughly by production of an illustrated catalogue. Three aspects of the pottery would then be worthy of further study:

2.3. Dating and cultural associations.

The pottery, together with the structural details of the post-built and sunken-featured building and the loom weights, provides evidence for the date and cultural contexts of the early Anglo-Saxon settlement at Lanton Quarry. The date of the pottery can partly be determined by the sort of typological arguments given above, but based on a more detailed examination of each vessel. It might also be possible to establish the date of the vessels through AMS dating of the carbonised food and soot deposits found on the vessels, since these are intimately associated with the pottery vessels, unlike charcoal which might be affected by residuality or intrusion. Thermo luminescent dating of the vessels would also be possible, but would be a destructive process and might be better carried out on the loom weights.

The stamped sherds should be entered into the Corpus of Anglo-Saxon Pottery Stamps. However, the stamp design is too common for any hope of being able to establish die duplicates.

2.4. Characterisation.

Petrological and geochemical analysis has been carried out on a small number of vessels of early to mid Anglo-Saxon date from sites north of the Tees. These consist of: Ratho, to the south of Edinburgh, which produced a sunken-featured building whose fill included pottery and loom weights. C14 dating of the fill indicated a late 6th or early 7th century date for the primary fill; Jarrow, where the pottery is probably contemporary with the Mid Saxon monastery and Arbeia (South Shields) where a single sherd from a stamp-decorated vessel was present. At all three sites, the vessels were made from clay in which Millstone Grit sandstone was the probable source of quartz grains whilst at Ratho the fired clay contained volcanic rock inclusions which are consistent with a local source. Examination of chipped edges of the Lanton quarry sherds suggests that they have a different fabric containing sub-rounded fragments of igneous rocks, quite possibly of local origin. Therefore, both the quantity of pottery and its source are at odds with previously-known evidence. A sample of the Lanton Quarry pottery should therefore be analysed to establish its petrological and geochemical characteristics. Ideally, if a single

source is present at least six samples would be taken in order establish the mean and range values for inclusion types and elements present. There is no evidence from the sherds examined that there is more than one fabric, but given the lack of possibilities for stereomicroscope study (because of the soil coating) it would be prudent to budget on more samples. Assuming that only vessels with sherds more than 10gm were sampled, there are only 14 vessels which could be studied: 3 from SFB 1; 5 from SFB 3; 3 from SFB 4; 2 from SFB 5; and 1 from SFB 6.

2.5. Function.

There are two potential methods of establishing the function of pottery vessels. The first is to study the shape and size of the vessels and the presence and position of use traces on their surfaces and the second is to use organic chemical analysis. Experience has shown that organic chemicals associated with the use of vessels can occur in samples where there is no visual sign of use, since they are preserved within the pores of the pot itself or bound to clay minerals within the fabric of the vessel. However, since the sherds have been left unwashed to enable organic chemical analysis, it is not present to carry out both analyses at the same time. It is suggested that one way through this impasse would be to select samples from each recognised vessel and to remove these from the collection and then to carefully wash, dry and mark the remaining sherds, which could then be studied in the traditional manner.

2.6. Integration of studies with other materials

There is a possibility of enhancing the study of the pottery through analysis of the fired (and unfired) clay. Samples of the fired and unfired clay loom weights should be taken for petrological and geochemical analysis to provide a local reference point with which to compare samples of the pottery.

3. ARCHIVE REQUIREMENTS

3.1. Storage requirements

The pottery is at present wrapped in tissue paper but present in plastic bags, with the potential for damage during transport. It would be better for the sherds to be packed in plastic Stewart boxes, within their plastic bags, with bubble wrap or similar material used to separate the bags. Given the lack of pottery of this period locally, those vessels which could be reconstructed and displayed should be restored after an assessment by a professional conservator.

3.2. Retention and discard policy

It is recommended that all of this collection is kept for future study.

4. REFERENCES

HBMC (1991) Management of Archaeological Reports. English Heritage Hope-Taylor, B (1977) Yeavering. An Anglo-British centre of early Northumbria. Myres, J N L (1969) Anglo-Saxon Pottery and the Settlement of England. Oxford, Oxford University Press

Vince, A G (1990) Saxon London: an archaeological investigation. B A Sea

Table 3														
DN cont		ntext I	REFNO	Action	cname	Form	.Description	Part	Nosh	NoV	Weight	ASW	Condition	Use
grou 1 SFB		4	42	DR	ESAX	JAR	SHL= 015 40	R	1	1	18	18.00		SOOTED EXT
1 SFB	015	4	40	DR	ESAX	JAR	SHL= 015 42	BS	1	0	17			1.201
2 SFB	1 015	3	39	DR	ESAX	BOWL		R	1	1	26	17.00 26.00		
0 SFB	015		37		ESAX	JAR		BS	1	1	9			
0 SFB	1 015	3	38		ESAX	BOWL		BS	1	1	25	9.00		
0 SFB	1 015	. 4	41		ESAX	JAR/BOWL		BS	1	1	1	25.00		
												1.00		
0 SFB	017	9	9		ESAX	JAR/BOWL	CLAY ADDED INT/EXT	BS	1	1	7	7.00	FRESH BREAK	
0 SFB	017	4	48		ESAX	JAR/BOWL	1111/1221	BS	1	1	6			
0 SFB	017	4	49		ESAX	JAR	SHL=017 50 =017 51	BS	1	1	4	6.00 4.00	FRESH BREAK	SOOTED EXT
0 SFB	017	5	50		ESAX	JAR	SHL=017 49	BS	1	0	6		FRESH	
0 SFB	2 017	5	51		ESAX	JAR	=017 51 SHL=017 49	BS	1	0	4	6.00	BREAK FRESH	
0 SFB	3 019		58		ESAX	LARGE	=017 50	BS	1	1	38	4.00	BREAK	
						JAR						38.00		
0 SFB	019	5	59		ESAX	JAR/BOWL		BS	1	1	11	11.00		
0	051	1	175		ESAX	JAR		BS	1	1	6	6.00	LOST EXT	BLACK DEP INT
	t-Built POS ding 1 BUI BLI		104		ESAX	JAR		BS	1	1	3	6.003.00	SURFACE LOST EXT SURFACE	BLACK DEP INT

DN	context	Context	REFNO	Action	cname	Form	.Description	Part	Nosh	NoV	Weight	ASW	Condition	Use
0	group SFB 4	063	10		ESAX	JAR/BOWL		BS	1	1	13	13.00	LOST SURFACE INT	
3	SFB 4	063	47	DR;TS;ICPS	ESAX	JAR	ROUNDED, BEADED RIM TO	R	1	1	22	22.00	1111	SOOTED EXT; BLACK
4	SFB 4	063	52	DR	ESAX	JAR	SHOULDER ROUNDED RIM	R	1	1	3	3.00		DEP INT
0	SFB 4	063	84		ESAX	JAR/BOWL	KIM	BS	1	1	16	16.00		SOOTED EXT
5	SFB 4	063	60	DR	ESAX	JAR		R	1	1	6	6.00		EXI
0	SFB 4	063	61		ESAX	JAR/BOWL		BS	1	1	1			
7	SFB 4	063	88	DR	ESAX	JAR		R	1	0	8	1.00		
6	SFB 4	063	91	DR	ESAX	BOWL		R	1	1	7	8.00		
0	SFB 4	063	90		ESAX	JAR/BOWL		BS	1	1	6	7.00		
0	SFB 5	167	89		ESAX	JAR		BS	1	1	9	6.00		SOOTED
0	SFB 5	167	120		ESAX	JAR/BOWL		BS	1	1	30	9.00	LOST A	EXT
0	SFB 5	167	126		ESAX	JAR/BOWL		BS	1	1	12	30.00	SURFACE FRESH	
8	SFB 6	281	135	DR	ESAX	JAR/BOWL	HOT CROSS BUN STAMP; 2 HORIZ	BS	1	1	5	12.00 5.00	BREAKS	
0	SFB 6	281	140		ESAX	JAR/BOWL	GROOVES	BS	1	1	3			
0	SFB 6	281	141		ESAX	JAR/BOWL		BS	1	1	3	3.00		

DN	context group	Context	REFNO	Action	cname	Form	.Description	Part	Nosh	NoV	Weight	ASW	Condition	Use
	group											3.00		
0	SFB 6	281	143		ESAX	JAR/BOWL		BS	1	1	5	F 00		
9	SFB 6	281	149	DR	ESAX	JAR/BOWL	HOT CROSS	BS	1	1	8	5.00	FRESH	
						,	BUN STAMP; 1 HORIZ GROOVE					8.00	BREAK	
0	SFB 6	281	151		ESAX	JAR/BOWL	OROGVE	BS	1	1	6		FRESH	
0	SFB 6	281	133		ESAX	BOWL	SHL=281 134	BS	1	1	25	6.00	BREAK FRESH	
U	31 D 0	201	133		ESAA	DOWL	311L-261 134	DS	1	1	23	25.00	BREAK	
0	SFB 6	281	136		ESAX	JAR/BOWL	SHL=281 139	BS	1	1	4	4.00	FRESH	
10	SFB 6	281	137	DR	ESAX	JAR/BOWL	HOT CROSS	BS	1	1	7	4.00	BREAK FRESH	
- 0						J-114, 2 8 2	BUN STAMP; 1 HORIZ GROOVE				·	7.00	BREAK	
0	SFB 6	281	134		ESAX	BOWL	SHL=281 133	BS	1	1	5		FRESH	
0	SFB 6	281	138		ESAX	JAR/BOWL		BS	1	1	7	5.00	BREAK	
O		201							1	1		7.00		
0	SFB 6	281	139		ESAX	JAR/BOWL	SHL=281 136	BS	1	1	2	2.00	FRESH BREAK	
0	SFB 6	281	150		ESAX	JAR/BOWL		BS	1	1	5	2.00	FRESH	
11	CED 2	1021	150/1	DD	ECAN	DOW/I		D DC	2	1	F.	5.00	BREAK FRESH	COOTED
11	SFB 3	1021	152/A	DR	ESAX	BOWL		R;BS	3	1	56	18.67	BREAKS	SOOTED EXT
12	SFB 3	1021	152/B	DR;TS;ICPS	ESAX	BOWL	CLAY ADDED	PROF	18	1	323	17.94	SOIL RETAINED	SOOTED EXT
							INT/EXT						WITHIN LARGE	
													FRAG	
0	SFB 3	1021	152/C		ESAX	BOWL		BS	1	1	10	10.00	LOST EXT SURFACE	

DN	context	Context	REFNO	Action	cname	Form	.Description	Part	Nosh	NoV	Weight	ASW	Condition	Use
0	group SFB 5	167	77/1		ESAX	BOWL		BS	1	1	3	3.00		

Appendix VIII

Lanton Anglo-Saxon Fired and Unfired Clay Objects Assessment

Alan Vince and Kate Steane

The section headings in the following assessment report refer to those in the *Management of Archaeological Projects* (HBMC 1991), Appendix 4.

1. FACTUAL DATA

1.1. **Quantity**

Two hundred and fourteen fragments of fired and unfired clay were recovered from early Anglo-Saxon deposits at Lanton Quarry. These probably represent no more than 151 objects and quite likely considerably fewer. The material weighs in total 6.703 Kg giving and average fragment weight of 53 gm.

1.2. **Provenance**

Table 1 lists the context of the material. It can be seen that far and away the largest quantity comes from the fill of a single sunken-featured building, SFB4. This material is therefore likely to represent the weights from a single warp-weighted loom.

Table 11

context group	Sum of Nosh	Sum of NoV	Sum of Weight	Average of ASW
Post-Built Building 4				
	1	1	36	36
Sunken Featured				
building 1	3	3	148	49
Sunken Featured				
building 3	1	1	73	73
Sunken Featured				
building 4	187	124	5,891	54
Sunken Featured				
building 6	21	21	525	55
Sunken Featured				
building 7	1	1	30	30
Grand Total				
	214	151	6,703	53

All of the diagnostic fragments come from annular loom weights, the earliest of the three loom weight types found in Anglo-Saxon England. Roman and earlier loom weights are of a completely different, triangular form (Wheeler 1935). The transition from the annular to the bun-shaped form seems to have taken place before the occupation of mid-Saxon settlements such as Lundenwic had begun and therefore a broad date range of mid/late 5th to early 7th centuries can be assigned to the material.

There is no possibility of contamination and there is no possibility of any of these weights being of pre-Anglo-Saxon date. It is nevertheless possible that the smaller collections (i.e. all except those from SFB4) were not used during the occupation of these structures but were incorporated into refuse used to backfill the features some time after

they ceased to be used. Nevertheless, the dating of the form clearly makes it impossible for them to be substantially earlier.

1.4. Range and variety

Table 2 lists the identifiable material present in the collection. From this, it is clear that all of the features produced annual loomweights and that there is no evidence for the use of daub or for the use of clay as hearth foundations, two other common uses for clay on early Anglo-Saxon settlement sites. The weights were clearly meant to be symmetrical around their widest point but despite this it is almost always possible to recognise a "top" and a "bottom". This must reflect the method of manufacture. When in use, the weights would have had a group of warp threads tied to them and would have hung on their "sides", like curtain rings. All of the weights used in one loom should have been roughly similar in size and weight in order to give an even tension to the warp. Therefore, the presence of one weight which was of a noticeably larger size, from SFB6, indicates that this weight, at least, comes from a second loom.

Table 12

context group	Description	Sum of Nosh	Sum of NoV	Sum of Weight	Average of ASW
Post-Built Building 4 Post-Built	ANNULAR LOOMWEIGHT, SMOOTH TOP, PITTED BOTTOM	1	1	36	36
Building 4 Total		1	1	36	36
Sunken Featured building 1	ANNULAR LOOMWEIGHT, CURVED SURFACE, NO MEASUREMENTS ANNULAR LOOMWEIGHT,	1	1	28	28
	SMOOTH TOP, MOSTLY MISSING BOTTOM ANNULAR LOOMWEIGHT,	1	1	63	63
Sunken	SMOOTH TOP, PITTED BOTTOM PART OF ANNUAL	1	1	57	57
Featured building 3	LOOMWEIGHT ABOUT 105 DIA WITH HOLE AROUND 30 ACROSS; DIAGONAL GROOVE 8 BY 25	1	1	73	73
Sunken Featured building 4	ANNULAR LOOMWEIGHT	3	3	257	86
	ANNULAR LOOMWEIGHT FRAG, ANNULAR LOOMWEIGHT FRAG,	1	1	33	33
	NO MEASUREMENTS ANNULAR LOOMWEIGHT FRAG,	2	2	116	58
	NO THICKNESS ANNULAR LOOMWEIGHT	1	1	61	61
	FRAGS; 2 SURFACES, NO MEASUREMENTS ANNULAR LOOMWEIGHT, AT	12	12	34	3

Lanton Quarry

context group	Description	Sum of Nosh	Sum of NoV	Sum of Weight	Average of ASW
	LEAST ONE SURFACE, NO MEASUREMENTS	24	24	665	26
	ANNULAR LOOMWEIGHT, IRREGULAR BUT SMOOTH SURFACE, NO MEASUREMENTS ANNULAR LOOMWEIGHT,	1	1	55	55
	IRREGULAR TOP AND BOTTOM ANNULAR LOOMWEIGHT,	1	1	57	57
	IRREGULAR TOP AND PITTED BOTTOM	2	2	147	74
	ANNULAR LOOMWEIGHT, NO CLEAR SURFACES ANNULAR LOOMWEIGHT, NO	2	1	111	56
	MEASUREMENTS ANNULAR LOOMWEIGHT,	13	1	82	6
	PITTED BASE FRAG	3	1	28	9
	ANNULAR LOOMWEIGHT, PITTED SURFACE, NO TOP ANNULAR LOOMWEIGHT,	1	1	47	47
	ROUGH SURFACES ANNULAR LOOMWEIGHT,	2	2	155	78
	ROUGH TOP AND BOTTOM	1	1	165	165
	ANNULAR LOOMWEIGHT, SMOOTH SURFACE	1	1	69	69
	ANNULAR LOOMWEIGHT, SMOOTH SURFACE, NO MEASUREMENTS	5	4	112	26
	ANNULAR LOOMWEIGHT, SMOOTH TOP AND BOTTOM ANNULAR LOOMWEIGHT,	1	1	110	110
	SMOOTH TOP AND POCKED BOTTOM	2	2	233	117
	ANNULAR LOOMWEIGHT, SMOOTH TOP, PITTED BOTTOM ANNULAR LOOMWEIGHT,	1	1	64	64
	VERTICAL GROOVE ON TOP, 20 FROM INNER EDGE; SMOOTH TOP, PITTED BOTTOM	1	1	43	43
	ANNULAR LOOMWEIGHT; IRREGULAR TOP, POCKED UNDERNEATH ANNULAR LOOMWEIGHT; NO	5	1	117	23
	MEASUREMENTS	8	8	230	29
	ANNULAR LOOMWEIGHT; POCKED TOP AND BASE	1	1	112	112
	ANNULAR LOOMWEIGHT; POCKED TOP, BASE LOST SURFACE	1	1	121	121

Lanton Quarry

context group	Description	Sum of Nosh	Sum of NoV	Sum of Weight	Average of ASW
	ANNULAR LOOMWEIGHT; POCKED TOP, LOST BASE AND INNER EDGE, LIMITED	1	1	25	25
	MEASUREMENTS ANNULAR LOOMWEIGHT; SMOOTH TOP AND BOTTOM	3	2	214	77
	ANNULAR LOOMWEIGHT;	3		217	7 7
	SMOOTH TOP WITH GROOVE, POCKED BASE	1	1	114	114
	ANNULAR LOOMWEIGHT; SMOOTH TOP, BASE LOST SURFACE	15	2	396	66
	ANNULAR LOOMWEIGHT; SMOOTH TOP, GRASS/STRAW MARKS UNDERNEATH	7	2	303	43
	ANNULAR LOOMWEIGHT; SMOOTH TOP, LOST BASE AND OUTER EDGE, LIMITED	1	1	37	37
	MEASUREMENTS ANNULAR LOOMWEIGHT; SMOOTH TOP, POCKED BOTTOM	1	1	57	57
	ANNULAR LOOMWEIGHT; SMOOTH TOP, POCKED UNDERNEATH	11	4	798	63
	ANNULAR LOOMWEIGHT; SMOOTH TOP, POSS LOST BASE	8	1	129	16
	ANNULAR LOOMWEIGHT; SMOOTH TOP, ROUGH UNDERNEATH	5	1	78	16
	AT LEAST ONE ANNULAR LOOMWEIGHT; NO MEASUREMENTS, ALL FRAGS HAVE SURFACES	7	7	62	9
	FRAGS, NO MEASUREMENTS				
	DOCC ANINHHI AD LOOMWELCHT	4	1	22	6
	POSS ANNULAR LOOMWEIGHT FRAG, NO MEASUREMENTS POSS ANNULAR LOOMWEIGHT	1	1	46	46
	FRAGS, MAYBE 110/120 DIA? NO OTHER MEASUREMENTS	3	1	110	37
	POSS ANNULAR LOOMWEIGHT FRAGS, NO MEASUREMENTS	10	10	83	8
	POSS ANNULAR LOOMWEIGHT FRAGS, SMOOTH SURFACE, NO MEASUREMENTS	3	3	17	6
	POSS SAME LOOMWEIGHT AS 63/A BUT NO JOINS; NO	3	2	70	23

context	Description	Sum	Sum	Sum	Average
group		of	of	of	of ASW
		Nosh	NoV	Weight	
	MEASUREMENTS				
	PROB ANNULAR LOOMWEIGHT				
	FRAGS, NO SURFACES, NO	8	8	106	13
	MEASUREMENTS				
Sunken	ANNULAR LOOMWEIGHT,				
Featured	SMOOTH TOP, BOTTOM	1	1	51	51
building 6	MISSING				
O	ANNULAR LOOMWEIGHT,				
	SMOOTH TOP, PITTED BOTTOM	1	1	91	91
	FRAGS WITH A CURVED				
	SURFACE	18	18	325	18
	VERY LARGE ANNULAR				
	LOOMWEIGHT, SMOOTH TOP	1	1	58	58
	WITH GOUGED HOLE 8 DIA				
Sunken	ROUNDED SURFACE, NO				
Featured	MEASUREMENTS	1	1	30	30
building 7	1,121,10,011,121,121	-	-	00	
Grand Total					
Grand Total		214	151	6,703	53
		414	131	0,703	55

1.5. *Condition*

The material is extremely friable and has not been cleaned, so is covered with sandy soil. Some of the pieces have a blue-grey colour, suggesting that they are completely unfired. There is a debate amongst specialists about whether loom weights were intended to be fired, to give them added strength and to minimise the dust which they would otherwise generate in use, or whether they were used in an un-burnt state and only occasionally became fired due to a conflagration. Traces of use were sought, such as wear which might be expected to occur where the warp threads were attached. No such evidence was observed. This is consistent, however, with results from the study of other collections and it seems likely that in normal use no such wear would have occurred. Similarly, there was no clear evidence for decoration or personal identification marks, both of which have been claimed at other sites.

1.6. Primary sources & documentation

There are no primary sources or documentation which might enhance the study of this collection.

1.7. Means of collecting the data

This assessment is made from a study of all of the fired and unfired clay samples from Anglo-Saxon contexts, recording the fragment count, number of vessels, weight, use and condition. Any decoration was noted.

2. STATEMENT OF POTENTIAL

2.1 Value of the data

The fired and unfired clay provides clear evidence for the use of the warp-weighted loom at Lanton Quarry, including at least two separate looms. Anglo-Saxon loom weights are uncommon in the north-east of England and these examples are certainly important evidence for early textile production in the region. They are also worthy of conservation and display.

The precise form of the weights might be an indicator of date and cultural affinities and therefore all examples which are complete enough to be drawn should be drawn. Although there are over 150 individually recorded pieces of weight it is likely that several of these from SFB4 will actually reconstruct, reducing the number of drawings considerably. Only obvious cross-fits between bags were sought and recorded during the assessment and it may be that reconstruction and illustration should take place alongside the conservation procedure.

The other importance of the collection is that it provides information on the clay resources available to the inhabitants of the Lanton Quarry site. The site itself sits on gravel and sand and the clay used to make the loom weights must have been collected elsewhere. However, it is likely that suitable clays could be found within a short distance from the site. Analysis of the clay is useful for two reasons. Firstly, it provides a base with which to compare the contemporary pottery. This should answer questions such as whether the pottery was locally made or imported to the site and if locally made whether it was prepared in the same way as that used for the loom weights. Secondly, a detailed study of the material from the different structures using thin section and chemical analysis would reveal whether all came from the same clay exposure. If not, then this would be a means of determining the relationship between the various structures, either in terms of the taphonomy of their backfills or their date or social relationships of their users.

2.2 Integration of studies with other materials

The loom weights should be studied in conjunction with the pottery since they may be made from the same raw materials.

3. ARCHIVE REQUIREMENTS

3.1. Storage requirements

The fired and unfired clay is at present wrapped in tissue paper but present in plastic bags, with the potential for damage during transport. It would be better for the sherds to be packed in plastic Stewart boxes, within their plastic bags, with bubble wrap or similar material used to separate the bags. Given the lack of loom weights of this period locally and the potential for display, those objects which could be reconstructed and displayed should be restored after an assessment by a professional conservator.

3.2. Retention and discard policy

It is recommended that all of this collection is kept for future study.

3. REFERENCES

HBMC (1991) Management of Archaeological Reports. English Heritage Wheeler, R E M (1935) London and the Saxons. London Museum Catalogue 6

71 1 1	4
Table	1

Context	Description	Part	Nosh	NoV	Weight	ASW	Condition	Use
015	ANNULAR LOOMWEIGHT, SMOOTH TOP, PITTED BOTTOM	PART	1	1	57	57		
015	ANNULAR LOOMWEIGHT, CURVED SURFACE, NO MEASUREMENTS	PART	1	1	28	28		
015	ANNULAR LOOMWEIGHT, SMOOTH TOP,	PART	1	1	63	63		
063	MOSTLY MISSING BOTTOM ANNULAR LOOMWEIGHT; SMOOTH TOP,	PART	3	1	127	42		
063	GRASS/STRAW MARKS UNDERNEATH ANNULAR LOOMWEIGHT	PART	1	1	29	29		
063	ANNULAR LOOMWEIGHT; SMOOTH TOP, POCKED UNDERNEATH	PART	1	1	70	70	SOME LOSS OF SURFACE	
063	POSS ANNULAR LOOMWEIGHT FRAGS, MAYBE 110/120 DIA? NO OTHER	PART	3	1	110	36	UNDERFIRED	
063	MEASUREMENTS ANNULAR LOOMWEIGHT, NO CLEAR	PART	2	1	111	55.5	UNDERFIRED	
003	SURFACES	PAKI	2	1	111	33.3	UNDERFIRED	
063	ANNULAR LOOMWEIGHT; POCKED TOP, BASE LOST SURFACE	PART	1	1	121	121	TROWEL DAMAGE	
063	ANNULAR LOOMWEIGHT FRAG, NO MEASUREMENTS	PART	1	1	53	53		
063	ANNULAR LOOMWEIGHT; POCKED TOP AND BASE	PART	1	1	112	112		
063	ANNULAR LOOMWEIGHT; SMOOTH TOP,	PART	1	1	67	67		
063	POCKED UNDERNEATH ANNULAR LOOMWEIGHT; SMOOTH TOP,	PART	2	1	59	29.5		
063	POCKED UNDERNEATH ANNULAR LOOMWEIGHT; SMOOTH TOP WITH GROOVE, POCKED BASE	PART	1	1	114	114		

Context	Description	Part	Nosh	NoV	Weight	ASW	Condition	Use
063	ANNULAR LOOMWEIGHT; SMOOTH TOP,	PART	4	1	176	44		
	GRASS/STRAW MARKS UNDERNEATH							
063	POSS ANNULAR LOOMWEIGHT FRAG, NO	FRAG	1	1	46	46		
	MEASUREMENTS							
063	ANNULAR LOOMWEIGHT FRAG	PART	1	1	33	33		
063	ANNULAR LOOMWEIGHT; SMOOTH TOP,	PART	5	1	78	15.6		
	ROUGH UNDERNEATH							
063	ANNULAR LOOMWEIGHT; SMOOTH TOP,	WHOLE	7	1	602	86	FRESH BREAKS; 7 + MANY TINY	
	POCKED UNDERNEATH						FRAGS AND DUST	
063	ANNULAR LOOMWEIGHT; SMOOTH TOP	PART	2	1	122	61		
	AND BOTTOM							
063	ANNULAR LOOMWEIGHT; IRREGULAR	PART	5	1	117	23.4		
	TOP, POCKED UNDERNEATH	D. 1 D. H.						
063	ANNULAR LOOMWEIGHT, IRREGULAR	PART	1	1	78	78		
0.42	TOP AND PITTED BOTTOM	DAD#	4	4	4.0	40		
063	ANNULAR LOOMWEIGHT, VERTICAL	PART	1	1	43	43		
	GROOVE ON TOP, 20 FROM INNER EDGE;							
0.62	SMOOTH TOP, PITTED BOTTOM	DADT	1	1	101	101		
063	ANNULAR LOOMWEIGHT, ROUGH	PART	1	1	101	101		
063	SURFACES ANNULAR LOOMWEIGHT, ROUGH	PART	1	1	54	54		
003	SURFACES	PAKI	1	1	34	34		
063	ANNULAR LOOMWEIGHT, AT LEAST ONE	FRAGS	8	8	169	21		
003	SURFACE, NO MEASUREMENTS	110103	O	O	107	21		
063	ANNULAR LOOMWEIGHT, AT LEAST ONE	PART	16	16	496	31		
003	SURFACE, NO MEASUREMENTS	1 111(1	10	10	170	31		
063	ANNULAR LOOMWEIGHT, PITTED	PART	1	1	47	47		
000	SURFACE, NO TOP	1 11111	1	1	• /	• /		
063	ANNULAR LOOMWEIGHT; SMOOTH TOP,	PART	2	1	239	119.5		
300			_	1		- 17.0		

Context	Description	Part	Nosh	NoV	Weight	ASW	Condition	Use
	BASE LOST SURFACE							
063	ANNULAR LOOMWEIGHT, SMOOTH	PART	1	1	69	69		
	SURFACE							
063	POSS SAME LOOMWEIGHT AS 63/A BUT NO	PART	3	2	70	23	UNDERFIRED	
	JOINS; NO MEASUREMENTS							
063	ANNULAR LOOMWEIGHT, SMOOTH	PART	2	1	18	9		
	SURFACE, NO MEASUREMENTS							
063	ANNULAR LOOMWEIGHT, SMOOTH TOP,	PART	1	1	64	64		
	PITTED BOTTOM							
063	ANNULAR LOOMWEIGHT, IRREGULAR	PART	1	1	69	69		
	TOP AND PITTED BOTTOM							
063	ANNULAR LOOMWEIGHT, SMOOTH	PART	1	1	25	25		
	SURFACE, NO MEASUREMENTS							
063	ANNULAR LOOMWEIGHT, SMOOTH	PART	1	1	25	25		
	SURFACE, NO MEASUREMENTS							
063	ANNULAR LOOMWEIGHT, NO	FRAGS	13	1	82	6	LOST SURFACES;	
	MEASUREMENTS						FRAGMENTED; UNDERFIRED	
063	ANNULAR LOOMWEIGHT, PITTED BASE	PART	3	1	28	9		
	FRAG							
063	ANNULAR LOOMWEIGHT; NO	FRAGS	8	8	230	28.75	LOST SURFACES; UNDERFIRED	
	MEASUREMENTS							
063	ANNULAR LOOMWEIGHT	PART	1	1	148	148	LOST SURFACES	
063	ANNULAR LOOMWEIGHT, IRREGULAR	PART	1	1	57	57		
	TOP AND BOTTOM							
063	ANNULAR LOOMWEIGHT FRAGS; 2	FRAGS	12	12	34	3	FRAGMENTED: 12 + MANY	
	SURFACES, NO MEASUREMENTS						TINY BITS	
063	FRAGS, NO MEASUREMENTS	PART	4	1	22	5.5	UNDERFIRED	
063	ANNULAR LOOMWEIGHT; SMOOTH TOP	PART	1	1	92	92		
	AND BOTTOM							

Context	Description	Part	Nosh	NoV	Weight		Condition	Use
063	ANNULAR LOOMWEIGHT; SMOOTH TOP, POCKED BOTTOM	PART	1	1	57	57		
063	ANNULAR LOOMWEIGHT; SMOOTH TOP, BASE LOST SURFACE	PART	13	1	157	12	FRAGMENTED: 13 + MANY TINY BITS	
063	ANNULAR LOOMWEIGHT; SMOOTH TOP, LOST BASE AND OUTER EDGE, LIMITED	PART	1	1	37	37		
	MEASUREMENTS							
063	ANNULAR LOOMWEIGHT; POCKED TOP, LOST BASE AND INNER EDGE, LIMITED	PART	1	1	25	25	UNDERFIRED	
	MEASUREMENTS							
063	POSS ANNULAR LOOMWEIGHT FRAGS, SMOOTH SURFACE, NO MEASUREMENTS	FRAGS	3	3	17	6		
063	ANNULAR LOOMWEIGHT	PART	1	1	80	80	LOST SURFACES	
063	ANNULAR LOOMWEIGHT; SMOOTH TOP,	PART	8	1	129	16		
063	POSS LOST BASE ANNULAR LOOMWEIGHT FRAG, NO	FRAG	1	1	63	63		
	MEASUREMENTS	D 1 DH						
063	ANNULAR LOOMWEIGHT, SMOOTH TOP AND BOTTOM	PART	1	1	110	110		
063	ANNULAR LOOMWEIGHT, SMOOTH TOP	PART	1	1	103	103		
063	AND POCKED BOTTOM ANNULAR LOOMWEIGHT, ROUGH TOP	PART	1	1	165	165	LOST SURFACES	
003	AND BOTTOM	PARI	1	1	103	103	LOST SURFACES	
063	ANNULAR LOOMWEIGHT, SMOOTH TOP	PART	1	1	130	130		
063	AND POCKED BOTTOM ANNULAR LOOMWEIGHT, IRREGULAR	PART	1	1	55	55		
003	BUT SMOOTH SURFACE, NO	1 / 1111	1	1	33	33		
0.40	MEASUREMENTS	D 4 D/H		,				
063	ANNULAR LOOMWEIGHT, SMOOTH	PART	1	1	44	44		

Context	Description	Part	Nosh	NoV	Weight	ASW	Condition	Use
	SURFACE, NO MEASUREMENTS							
063	PROB ANNULAR LOOMWEIGHT FRAGS, NO	FRAGS	8	8	106	13.25	UNDERFIRED; FRAGMENTED	
	SURFACES, NO MEASUREMENTS							
063	ANNULAR LOOMWEIGHT FRAG, NO	FRAG	1	1	61	61	LOST SURFACES; UNDERFIRED	
	THICKNESS							
063	AT LEAST ONE ANNULAR LOOMWEIGHT;	FRAGS	7	7	62	9		
	NO MEASUREMENTS, ALL FRAGS HAVE							
	SURFACES							
063	POSS ANNULAR LOOMWEIGHT FRAGS, NO	FRAGS	10	10	83	8.3	UNDERFIRED; FRAGMENTED:	
	MEASUREMENTS						10 + MANY TINY	
083	ROUNDED SURFACE, NO MEASUREMENTS	FRAG	1	1	30	30		
281	FRAGS WITH A CURVED SURFACE	FRAGS	18	18	325	18		
281	ANNULAR LOOMWEIGHT, SMOOTH TOP,	PART	1	1	51	51		
	BOTTOM MISSING							
281	VERY LARGE ANNULAR LOOMWEIGHT,	PART	1	1	58	58		
	SMOOTH TOP WITH GOUGED HOLE 8 DIA							
281	ANNULAR LOOMWEIGHT, SMOOTH TOP,	PART	1	1	91	91		
	PITTED BOTTOM							
1021	PART OF ANNUAL LOOMWEIGHT ABOUT	PART	1	1	73	73	FRESH BREAK	
	105 DIA WITH HOLE AROUND 30 ACROSS;							
	DIAGONAL GROOVE 8 BY 25							
1130	ANNULAR LOOMWEIGHT, SMOOTH TOP,	PART	1	1	36	36		
	PITTED BOTTOM							

Appendix IX

Conservation assessment and X-radiography of material from Lanton Quarry

Jennifer Jones, Conservation Services, Dept of Archaeology, Durham University

1. Quantification and condition

- 1.1 Twenty one objects, comprising 6 pieces of slag/clinker, 4 pieces of glass, 9 pieces of iron and 2 unknowns, were received for examination and X-radiography. The non-metal material was all found to be stable when examined. The iron was found to be poorly preserved, with all pieces highly corroded, and several with spalling of the corrosion surface (eg 92Δ, 128Δ). X-radiography shows the ferrous object surfaces to be disfigured by iron corrosion warts and blisters.
- 1.2 Highly corroded metallic material is defined as either having both the form and the surface detail of the object obscured by corrosion, and/or having little or no metal remaining in its core.

2. X-Radiography

- 2.1 The objects were visually examined to assess their condition and stability, to determine the material from which they were made, and to look for surface and technological detail. The metal objects were sorted into groups of a similar density, which were X-rayed together. Three XR plates were used.
- 2.2 Details of the artefacts examined were entered into a database (attached) which includes the context and small finds number, an identification of the material and of the object, where possible, the condition of the object when examined, its XR plate number, and any technological or other observations.

3. Recommendations

- Iron objects 92 Δ , 93 Δ , 97 Δ , 111 Δ , 119 Δ , 127 Δ and 128 Δ require further investigative conservation to facilitate identification, and to resolve form and surface details.
- Objects 92 Δ , 97 Δ and 127 Δ also have areas of mineralised material on the surface, possibly of more than one type. These need defining and consolidating and identification, if possible.
- Soil in the perforations of glass beads 96Δ and 153Δ should be removed under magnification, to determine whether any trace of a stringing thread has survived.
- ♦ The slags require further examination and possible EDXRF analysis to determine the processes which formed them.
- Objects 94 Δ and 95 Δ , of an unknown material, need further investigation to identify them.

4. Storage

4.1 Some of the material has already been repacked to provide additional support for the objects. All the material needs repacking with suitable supportive materials for medium to long-term storage. The metals should be stored in an airtight container at a stable temperature and below 20% RH, to inhibit further corrosion. The RH should be controlled by active silica gel, which is regularly monitored and regenerated as necessary.

Table 1

Context	SF no	Material	Object	Condition	Quant	Observations	XR no
019	54	Slag	lumps	stable	2		5608
055	218	Glass	half bead	st	1	opaque green/white glass	none
063	92	Fe	hooked object	highly corr/stable	1	mineralised ?wood & ?textile	5607
063	93	Fe	?nail	highly corr/broken	2		5607
063	94	5	frag	stable	1	unknown material	5607
063	95	5	frag	stable	1	unknown material	5608
063	96	Glass	complete bead	stable	1	translucent green, opaque red, yellow, ?blk glass, chevron pattern, soil filled perforation	none
083	153	Glass	complete bead	stable	1	mid-green translucent glass with trailed opaque yellow/white decoration, soil filled perforation	none
121	111	Fe	?tag	highly corr & spalling	1		5607
167	75	Slag	lumps	st	2		5607
167	83	?Glass/slag	lump	stable	1		none
167	97	Fe	?knife +?	highly corr & spalling	2	joining pcs with mineralised materials ?x2	5608/9
167	118	Slag	lump	stable	1		5608
167	119	Fe	looped object	highly corr, spalling & broken	1		5607
167	127	Fe	knife	highly corr & stable	1	mineralised materials on tang ?and blade	5609
167	128	Fe	perforated frag	highly corr & spalling	1	part of 119Δ	5607
167	129	Clinker	lump	st	1		none

Appendix X

Assessment of Soil Samples from Lanton Quarry

Phil Clogg, Dept. of Archaeology, Durham University.

1. Introduction

1.1 This report details the geochemical analysis of soil samples from Lanton Quarry, Northumberland with the aim of assessing the potential of the soil to inform on anthropogenic activity across the site. Six areas, identified with some forms of building structures had undergone extensive soil sampling, with the sampling extending beyond the limits of the structures. The analysis was undertaken on a sub set of 75 samples from two areas associated with structures SFB2/3 and SFB4. The main aim of this investigation was to establish whether there was a significant difference in the levels of phosphorus between the outside and the inside of the building areas and its distribution pattern within the building area. Additional information on the character of the soil was gained from a consideration of the macro and micro nutrients within the deposits.

2. The Sample Set

2.1 Thirty samples were analysed from within the area of feature SFB 2 at 0.5 metre intervals. This would provide an indication as to any broad zones of activity. Ten samples from two transects across the length of the adjacent feature SFB 3 were analysed in order to provide a broad geochemical comparison of the deposits. Twelve samples from the outer edge of the sampled area SFB2/3 were analysed to identify whether there are significant differences between the interior and exterior of the feature deposits. A further eighteen samples from the interior and six samples from the exterior of area SFB4 were analysed to provide a further comparative data.

3. Analytical technique

3.1 Analysis was undertaken using energy dispersive X-ray fluorescence (EDXRF) on the <2 mm fraction. The samples were dried at 50 deg. C, ground to a fine powder and pelletised at a pressure of 15 tonnes. The total phosphorus concentration was measured using a Oxford Instruments ED2000 EDXRF spectrometer employing a silver anode X-ray tube running at 10 kV. The system was calibrated with a suit of 10 multi element soil standards. As the EDXRF system can undertake simultaneous analysis the concentrations of the elements sodium, magnesium, aluminium, silicon, sulphur, chlorine, potassium, calcium, titanium, manganese, and iron were also determined in order to provide additional information on the character of the sediments.

4. Results

- 4.1 The full analytical results are shown in table 1. In general the overall levels of phosphorus are high, perhaps reflecting a high level of anthropogenic activity across the site or a sustained period of activity. The concentration ranges for the major and minor elements are narrow suggesting little variation in soil type throughout the samples.
- 4.2 Initial appraisal of the results in terms of the aims of the assessment was undertaken by plotting the mean and standard deviation of the samples from each area set. The results are shown in figure 1. It can be seen that there is a significant difference in levels of phosphorus between the areas of SFB2/3 and SFB4 in general with the much higher values in and around SFB2/3. The highest values are found within the deposits within SFB 3 and there does appear to be a significant difference between SFB2 and SFB3. The samples from the exterior of theses features also show elevated phosphorus levels and this could be due to the spread of material from the interiors by past ploughing or the deposition of refuse along the outer edge of the features. It would be of interest in this context to establish the position of the entrance.
- 4.3 The phosphorus levels within feature SFB 4 are lower than SFB2 and 3 however they could still be considered as enhanced particularly in comparison to the analysis undertaken on the nearby site of Woodbridge. There is also a significant difference between the levels from the interior and exterior areas. It may be significant that the exterior samples were taken from the eastern end of the area rather than, as was the case with SFB2/3 from the north edge.
- 4.4 Figures 2 and 3 show the phosphorus distribution across each area, plotted as colour coded points and provides for a clear visual comparison of the distribution across the sampled areas. This indicates the differences in enhancement between SFB 2, 3 and 4 and the exterior areas and also makes clear the increased enhancement towards the eastern end of SFB 3 and also SFB 4, although not quite as marked. There appears to be no clear zoning within SFB 2 although this could be due to the reduced sampling interval used for this assessment.

5. Conclusions

5.1 The assessment has shown that there is a significantly different geochemical signature between the sampled areas and in the case of SFB 4 between the interior of the feature and the exterior. In addition the variations observed across SFB 3 and, to some extent SFB 4 suggest the existence of zones of activity within these features.

The initial results are encouraging and with the detailed geochemical survey undertaken at nearby Woodbridge there is a unique opportunity for detailed geochemical comparison of the deposits within and around these structures. Of particular interest would be the full comparison of all the sampled SFB areas (i.e. SFB 2, 3, 4, 5 and 6) as these show clear activity concentrations.

5.2 The proposed further analysis would be a two stage process.

Stage One

This work would examine the distribution patterns of phosphorus across all SFB feature areas to identify any consistent zoning within and around the areas which could be attributable to anthropogenic activity. This would be supported by examining the variation in the major and minor elements and undertaking magnetic susceptibility measurements to aid identification of particular features such as hearth etc. This would require the analysis of the samples (already taken) on a 0.5 metre grid across the four areas (SFB 2 and 3 are considered one area). This would be a total of 770 samples, 75 of which have been analysed for this assessment report.

Stage Two

This would extend the work to consider the structures 7 and 8. A total of 850 samples. Whilst not directly comparable with the SFB features they would provide a much wider geochemical coverage of the immediate landscape particularly when considered with the previous survey at undertaken at Woodbridge.

Area	Sample	Na	Mg	Al	Si	Р	s	CI	К	Ca	Ti	Mn	Fe
LAN SFB2/3	1	0.3477	0.3455	4.2349	23.4738	0.1897	0.0041	0.0017	2.9466	0.3527	0.4201	0.0579	2.1126
LAN SFB2/3	27	0.3770	0.3804	4.3134	21.8604	0.2522	0.0052	0.0015	3.2621	0.3637	0.3529	0.0253	2.1540
LAN SFB2/3	33	0.4037	0.3889	4.8110	27.0565	0.3323	0.0075	0.0013	3.0814	0.5852	0.4657	0.1349	2.2862
LAN SFB2/3	35	0.5278	0.3738	4.6459	26.7158	0.2874	0.0044	0.0009	3.0954	0.3266	0.4252	0.0427	1.9155
LAN SFB2/3	45	0.3555	0.3872	4.4966	28.5546	0.3087	0.0072	0.0011	2.7650	0.5477	0.4321	0.1313	2.0880
LAN SFB2/3 LAN SFB2/3	46 47	0.2725	0.3637	4.5347	28.7210	0.3080	0.0063	0.0010	2.9441	0.5185	0.4539	0.1357	2.0985
LAN SFB2/3	48	0.3838 0.4307	0.3976 0.3600	4.1826 4.3951	29.4337 27.2469	0.3610 0.3058	0.0079 0.0067	0.0019 0.0011	2.6693 2.8138	0.8239 0.5533	0.4078 0.4335	0.0887 0.1106	1.9317 2.0468
LAN SFB2/3	53	0.3099	0.4112	4.2610	20.3926	0.2789	0.0049	0.0009	3.0601	0.4062	0.3890	0.0171	2.4424
LAN SFB2/3	58	0.2557	0.3254	4.2572	28.7982	0.2998	0.0077	0.0022	2.7662	0.4298	0.4341	0.1043	2.0826
LAN SFB2/3	59	0.3810	0.4007	4.4272	27.9905	0.3025	0.0080	0.0018	2.7478	0.5567	0.4380	0.1158	2.1460
LAN SFB2/3	60	0.3722	0.2710	4.3354	28.2364	0.2800	0.0066	0.0020	2.8450	0.4167	0.4413	0.1049	2.0296
LAN SFB2/3	61	0.3332	0.3959	4.7486	28.3417	0.3009	0.0078	0.0021	3.0499	0.5396	0.4713	0.1804	2.1971
LAN SFB2/3 LAN SFB2/3	62 71	0.3915	0.3344	4.2409	27.8869	0.2740	0.0075	0.0018	2.9243	0.4423	0.4291	0.1124	2.0609
LAN SFB2/3	72	0.4357 0.3075	0.2931 0.2806	4.2056 3.9623	29.4182 27.8371	0.2351 0.2587	0.0066 0.0073	0.0016 0.0018	2.9169 2.6594	0.3878 0.4113	0.4366 0.3811	0.0568 0.0840	2.1503 1.9216
LAN SFB2/3	73	0.2124	0.2746	4.0986	28.2565	0.3054	0.0070	0.0020	2.7821	0.4473	0.4383	0.0894	1.9350
LAN SFB2/3	74	0.3194	0.2884	3.9630	28.4800	0.3024	0.0065	0.0016	2.6015	0.4404	0.4191	0.1376	1.9289
LAN SFB2/3	75	0.3252	0.2957	4.0719	27.3159	0.2737	0.0067	0.0014	2.7783	0.4587	0.4140	0.0773	1.9690
LAN SFB2/3	79	0.3330	0.3905	4.7230	22.7544	0.3760	0.0069	0.0012	3.2145	0.4356	0.3980	0.0112	2.6413
LAN SFB2/3	84	0.3057	0.2697	3.9762	28.0071	0.2545	0.0067	0.0013	2.7157	0.3897	0.3828	0.0652	2.0266
LAN SFB2/3	85 86	0.4366	0.3491	4.3974	28.4868	0.2561	0.0085	0.0020	2.9010	0.4136	0.4547	0.0854	2.1114
LAN SFB2/3 LAN SFB2/3	86 87	0.3453 0.4339	0.2594 0.3736	3.5418 4.4617	26.7941 28.5252	0.2030 0.2585	0.0073 0.0083	0.0013 0.0019	2.4825 3.0383	0.4075 0.4106	0.3709 0.4268	0.0465 0.0855	1.8182 2.1603
LAN SFB2/3	88	0.4339	0.2250	3.8453	27.3479	0.2308	0.0065	0.0019	2.7621	0.4808	0.3859	0.1056	1.9110
LAN SFB2/3	97	0.5010	0.4122	4.9592	29.0950	0.2919	0.0077	0.0013	3.3090	0.4575	0.4448	0.1142	2.2198
LAN SFB2/3	98	0.2540	0.2191	3.7268	27.2697	0.2619	0.0071	0.0013	2.5733	0.3990	0.3871	0.0832	1.9623
LAN SFB2/3	99	0.3120	0.1870	3.5930	25.5996	0.2625	0.0068	0.0011	2.4983	0.4262	0.3773	0.0818	1.8531
LAN SFB2/3	100	0.3471	0.1665	3.5145	26.5656	0.2290	0.0065	0.0011	2.6463	0.4191	0.3984	0.0610	1.9115
LAN SFB2/3 LAN SFB2/3	101	0.4152	0.2173	3.4612	25.8286	0.2257	0.0067	0.0011	2.6092	0.3931	0.3954	0.0703	1.9248
LAN SFB2/3 LAN SFB2/3	105 111	0.6437 0.4073	0.2368 0.3442	4.6305 4.5459	23.2608 27.6315	0.2034 0.2611	0.0033 0.0073	0.0011 0.0016	3.8334 3.1052	0.4022 0.3904	0.4109 0.4270	0.0382 0.0749	2.1955 2.1254
LAN SFB2/3	112	0.3504	0.2773	3.8940	24.6606	0.2473	0.0075	0.0010	2.7905	0.3808	0.3857	0.0748	1.9985
LAN SFB2/3	113	0.4067	0.3980	4.7202	28.8816	0.3272	0.0081	0.0018	2.8766	0.5205	0.4242	0.1098	2.0922
LAN SFB2/3	131	0.3056	0.3531	4.9210	22.9626	0.3051	0.0057	0.0008	3.1242	0.3690	0.4383	0.0217	2.6649
LAN SFB2/3	149	0.5146	0.4859	5.0679	28.2658	0.2864	0.0062	0.0014	3.5415	0.3453	0.4201	0.0216	2.2472
LAN SFB2/3	157	0.4024	0.4235	4.7566	23.8817	0.2716	0.0052	0.0011	3.6369	0.3311	0.3957	0.0377	2.3676
LAN SFB2/3 LAN SFB2/3	165 175	0.3273 0.3921	0.3547 0.3861	4.5944 4.4702	27.9705 28.1965	0.3059 0.3152	0.0077 0.0079	0.0015 0.0014	2.9554 2.8107	0.5014	0.4300 0.4295	0.0931 0.1020	2.0503 2.0694
LAN SFB2/3	183	0.5772	0.3311	4.4702	25.2097	0.3132	0.0079	0.0014	3.9785	0.4483 0.3781	0.4295	0.1020	2.3722
LAN SFB2/3	191	0.4927	0.4037	4.6074	29.0397	0.3460	0.0078	0.0014	2.8743	0.4400	0.4483	0.1365	2.2012
LAN SFB2/3	201	0.3823	0.3639	4.5559	28.1223	0.3556	0.0092	0.0013	2.7755	0.4847	0.4452	0.0698	2.1241
LAN SFB2/3	209	0.3139	0.4079	4.7525	25.2866	0.1630	0.0050	0.0014	3.7380	0.3463	0.3954	0.0131	2.3763
LAN SFB2/3	217	0.3958	0.3615	4.5568	27.0816	0.3831	0.0080	0.0010	2.7523	0.5757	0.4049	0.0983	2.1583
LAN SFB2/3 LAN SFB2/3	227	0.2970	0.3482	4.2769	27.9984	0.3477	0.0087	0.0013	2.5806	0.4931	0.4247	0.0584	1.9632
LAN SFB2/3	235 243	0.3165 0.3811	0.4320 0.3756	4.8524 4.6636	24.0287 27.5827	0.2521 0.3719	0.0066 0.0081	0.0026 0.0013	3.6671 2.8711	0.3593 0.4197	0.3671 0.4546	0.0050 0.1407	2.4681 2.1512
LAN SFB2/3	253	0.4503	0.4572	4.9546	25.7075	0.4089	0.0064	0.0010	2.9282	0.4540	0.4548	0.1613	2.3849
LAN SFB2/3	261	0.2735	0.2591	4.2317	24.1721	0.2644	0.0066	0.0023	3.2032	0.3878	0.4300	0.0960	2.1126
LAN SFB2/3	269	0.4390	0.4466	4.4167	21.8202	0.2847	0.0050	0.0008	3.1987	0.3925	0.3532	0.0505	2.4242
LAN SFB2/3	287	0.2913	0.2524	3.9745	24.9377	0.3029	0.0087	0.0021	2.7966	0.3720	0.4139	0.1435	2.0086
LAN SBF4	333	0.0000	0.0004	0.5000	05 4440	0.4050	0.0000	0.0040	0.0000	0.0007	0.0057	0.0400	4 7700
LAN SBF4	335	0.0836 0.2300	0.3061 0.2749	3.5209 3.2570	25.4113 25.5350	0.1952 0.1899	0.0066 0.0066	0.0010 0.0008	2.6339 2.5236	0.3007 0.3182	0.3357 0.3304	0.0182 0.0177	1.7762 1.5979
LAN SBF4	355	0.2016	0.2510	3.1268	25.5650	0.1629	0.0055	0.0010	2.5991	0.2981	0.3275	0.0081	1.6562
LAN SFB4	361	0.3627	0.3865	4.2564	30.2445	0.1943	0.0077	0.0032	3.1286	0.2682	0.3682	0.0265	1.9164
LAN SFB4	368	0.3581	0.3709	4.4638	28.7094	0.2158	0.0069	0.0018	3.1879	0.3345	0.3722	0.0267	1.9053
LAN SFB4	369	0.4061	0.3880	4.3926	28.3272	0.2173	0.0058	0.0014	3.1050	0.3193	0.4320	0.0423	1.9932
LAN SFB4 LAN SFB4	370 387	0.3460	0.3373	4.0914	29.7263	0.2034	0.0071	0.0017	2.8975	0.2688	0.3675	0.0030	1.8029
LAN SFB4 LAN SFB4	387 395	0.3059 0.2450	0.3641 0.3796	3.9981 4.5825	28.4882 28.6832	0.2105 0.2283	0.0084 0.0072	0.0025 0.0012	2.8366 3.4208	0.2517 0.3005	0.3415 0.3795	0.0073 0.0447	1.7639 1.9489
LAN SFB4	397	0.4011	0.4309	4.3263	29.5743	0.2363	0.0072	0.0012	3.0245	0.3313	0.3795	0.0098	1.8786
LAN SFB4	399	0.2706	0.2640	2.9021	21.4256	0.1512	0.0056	0.0008	2.3482	0.1913	0.2724	0.0000	1.4975
LAN SFB4	420	0.3039	0.3771	4.2827	30.6332	0.1945	0.0074	0.0009	3.0711	0.2797	0.3787	0.0000	1.9099
LAN SFB4	422	0.3063	0.4132	4.4324	27.9254	0.2561	0.0075	0.0010	3.1115	0.3166	0.3762	0.0112	1.8983
LAN SFB4	424	0.4055	0.3741	4.0128	28.9934	0.2202	0.0082	0.0014	2.9616	0.2897	0.3820	0.0112	1.7429
LAN SFB4 LAN SFB4	426 447	0.3103 0.2763	0.3112 0.2733	3.8329 3.0409	28.0761 22.2640	0.2125 0.1360	0.0052 0.0047	0.0008 0.0008	2.8218 2.3552	0.2911 0.2451	0.3118 0.3057	0.0171 0.0145	1.7531 1.6271
LAN SFB4	449	0.2763	0.2733	4.4769	27.5170	0.1360	0.0047	0.0008	3.0512	0.2451	0.3865	0.0145	1.8766
LAN SFB4	451	0.2335	0.2893	3.2951	24.1700	0.1770	0.0055	0.0009	2.4705	0.2437	0.2724	0.0000	1.4690
LAN SFB4	469	0.1995	0.2597	3.1835	27.7211	0.1369	0.0079	0.0012	2.3797	0.2958	0.2983	0.0017	1.3606
LAN SFB4	472	0.1302	0.2938	3.2101	26.4058	0.1505	0.0074	0.0013	2.7450	0.3119	0.2867	0.0000	1.4807
LAN SFB4	475	0.2251	0.2364	2.8405	26.6435	0.1374	0.0062	0.0014	2.4279	0.2376	0.2818	0.0000	1.5268
LAN SFB4	478	0.3988	0.3734	3.9403	26.8925	0.1300	0.0048	0.0018	3.4610	0.3385	0.3355	0.0069	1.8437
LAN SFB4	482 487	0.2176	0.2776	3.0571	24.1891	0.1688	0.0067	0.0021	2.5200	0.3303	0.2993	0.0000	1.3604
LAN SFB4	401	0.2660	0.2722	3.2235	25.3716	0.1691	0.0056	0.0015	2.7375	0.3429	0.2850	0.0061	1.5100

Table 1. Analytical results for samples from Areas SFB 2, 3 and 4. Figures are in weight percent.

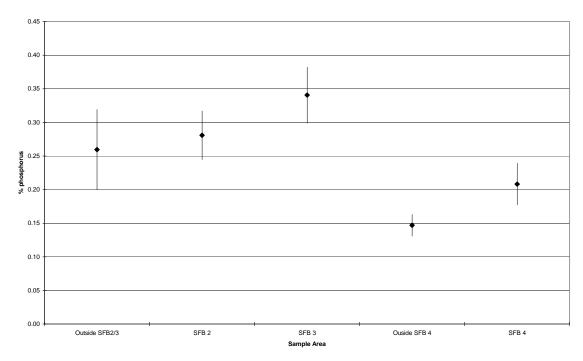


Figure 1. Plot of the mean and standard deviation for phosphorus for each sample areas.

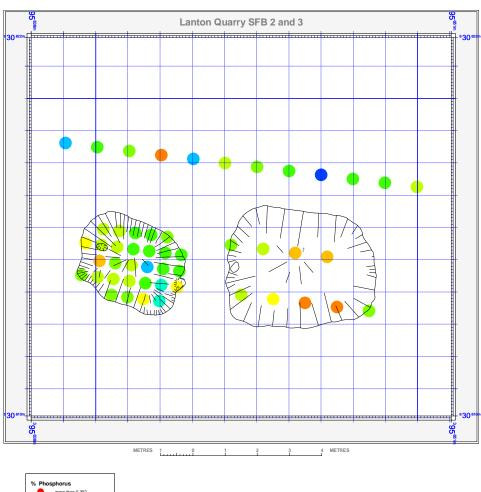




Figure 2. Plot of the phosphorus distribution for the area of SFB 2 and 3. Concentration ranges are colour coded as per the legend.

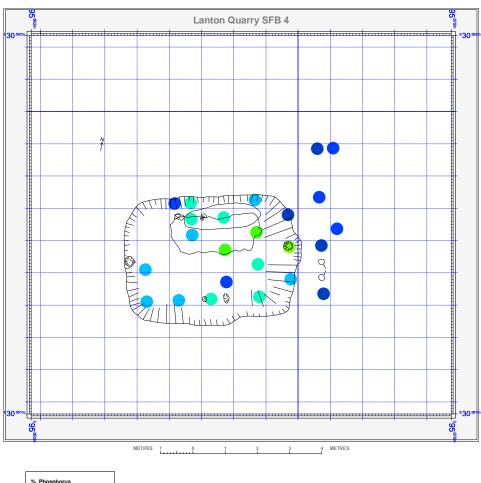




Figure 3. Plot of the phosphorus distribution for the area of SFB 4. Concentration ranges are colour coded as per the legend.

Appendix XI. Site Summary Tables

Table 10.Context Register

Context Number	Description	Provisional Date	Level (top)	Level (base)	Small Finds	Charred Material	Enviro. Sample
001	Topsoil	Mixed	-	-	-	-	-
002	Gravel and coarse sand	Glacial	-	-	Lithics	-	-
003	Pit feature	Early Medieval	-	-	-	-	Y
004	Cut of (003)	Early Medieval					
007	Posthole feature	Early Medieval	-	-	-	-	-
008	Cut of (007)	Early Medieval					
009	Posthole feature	Early Medieval	-	-	-	Y	-
010	Cut of (009)	Early Medieval					
011	Posthole feature	Early Medieval	-	-	Coarse stone	Y	Y
012	Cut of (011)	Early Medieval					
013	Posthole feature	Early Medieval	-	-	-	Y	-
014	Cut of (013)	Early Medieval					
015	SFB 1	Early Medieval	-	-	Ceramics, coarse stone, lithics, animal bone and teeth, unfired clay, metal	Y	Y
016	Cut of (015)	Early Medieval			,		
017	SFB 2	Early Medieval	-	-	Ceramic, coarse stone, lithics, animal bone and teeth, clay, daub	-	Y
018	Cut of (017)	Early Medieval			, , , ,		
019	SFB 3	Ea r ly Medieval	-	-	Ceramic, lithics, animal bone and teeth, metal	-	Y
020	Cut of (019)	Early Medieval					
021	Pit feature	Neolithic	-	-	Ceramic	Y	Y
022	Cut of (021)	Neolithic					- -
023	Pit feature	Early Medieval	-	-	-	-	Y
024	Cut of (023)	Early Medieval					3 7
025	Pit feature Cut of (025)	Early Medieval	-	-	-	-	Y
	` ,	Early Medieval					
027	Posthole feature	Early Medieval	-	-	-		-
028	Cut of (027)	Early Medieval					
029	Pit feature	Modern	-	-	-	-	-
030	Cut of (029) Linear Feature	Modern Unknown	-	-	-	-	Y

038	Cut of (037)	Unknown					
039	Posthole feature	Early Medieval	-	-	-	Y	-
040	Cut of (039)	Early Medieval					
041	Double posthole feature	Early Medieval	-	-	-	Y	-
042	Cut of (041)	Early Medieval					
043	Burnt material	Early Medieval	-	-	Coarse stone	Y	-
044	Cut of (043)	Early Medieval					
045	Pit feature	Early Medieval	-	-	-	Y	-
046	Cut of (045)	Early Medieval					
047	Pit/posthole feature	Unknown	-	-	-	-	-
048	Cut of (047)	Unknown					
049	Pit feature	Early Medieval	1	-	Burnt bone, daub coarse stone, fierd & unfired clay	Y	Y
050	Cut of (049)	Early Medieval					
051	Pit feature	Early Medieval	-	-	Ceramic	Y	-
052	Cut of (051)	Early Medieval					
053	Pit feature	Early Medieval	-	-	-	Y	ı
054	Cut of (053)	Early Medieval					
055	Pit feature	Early Medieval	-	-	Ceramic, lithics, glass bead, animal teeth	Y	Y
056	Cut of (055)	Early Medieval					
057	Pit feature	Early Medieval	-	-	-	Y	-
058	Cut of (057)	Early Medieval					
059	Pit feature	Early Medieval	-	-	-	-	-
060	Cut of (059)	Early Medieval					
061	Pit feature	Early Medieval	-	-	-	Y	-
062	Cut of (061)	Early Medieval					
063	SFB 4	Early Medieval	-	-	Ceramic, metal, glass bead, loom weights, bone, unfired clay	Y	Y
064	Cut of (063)	Early Medieval					
065	Small linear feature	Early Medieval	-	-	-	Y	-
066	Cut of (065)	Early Medieval					
069	Posthole feature	Mesolithic	-	-	-	Y	Y

073	Double	Early	-	-	-	-	-
	posthole	Medieval					
	feature within						
	PBB 2						
074	Cut of (073)	Early					
		Medieval					
075	Pit feature	Early	-	-	-	Y	-
		Medieval					
076	Cut of (075)	Early					
		Medieval					
077	Posthole	Early	-	-	-	-	-
	feature	Medieval					
078	Cut of (077)	Early					
		Medieval					
079	Posthole	Early	-	-	-	-	-
	feature	Medieval					
080	Cut of (079)	Early					
		Medieval					
081	Posthole	Early	-	-	-	Y	-
	feature within	Medieval					
	SFB 7						
082	Cut of (081)	Early					
		Medieval					
083	SFB 7	Early	-	-	Ceramic, lithics,	Y	-
		Medieval			glass bead, agate,		
					unfired clay		
084	Cut of (083)	Early					
		Medieval					
085	Posthole	Early	-	-	-	Y	-
	feature within	Medieval					
	SFB 7						
086	Cut of (085)	Early					
		Medieval					
087	Posthole	Early	-	-	-	-	-
	feature	Medieval					
088	Cut of (087)	Early					
		Medieval					
089	Pit feature	Unknown	-	-	Animal bone	Y	-
					and teeth		
090	Cut of (089)	Unknown					
091	Posthole	Unknown	-	-	-	Y	-
	feature						
092	Cut of (091)	Unknown					
093	Posthole	Unknown	-	-	-	_	
	feature					l.	-
00.4			l				-
094	Cut of (093)	Unknown					
	Cut of (093)		_		-	-	
094	Cut of (093) Posthole	Unknown Unknown	-	-	-	-	-
095	Cut of (093) Posthole feature	Unknown	-	-	-	-	-
095 096	Cut of (093) Posthole feature Cut of (095)	Unknown Unknown		-	-		-
095	Cut of (093) Posthole feature Cut of (095) Double	Unknown Unknown Early	-			- Y	
095 096	Cut of (093) Posthole feature Cut of (095) Double posthole	Unknown Unknown					
095 096	Cut of (093) Posthole feature Cut of (095) Double posthole feature within	Unknown Unknown Early					
095 096 097	Cut of (093) Posthole feature Cut of (095) Double posthole feature within PBB 2	Unknown Unknown Early Medieval					
095 096	Cut of (093) Posthole feature Cut of (095) Double posthole feature within	Unknown Unknown Early Medieval Early					
095 096 097	Cut of (093) Posthole feature Cut of (095) Double posthole feature within PBB 2 Cut of (097)	Unknown Unknown Early Medieval Early Medieval					
095 096 097	Cut of (093) Posthole feature Cut of (095) Double posthole feature within PBB 2	Unknown Unknown Early Medieval Early Medieval Early					
095 096 097 098 099	Cut of (093) Posthole feature Cut of (095) Double posthole feature within PBB 2 Cut of (097) Pit feature	Unknown Early Medieval Early Medieval Early Medieval Early Medieval					
095 096 097	Cut of (093) Posthole feature Cut of (095) Double posthole feature within PBB 2 Cut of (097)	Unknown Early Medieval Early Medieval Early Medieval Early Medieval Early					
095 096 097 098 099	Cut of (093) Posthole feature Cut of (095) Double posthole feature within PBB 2 Cut of (097) Pit feature Cut of (099)	Unknown Early Medieval Early Medieval Early Medieval Early Medieval Early Medieval	-				
095 096 097 098 099	Cut of (093) Posthole feature Cut of (095) Double posthole feature within PBB 2 Cut of (097) Pit feature	Unknown Early Medieval Early Medieval Early Medieval Early Medieval Early Medieval Early Medieval					
095 096 097 098 099 100	Cut of (093) Posthole feature Cut of (095) Double posthole feature within PBB 2 Cut of (097) Pit feature Cut of (099) Pit feature	Unknown Early Medieval Early Medieval Early Medieval Early Medieval Early Medieval Early Medieval	-				
095 096 097 098 099	Cut of (093) Posthole feature Cut of (095) Double posthole feature within PBB 2 Cut of (097) Pit feature Cut of (099)	Unknown Early Medieval Early	-				
095 096 097 098 099 100 101	Cut of (093) Posthole feature Cut of (095) Double posthole feature within PBB 2 Cut of (097) Pit feature Cut of (099) Pit feature Cut of (101)	Unknown Early Medieval Early Medieval	-	-	-		-
095 096 097 098 099 100	Cut of (093) Posthole feature Cut of (095) Double posthole feature within PBB 2 Cut of (097) Pit feature Cut of (099) Pit feature	Unknown Early Medieval Early	-				

108	Cut of (107)	Iron Age					
109	Pit feature	Early Medieval	-	-	-	Y	Y
110	Cut of (109)	Early Medieval					
111	Pit feature	Iron Age	-	-	-	-	Y
112	Cut of (111)	Iron Age					
113	Curved ditch at north end of PBB6	Iron Age	-	-	Ceramic	Y	Y
114	Cut of (113)	Iron Age					
115	Hearth feature cut into (113)	Unknown	-	-	-	Y	Y
116	Cut of (115)	Unknown					
117	Posthole feature within PBB 8	Neolithic	-	-	Quern stone	-	Y
118	Cut of (11)	Neolithic					
121	Pit feature	Early Medieval	-	-	Ceramic, metal, unfired clay, animal teeth	Y	Y
122	Cut of (121)	Early Medieval					
123	Pit feature within PBB 8	Neolithic	-	-	-	Y	Y
124	Cut of (123)	Neolithic					
127	Posthole feature within PBB 8	Neolithic	-	-	-	Y	Y
128	Cut of (127)	Neolithic					
131	Posthole feature within PBB 3	Mesolithic	-	-	-	Y	Y
132	Cut of (131)	Mesolithic					
133	Posthole feature within PBB 3	Mesolithic	-	-	-	-	Y
134	Cut of (133)	Mesolithic					
135	Posthole feature within PBB 3	Mesolithic	-	-	-	Y	Y
136	Cut of (135)	Mesolithic					
137	Posthole feature within PBB 3	Mesolithic	-	-	-	-	Y
138	Cut of (137)	Mesolithic					
139	Posthole feature within PBB 3	Mesolithic	-	-	-	-	Y
140	Cut of (139)	Mesolithic				·	
141	Posthole feature within PBB 3	Mesolithic	-	=	-	-	-
142	Cut of (141)	Mesolithic					
143	Posthole feature within PBB 3	Mesolithic	-	-	-	-	-
144	Cut of (143)	Mesolithic					
145	Posthole feature within PBB 3	Mesolithic	-	-	-	-	-
146	Cut of (145)	Mesolithic					
147	Posthole feature within PBB 3	Mesolithic	-	-	-	Y	Y

148	Cut of (147)	Mesolithic					
149	Posthole	Early		-	-	-	-
	feature	Medieval					
150	Cut of (149)	Early					
157	Posthole	Medieval					
15/	feature	Early Medieval	-	-	-	-	-
158	Cut of (158)	Early					
100	040 01 (100)	Medieval					
159	Posthole	Early		-	-	Y	-
	feature	Medieval					
160	Cut of (159)	Early					
4.64	D 1 1	Medieval					
161	Posthole feature	Ea r ly Medieval	-	-	-	-	-
162	Cut of (161)	Early					
102	Cut of (101)	Medieval					
163	Pit feature	Early	-	-	-	-	Y
		Medieval					
164	Cut of (163)	Early					
		Medieval					
167	Secondary fill	Early	-	-	Ceramic, iron	-	Y
	of SFB 5	Medieval			blade, glass slag, daub, animal		
					bone		
168	Cut of (SFB5)	Early			50110		
		Medieval					
169	Pit feature	Early	-	-	-	-	Y
450	0 (4.60)	Medieval					
170	Cut of (169)	Ea r ly Medieval					
171	Pit feature	Early	_		_		
1/1	Tit icature	Medieval	-			_	_
172	Cut of (171)	Early					
		Medieval					
173	Hearth feature	Early	-	-	-	-	-
.=.	0 (450)	Medieval					
174	Cut of (173)	Early					
175	Pit feature	Medieval Early	_		_	_	
175	Tit icature	Medieval	-	_		_	_
176	Cut of (175)	Early					
	,	Medieval					
177	Pit feature	Unknown	-	-	-	-	-
178	Cut of (177)	Unknown					
179	Posthole	Unknown	-	-	-	-	-
	feature						
180	Cut of (179)	Unknown					
181	Pit feature	Neolithic –	-	-	Ceramic	Y	Y
		Bronze Age			(Beaker), lithics, bone		
182	Cut of (181)	Neolithic –			DOHE		
104	Sut 01 (101)	Bronze Age					
183	Pit feature	Neolithic	-	-	Ceramic	Y	-
184	Cut of (183)	Neolithic					
185	Linear feature	Unknown	-	-	-	-	Y
186	Cut of (185)	Unknown					
187	Posthole	Early	-	-	Ceramic	-	Y
	feature	Medieval					
188	Cut of (187)	Early					
105		Medieval			1		
189	Posthole	Early Madiaval	-	-	-	-	Y
	feature within SFB5	Medieval					
100	Cut of (189)	Early					
190		Larry			1		

191	Posthole	Early	-	-	-	-	Y
	feature within SFB 5	Medieval					
192	Cut of (191)	Ea r ly Medieval					
193	Posthole feature	Early	-	-	-	-	-
194	Cut of (193)	Medieval Early					
199	Posthole	Medieval Early	_		_		_
177	feature within PBB 5	Medieval		-	-	-	-
200	Cut of (199)	Early Medieval					
201	Stakehole feature	Early Medieval	-	-	-	-	Y
202	Cut of (201)	Early Medieval					
203	Stakehole feature within PBB5	Early Medieval	-	-	-	Y	Y
204	Cut of (203)	Early Medieval					
205	Posthole feature within PBB5	Early Medieval	-	-	Quern stone	-	Y
206	Cut of (205)	Early Medieval					
207	Posthole feature within PBB5	Early Medieval	-	-	-	-	Y
208	Cut of (207)	Early Medieval					
209	Double posthole feature within PBB5	Early Medieval	-	-	-	-	Y
210	Cut of (209)	Early Medieval					
211	Posthole feature within PBB5	Early Medieval	-	-	-	-	Y
212	Cut of (211)	Early Medieval					
213	Posthole feature within PBB5	Early Medieval	-	-	-	-	Y
214	Cut of (213)	Early Medieval					
215	Posthole feature within PBB5	Early Medieval	-	-	-	-	Y
216	Cut of (215)	Early Medieval					
217	Posthole feature within PBB5	Early Medieval	-	-	-	-	Y
218	(217)	Early Medieval					
219	Posthole feature within PBB5	Early Medieval	-	-	-	-	-
220	Cut of (219)	Early Medieval					
221	Posthole feature within PBB5	Early Medieval	-	-	-	-	Y

222	Cut of (221)	Early					
		Medieval					
223	Posthole feature within PBB5	Early Medieval	-	-	-	-	Y
224	Cut of (223)	Early Medieval					
225	Posthole feature within PBB5	Early Medieval	-	-	-	-	Y
226	Cut of (225)	Early Medieval					
227	Posthole feature within PBB5	Early Medieval	-	-	-	-	Y
228	Cut of (227)	Early Medieval					
229	Posthole feature possibly associated with PBB5	Early Medieval	-	-	-	-	Y
230	Cut of (229)	Early Medieval					
231	Posthole feature possibly associated with PBB5	Early Medieval	-	-	-	-	-
232	Cut of (231)	Early Medieval					
233	Pit feature possibly associated with PBB5	Early Medieval	-	-	-	Y	Y
234	Cut of (233)	Early Medieval					
235	Linear feature possibly associated with PBB5	Early Medieval	-	-	-	Y	Y
236	Cut of (235)	Early Medieval					
237	Posthole feature within PBB5	Early Medieval	-	-	-	Y	Y
238	Cut of (237)	Early Medieval					
239	Posthole feature within PBB5	Early Medieval	-	-	-	Y	Y
240	Cut of (239)	Early Medieval					
245	Double posthole feature	Early Medieval	-	-	Lithics	Y	-
246	Cut of (245)	Early Medieval					
249	Pit feature	Early Medieval	-	-	-	-	Y
250	Cut of (249)	Early Medieval					
251	Pit feature	Neolithic	-	-	Ceramics	Y	Y
252	Cut of (250)	Neolithic					
253	Structural pit feature	Neolithic	-	-	-	-	Y
254	Cut of (253)	Neolithic					,
255	Pit feature	Neolithic	-	-	Ceramics,	Y	Y

	, ,		1				T
					animal bone,		
					hazelnut shells,		
					lithic bladelet,		
256	Cut of (255)	Neolithic			worked stone.		
257	Hearth feature	Neolithic	_	_	Animal bone	-	Y
258	Cut of (257)	Neolithic			Tillina bone		1
259	Structural pit	Neolithic	_	_	_		Y
237	feature	reomme					1
260	Cut of (259)	Neolithic					
261	Pit feature	Unknown	-	-	-	-	Y
262	Cut of (261)	Unknown					
263	Hearth feature	Unknown	-	-	Daub	Y	Y
264	Cut of (263)	Unknown					
265	Hearth feature	Unknown	=	-	Ceramics, coarse stone.	Y	Y
266	Cut of (265)	Unknown					
267	Pit feature	Neolithic	-	-	Ceramics, lithic.	Y	Y
268	Cut of (267)	Neolithic					
269	Hearth feature	Unknown	-	-	-	-	Y
270	Cut of (269)	Unknown					
271	Pit feature	Unknown	-	-	-	Y	Y
272	Cut of (271)	Unknown					
273	Pit feature	Unknown	-	-	-	-	Y
274	Cut of (273)	Unknown					
275	Hearth feature	Unknown	-	-	Worked quartz	Y	Y
276	Cut of (275)	Unknown					
277	Pit feature	Unknown		-	-	-	Y
278	Cut of (277)	Unknown					
279	Pit feature	Unknown	-	-	-	-	Y
280	Cut of (279)	Unknown					
281	SFB 6	Early	-	-	Ceramics,	-	Y
		Medieval			animal bone,		
					unfired clay, agate, loom		
					weights.		
282	Cut of (281)	Early			Weighton		
	, ,	Medieval					
283	Pit feature	Unknown	-	-	-	Y	Y
284	Cut of (283)	Unknown					
285	Pit feature	Neolithic	-	-	Ceramics	Y	Y
286	Cut of (285)	Neolithic					
287	Pit feature	Neolithic	-	-	Ceramics	Y	Y
288	Cut of (287)	Neolithic					
291	Hearth feature	Neolithic	-	-	Ceramics	Y	Y
292	Cut of (291)	Neolithic					
293	Posthole	Neolithic	-	-	-	Y	-
	feature within PBB7						
294	Cut of (293)	Neolithic			+		
295	Posthole	Neolithic	_	_	_	Y	Y
2/3	feature within	1 teomine				1	1
<u></u>	PBB7		l				
296	Cut of (295)	Neolithic					
297	Pit feature	Neolithic	-	-	Ceramics	Y	Y
298	Cut of (297)	Neolithic					
299	Double	Neolithic	-	-	-	-	Y
	posthole						
	feature within PBB7						
300	Cut of (299)	Neolithic					
500	Jul 01 (277)	1 (COHUIIC					

301							
501	Posthole	Neolithic	-	-	-	Y	Y
	feature within						
	PBB7						
302	Cut of (301)	Neolithic					
303	Posthole	Unknown		-	-	-	Y
	feature						
304	Cut of (303)	Unknown					
305	Posthole	Unknown	-	-	-	Y	-
	feature						
306	Cut of (305)	Unknown					
307	Double	Unknown	-	-	-	Y	-
	posthole						
	feaature						
308	Cut of (307)	Unknown					
309	Hearth feature	Unknown	-	_	-	Y	Y
310	Cut of (309)	Unknown					
311	Pit feature	Unknown	_	_	Coarse stone,	Y	Y
311	associated with	Clikilowii	-	-	lithic.	1	1
	PBB10				nunc.		
312	Cut of (311)	Unknown					
313	Pit feature	Neolithic	_		_	Y	Y
313	associated with	reontine		-	-	1	1
	PBB10						
314	Cut of (313)	Neolithic					
315	Posthole	Neolithic					Y
313	feature within	Neolitnic	-	-	-	-	Y
	PBB10						
316	Cut of (315)	Neolithic					
	Posthole	Neolithic				X 7	N/
317		Neolithic		-	-	Y	Y
	feature within						
318	PBB10	Neolithic					
	Cut of (317)				0 :	* 7	* 7
319	Pit feature	Neolithic	-	-	Ceramics,	Y	Y
	associated with				animal bone,		
	PBB10				hazelnut shells, lithics, worked		
					coarse stone.		
320	Cut of (319)	Neolithic			coarse storie.		
							N/
321	Posthole	Neolithic	-	-	-	-	Y
	feature within						
	DDD10						
222	PBB10	NT 1'.1 '					
322	Cut of (319)	Neolithic				X7	N.
322 323		Neolithic Neolithic	-	-	Burnt animal	Y	Y
323	Cut of (319) Hearth feature	Neolithic	-	-	Burnt animal bone	Y	Y
323 324	Cut of (319) Hearth feature Cut of (323)	Neolithic Neolithic	-	-		Y	
323	Cut of (319) Hearth feature Cut of (323) Posthole	Neolithic	-	-		Y -	Y
323 324	Cut of (319) Hearth feature Cut of (323) Posthole feature within	Neolithic Neolithic	-	-		Y -	
323 324 325	Cut of (319) Hearth feature Cut of (323) Posthole feature within PBB10	Neolithic Neolithic Neolithic	-	-		Y -	
323 324 325 326	Cut of (319) Hearth feature Cut of (323) Posthole feature within PBB10 Cut of (325)	Neolithic Neolithic Neolithic	-	-		Y -	Y
323 324 325 326 327	Cut of (319) Hearth feature Cut of (323) Posthole feature within PBB10 Cut of (325) Posthole	Neolithic Neolithic Neolithic Neolithic Unknown	-	-			
323 324 325 326	Cut of (319) Hearth feature Cut of (323) Posthole feature within PBB10 Cut of (325)	Neolithic Neolithic Neolithic	-	-	bone -	-	Y
323 324 325 326 327	Cut of (319) Hearth feature Cut of (323) Posthole feature within PBB10 Cut of (325) Posthole	Neolithic Neolithic Neolithic Neolithic Unknown	-	-	bone -	-	Y
323 324 325 326 327 328	Cut of (319) Hearth feature Cut of (323) Posthole feature within PBB10 Cut of (325) Posthole Cut of (327)	Neolithic Neolithic Neolithic Neolithic Unknown Unknown	-	-	bone -	-	Y
323 324 325 326 327 328	Cut of (319) Hearth feature Cut of (323) Posthole feature within PBB10 Cut of (325) Posthole Cut of (327) Posthole	Neolithic Neolithic Neolithic Neolithic Unknown Unknown	-	-	bone -	-	Y
323 324 325 326 327 328	Cut of (319) Hearth feature Cut of (323) Posthole feature within PBB10 Cut of (325) Posthole Cut of (327) Posthole feature within	Neolithic Neolithic Neolithic Neolithic Unknown Unknown	-	-	bone -	-	Y
323 324 325 326 327 328 329	Cut of (319) Hearth feature Cut of (323) Posthole feature within PBB10 Cut of (325) Posthole Cut of (327) Posthole feature within structure	Neolithic Neolithic Neolithic Neolithic Unknown Unknown Unknown	-	-	bone -	-	Y
323 324 325 326 327 328 329 330	Cut of (319) Hearth feature Cut of (323) Posthole feature within PBB10 Cut of (325) Posthole Cut of (327) Posthole feature within structure Cut of (329)	Neolithic Neolithic Neolithic Neolithic Unknown Unknown Unknown Unknown	-	-	bone -	-	Y Y Y
323 324 325 326 327 328 329 330	Cut of (319) Hearth feature Cut of (323) Posthole feature within PBB10 Cut of (325) Posthole Cut of (327) Posthole feature within structure Cut of (329) Double	Neolithic Neolithic Neolithic Neolithic Unknown Unknown Unknown Unknown	-	-	bone -	-	Y Y Y
323 324 325 326 327 328 329 330	Cut of (319) Hearth feature Cut of (323) Posthole feature within PBB10 Cut of (325) Posthole Cut of (327) Posthole feature within structure Cut of (329) Double posthole	Neolithic Neolithic Neolithic Neolithic Unknown Unknown Unknown Unknown	-	-	bone -	-	Y Y Y
323 324 325 326 327 328 329 330	Cut of (319) Hearth feature Cut of (323) Posthole feature within PBB10 Cut of (325) Posthole Cut of (327) Posthole feature within structure Cut of (329) Double posthole feature within structure	Neolithic Neolithic Neolithic Neolithic Unknown Unknown Unknown Unknown	-	-	bone -	-	Y Y Y
323 324 325 326 327 328 329 330 331	Cut of (319) Hearth feature Cut of (323) Posthole feature within PBB10 Cut of (325) Posthole Cut of (327) Posthole feature within structure Cut of (329) Double posthole feature within structure Cut of (331)	Neolithic Neolithic Neolithic Neolithic Unknown Unknown Unknown Unknown Unknown Unknown Unknown	-	-	bone -	-	Y Y Y
323 324 325 326 327 328 329 330 331	Cut of (319) Hearth feature Cut of (323) Posthole feature within PBB10 Cut of (325) Posthole Cut of (327) Posthole feature within structure Cut of (329) Double posthole feature within structure Cut of (331) Posthole	Neolithic Neolithic Neolithic Unknown Unknown Unknown Unknown Unknown	-	-		- - - Y	Y Y Y
323 324 325 326 327 328 329 330 331	Cut of (319) Hearth feature Cut of (323) Posthole feature within PBB10 Cut of (325) Posthole Cut of (327) Posthole feature within structure Cut of (329) Double posthole feature within structure Cut of (331) Posthole feature within	Neolithic Neolithic Neolithic Neolithic Unknown Unknown Unknown Unknown Unknown Unknown Unknown	-	-		- - - Y	Y Y Y
323 324 325 326 327 328 329 330 331	Cut of (319) Hearth feature Cut of (323) Posthole feature within PBB10 Cut of (325) Posthole Cut of (327) Posthole feature within structure Cut of (329) Double posthole feature within structure Cut of (331) Posthole	Neolithic Neolithic Neolithic Neolithic Unknown Unknown Unknown Unknown Unknown Unknown Unknown	-	-		- - - Y	Y Y Y

336	Cut of (335)	Neolithic					
337	Hearth feature	Unknown	_	_	_		Y
338	Cut of (337)	Unknown					1
339	Pit feature	Unknown	_	_	-	Y	Y
340	Cut of (339)	Unknown				1	1
343	Pit feature	Unknown	_	_	_	Y	Y
344	Cut of (343)	Unknown					1
347	Pit feature	Unknown	_	_	-	Y	Y
348	Cut of (347)	Unknown					-
349	Posthole	Unknown	_	_	_	Y	Y
	feature	0111110 1111				-	_
350	Cut of (349)	Unknown					
351	Possible pit	Unknown	-	_	-	Y	Y
	feature						
352	Cut of (351)	Unknown					
355	Pit feature	Neolithic	-	-	Ceramics, worked coarse	Y	-
257	C + C(255)	NT 151.1			stone		
356	Cut of (355)	Neolithic				V	V
359	Posthole feature	Unknown	-	-	-	Y	Y
360	Cut of (359)	Unknown					
361	Pit feature	Neolithic	-	-	Ceramic	Y	Y
362	Cut of (361)	Neolithic					
363	Pit feature	Unknown	-	-	-	-	Y
364	Cut of (363)	Unknown					
365	Pit/double posthole feature or single posthole with burrow	Unknown	-	-	-	-	Y
366	Cut of (365)	Unknown					
367	Posthole feature	Unknown	-	-	-	=	Y
368	Cut of (367)	Unknown					
369	Posthole feature	Neolithic	-	-	Ceramics	Y	-
370	Cut of (369)	Neolithic					
371	Hearth feature	Unknown	-	-	-	Y	Y
372	Cut of (371)	Unknown					
373	Posthole feature	Unknown	-	-	-	-	Y
374	Cut of (373)	Unknown					
375	Posthole feature	Unknown	-	-	-	Y	Y
376	Cut of (375)	Unknown					
377	Hearth feature	Unknown	-	-	Burnt bone	-	Y
378	Cut of (377)	Unknown					
379	Linear ditch feature	Unknown	-	-	-	-	-
380	Cut of (379)	Unknown					
381	Pit feature	Neolithic	-	-	Ceramics	-	Y
382	Cut of (381)	Neolithic					
385	Pit/hearth feature	Unknown	-	-	-	Y	Y
386	Cut of (385)	Unknown					
387	Double posthole feature within PBB9	Bronze Age	-	-	-	-	Y
388	Cut of (387)	Bronze Age					
389	Posthole feature within	Bronze Age	-	-	-	-	Y

	PBB9						
390	Cut of (389)	Bronze Age					
391	Posthole feature within PBB9	Bronze Age	-	-	-	-	Y
392	Cut of (390)	Bronze Age					
393	Posthole feature within	Bronze Age	-	-	-	-	Y
20.4	PBB9	D 4					
394	Cut of (393) Posthole	Bronze Age					37
395	associated with hearth feature	Neolithic	-	-	-	-	Y
396	Cut of (395)	Neolithic					
397	Posthole associated with hearth feature	Neolithic	-	-	-	-	Y
398	Cut of (397)	Neolithic					
399	Hearth feature	Neolithic	-	-	Animal bone	Y	Y
400	Cut of (399)	Neolithic					
403	Posthole feature associated with a feature	Neolithic	-	-	-	-	Y
404	Cut of (403)	Neolithic					
405	Possible Pit feature	Unknown	-	-	-	-	Y
406	Cut of (405)	Unknown					3.7
407	Possible Posthole feature	Unknown	-	-	-	-	Y
408	Cut of (407)	Unknown					
409	Posthole feature	Unknown Unknown	-	-	-	-	-
413	Cut of (409) Hearth feature	Unknown	_	_	<u> </u>	Y	Y
414	Cut of (413)	Unknown	-		-	1	1
415	Hearth feature	Unknown	_	_	_	_	Y
416	Cut of (415)	Unknown					1
419	Posthole feature possibly double	Unknown	-	-	-	Y	Y
420	Cut of (419)	Unknown					
421	Double posthole feature	Unknown	-	-	-	Y	Y
422	Cut of (421)	Unknown					
423	Posthole feature	Unknown	-	-	-	Y	Y
424	Cut of 423	Unknown					* 7
425	Double posthole feature	Unknown	-	-	-	-	Y
426	Cut of (425)	Unknown					
427	Double posthole feature	Unknown	-	-	-	=	Y
428	Cut of (427)	Unknown					
429	Double posthole feature	Unknown	-	-	-	-	Y
430	Cut of (429)	Unknown					
431		Neolithic	-	-	Ceramics, lithics	Y	Y
432	Cut of (431)	Neolithic					

435	Pit feature	Unknown	-	-	Ceramics	-	-
436	Cut of (435)	Unknown					
437	Pit feature	Unknown	-	-	-	Y	Y
438	Cut of (437)	Unknown					
439	Hearth feature	Unknown	-	-	Burnt bone	-	Y
440	Cut of (439)	Unknown					
445	Posthole feature within PBB14	Bronze Age	-	-	-	-	Y
446	Cut of (445)	Bronze Age					
447	Linear pit slot feature	Bronze Age	-	-	-	Y	-
448	Cut of (447)	Bronze Age					
451	Posthole feature within PBB14	Bronze Age	-	-	-	-	Y
452	Cut of (451)	Bronze Age					
453	Posthole feature within PBB14	Bronze Age	-	-	-	-	-
454	Cut of (453)	Bronze Age					
455	Posthole feature	Bronze Age	-	-	-	Y	Y
456	Cut of (455)	Bronze Age					
457	Posthole feature	Bronze Age	-	-	-	-	-
458	Cut of (457)	Bronze Age					
459	Posthole feature within PBB14	Bronze Age	1	-	-	-	Y
460	Cut of (459)	Bronze Age					
461	Double posthole feature within PBB14	Bronze Age	-	-	Bone	Y	Y
462	Cut of (461)	Bronze Age					
465	Posthole feature within PBB14	Bronze Age	-	-	Ceramics, animal bone	Y	Y
466	Cut of (465)	Bronze Age					
467	Double posthole feature of PBB14	Bronze Age	-	-	Animal bone, lithic.	Y	Y
468	Cut of (467)	Bronze Age					
469	Double posthole feature of PBB14	Bronze Age	-	-	Animal bone, coarse stone.	Y	Y
470	Cut of (469)	Bronze Age					
471	Posthole feature within PBB14	Bronze Age	ı	-	-	-	Y
472	Cut of (471)	Bronze Age					
475	Pit feature within PBB14	Bronze Age	-	-	Animal bone, ceramics.	Y	Y
476	Cut of (475)	Bronze Age					
477	Pit feature within PBB14	Bronze Age	-	-	Animal bone	Y	Y
478	Cut of (477)	Bronze Age					**
479	Pit feature within PBB14	Bronze Age	-	-	Animal bone	-	Y
480	Cut of (479)	Bronze Age					
485	Pit feature	Unknown	-	-	-	-	-

486	Cut of (485)	Unknown					
487	Pit feature	Unknown	-	1	-	Y	-
488	Cut of (487)	Unknown					
489	Linear feature	Unknown	-	-	-	Y	Y
490	Cut of (489)	Unknown					
491	Posthole feature	Unknown	-	-	-	Y	Y
492	Cut of (491)	Unknown					
493	Posthole feature	Unknown	-	-	-	Y	Y
494	Cut of (493)	Unknown					
495	Posthole feature	Unknown	-	-	-	-	-
496	Cut of (495)	Unknown					
497	Posthole feature	Unknown	-	-	-	-	Y
498	Cut of (497)	Unknown					
499	Posthole	Unknown	-	_	_	Y	Y
500	feature Cut of (499)	Unknown					
500	Pit feature	Bronze Age					
505	within PBB14		-	-	-	-	_
506	Cut of (505)	Bronze Age					
509	Posthole feature within PBB14	Bronze Age	-	-	-	-	-
510	Cut of (509)	Bronze Age					
310	Posthole feature situate	Unknown	-	-	-	-	-
511	SW of PBB14						
512	Cut of (511)	Unknown					
	Posthole feature within	Bronze Age	-	-	-	Y	Y
513	PBB14 Cut of (513)	Bronze Age					
514	Pit feature	Unknown	-	-	-	Y	Y
515	within PBB14	TT 1					
516	Cut of (515) Posthole	Unknown Bronze Age	_	-			
517	feature within PBB14	8					
518	Cut of (517)	Bronze Age			-	Y	-
	Posthole feature within	Bronze Age	-	-	Ceramics	Y	Y
521	PBB13	D				-	
522	Cut of (521) Posthole	Bronze Age Bronze Age	-	-	-	-	Y
523	feature within PBB13						
524	Cut of (523)	Bronze Age					
	Posthole feature within	Bronze Age	-	-	-	-	Y
525	PBB13						
526	Cut of (525)	Bronze Age					
527	Posthole feature within PBB13	Bronze Age	-	-	-	Y	Y
528	Cut of (527)	Bronze Age					
	Posthole	Bronze Age	-	-	Ceramics	-	Y
529	feature within PBB13						
		Bronze Age					

	PBB13						
532	Cut of (531)	Bronze Age					
	Pit feature	Neolithic	-	-	Ceramics, animal bone, coarse stone,	Y	Y
533					lithic.		
534	Cut of (533)	Neolithic					
535	Pit feature	Neolithic	-	-	Ceramics, lithics	Y	Y
536	Cut of (535)	Neolithic					
541	Pit feature	Neolithic	-	-		-	-
542	Cut of (541)	Neolithic					
543	Pit feature	Unknown	-	-	-	-	-
544	Cut of (543)	Unknown					
561	Pit feature	Neolithic	-	-	Ceramics	Y	Y
562	Cut of (561)	Neolithic					
571	Pit feature	Neolithic	-	-	Ceramics, animal bone	Y	Y
572	Cut of (571)	Neolithic					
575	Pit feature	Unknown	-	-	-	-	-
576	Cut of (575)	Unknown					
577	Pit feature	Unknown	-	-	-	-	-
578	Cut of (577)	Unknown					
583	Hearth feature/ possible pit	Unknown	-	-	-	-	-
584	Cut of (583)	Unknown					
304	Possible tree bowl or pit	Cimilowii	-	-	-	Y	Y
587	feature						
588	Cut of (587)	Unknown					
589	Hearth feature	Neolithic	-	-	Ceramics	Y	Y
590	Cut of (589)	Neolithic					
591	Pit feature	Neolithic	-	-	Ceramics	Y	Y
592	Cut of (591)	Neolithic					
593	Pit feature	Neolithic	-	-	Ceramics, lithics.	Y	Y
594	Cut of (593)	Neolithic					
595	Pit feature	Neolithic	-	-	Ceramics, lithics, coarse stone.	Y	Y
596	Cut of (595)	Neolithic					
597	Pit feature	Neolithic	-	-	Ceramics, lithics, animal bone, coarse stone.	Y	Y
598	Cut of (597)	Neolithic					
599	Pit feature	Unknown	-	-	Animal bone	Y	Y
600	Cut of (599)	Unknown					
601	Pit feature	Unknown	-	-	-	-	Y
602	Cut of (601)	Unknown					
603	Pit or natural feature	Unknown	-	-	-	Y	Y
604	Cut of (603)	Unknown					
501	Posthole	Unknown	-	_	-	Y	-
607	feature						
608	Cut of (607)	Unknown				- 	
615	Pit feature	Neolithic	-	-	Ceramics	-	Y
616	Cut of (615)	Neolithic					
	Posthole feature associated with	Unknown	-	-	-	-	-
617	(615)						
618	Cut of (617)	Unknown				-	
619	Posthole feature	Unknown	-	-	-	-	-

	associated with						
	(615)						
620	Cut of (619)	Unknown					
	Posthole	Unknown	-	-	-	-	-
	feature associated with						
621	(615)						
622	Cut of (621)	Unknown					
	Possible	Unknown	-	-	-	-	Y
623	posthole feature						
624	Cut of (623)	Unknown					
- 021	Pit/posthole	Unknown	-	-	-	Y	Y
625	feature						
626	Cut of (625)	Unknown				77	
627	Posthole feature	Unknown	-	-	-	Y	-
628	Cut of (627)	Unknown					
631	Hearth feature	Unknown	-	-	-	-	Y
632	Cut of (631)						
	Double	Unknown	-	-	-	Y	-
	posthole feature within						
641	PBB2						
642	Cut of (641)	Unknown					
	Double	Early	-	-	-	-	-
	posthole	Medieval					
647	feature within PBB2						
047	Cut of (647)	Early					
648	, ,	Medieval					
	Double	Early	-	-	-	Y	-
	posthole feature within	Medieval					
649	PBB2						
	Cut of (649)	Early					
650	Double	Medieval Early					
	posthole	Medieval	-	-	-	-	-
	feature within						
651	PBB2						
652	Cut of (651)	Ea r ly Medieval					
032	Double	Early	-	-	_	Y	-
	posthole	Medieval					
(50	feature within						
653	PBB2 Cut of (653)	Early					
654	Cut 01 (033)	Medieval					
	Double	Early	-	-	-	Y	-
	posthole	Medieval					
655	feature within PBB2						
033	Cut of (655)	Early					
656		Medieval					
	Double	Early	-	-	-	Y	-
	posthole feature within	Medieval					
657	PBB2						
	Cut of (657)	Early					
658	D41 1	Medieval					
	Posthole feature within	Unknown	-	-	-	-	-
659	PBB2						
660	Cut of (659)	Unknown					
661	Posthole	Early	-	-	-	-	-

	feature within PBB1	Medieval					
662	Cut of (661)	Ea r ly Medieval					
002	Posthole	Unknown	_	_	_	_	_
	feature within	Cimilowii					
663	PBB1						
664	Cut of (663)	Unknown					
	Posthole	Early	-	-	-	Y	-
	feature within	Medieval					
665	PBB1 Cut o (665)	Early					
666	Cut 0 (003)	Medieval					
	Posthole	Early	-	-	-	Y	-
	feature within	Medieval					
667	PBB1						
668	Cut of (667)	Early Medieval					
000	Posthole	Early	_		_	Y	_
	feature within	Medieval	_		_	1	_
669	PBB1						
	Cut of (669)	Early					
670	D 1 1	Medieval					
	Posthole feature within	Early Medieval	-	-	-	Y	-
671	PBB1	Medievai					
0/1	Cut of (671)	Early					
672		Medieval					
	Posthole	Early	-	-	-	-	-
	feature within	Medieval					
673	PBB1	T1					
674	Cut of (673)	Early Medieval					
0/4	Posthole	Early	_	_	_	Y	_
	feature within	Medieval					
675	PBB1						
47.4	Cut of (675)	Early					
676	Posthole	Medieval				Y	_
	feature within	Early Medieval	-	-	-	1	-
677	PBB1	1.10die van					
	Cut of (677)	Early					
678		Medieval					
	Posthole	Early	-	-	-	-	-
679	feature within PBB1	Medieval					
017	Cut of (679)	Early					
680		Medieval					
	Posthole	Unknown	-	-	-	-	-
681	feature	TT 1					
682	Cut of (681)	Unknown					
	Posthole feature	Early Medieval	-	-	-	-	-
683	associated	ivicule v ai					
	Cut of (683)	Early					
684		Medieval					
685	Hearth feature	Unknown	-	-	-	-	-
686	Cut of (685)	Unknown				••	
695	Hearth feature	Unknown	-	-	-	Y	Y
696	Cut of (695)	Unknown				* 7	
705	Pit feature	Unknown	-	-	-	Y	-
706	Cut of (705)	Unknown				V	
707	Pit feature	Unknown	-	-	-	Y	-
708	Cut of (707)	Unknown				Y	Y
717	Pit feature	Unknown	-	-	-	1	1

718	Cut of (717)	Unknown					
/10	Pit or tree bowl	Unknown	_	_	_	_	_
719	feature	0111110 1111					
720	Cut of (719)	Unknown					
721	Pit feature	Unknown	-	-	-	Y	-
722	Cut of (721)	Unknown					
723	Pit/Natural	Unknown	-	-	-	Y	-
724	Cut of (723)	Unknown					
727	Pit feature	Unknown	-	-	-	-	-
728	Cut of (727)	Unknown					
731	Pit feature	Unknown	-	-	-	-	-
732	Cut of (731)	Unknown					
	Posthole	Unknown	-	-	-	Y	-
737	feature						
738	Cut of (737)	Unknown					
720	Posthole	Unknown	-	-	-	-	-
739	feature	Unknown					
740	Cut of (739) Posthole	Unknown	_	_	_	_	_
741	feature	Ulikilowii	-	-	-	-	-
742	Cut of (741)	Unknown					
743	Pit feature	Unknown	_	_	-	Y	Y
744	Cut of (743)	Unknown					-
745	Pit feature	Unknown	_	_	_	_	Y
746	Cut of (745)	Unknown					
7 10	Possible	Unknown	_	_	_	_	_
	posthole						
747	feature						
748	Cut of (747)	Unknown					
749	Pit feature	Neolithic	-	-	Ceramics	Y	Y
750	Cut of (749)	Neolithic					
751	Pit feature	Unknown	-	-	-	-	-
752	Cut of (751)	Unknown					
	Possible pit	Unknown	-	-	=	-	-
753	feature	TT 1					
754	Cut of (754)	Unknown					
755	Pit feature	Unknown	-	-	-	-	-
756	Cut of (755)	Unknown Unknown	_				_
757	Pit feature		-	-	=	-	-
758	Cut of (757)	Unknown					
759	Pit feature	Unknown	-	-	=	-	-
760	Cut of (759)	Unknown					
761	Irregular feature	Unknown	-	-	-	-	-
762	Cut of (761)	Unknown					
763	Possible pit	Unknown	_	_	-	Y	Y
764	Cut of (763)	Unknown				-	_
765	Possible hearth	Neolithic	-	-	-	-	-
766	Cut of (765)	Neolithic					
700	Possible	Neolithic	_	_	_	_	_
767	posthole						
768	Cut of (767)	Neolithic					
	Possible	Neolithic	-	-	-	-	-
769	posthole						
770	Cut of (769)	Neolithic					
	Possible	Neolithic	-	-	-	-	-
774	posthole or						
771	natural hollow	Neolithic				 	
772	Cut of (771)	Neolithic		_			
	Docarbio						
	Possible posthole or	Neolitnic	-	-			
773	Possible posthole or natural hollow	Neolitnic	-	-			

774	Cut of (773)	Neolithic					
779	Pit feature	Neolithic	-	-			
780	Cut of (779)	Neolithic					
783	Pit feature	Neolithic	-	_	Ceramics, lithics	Y	Y
784	Cut of (783)	Neolithic			,		
785	Pit feature	Unknown	-	-	-	Y	Y
786	Cut of (785)	Unknown					
791	Pit feature	Unknown	-	-	-	Y	Y
792	Cut of (791)	Unknown					
793	Pit feature	Unknown	-	-	-	-	_
794	Cut of (793)	Unknown					1
797	Posthole feature within PBB15	Neolithic	-	-	-	-	-
798	Cut of (797)	Neolithic					
	Hearth feature	Neolithic	-	-	Ceramics, lithics,	Y	Y
799	within PBB15				animal bone		
800	Cut of (799)	Neolithic					
801	Posthole feature within PBB15	Neolithic	-	-	-	Y	-
802	Cut of (801)	Neolithic					
803	Posthole feature within PBB15	Neolithic	-	-	bone	-	-
804	Cut of (803)	Neolithic					
807	Pit feature within PBB15	Neolithic	-	-	-	-	-
808	Cut of (807)	Neolithic					
	Pit feature	Neolithic	-	-	-	-	-
809	within PBB15	37 111					
810	Cut of (809)	Neolithic					
811	Pit feature within PBB15	Neolithic	-	-	-	-	-
812	Cut of (811)	Neolithic					+
851	Posthole feature	Unknown	-	-	-	-	-
852	Cut of (851)	Unknown					
853	Pit feature	Neolithic	-	-	_	Y	Y
854	Cut of (853)	Neolithic					
861	Pit feature	Unknown	-	-	_	Y	_
862	Cut of (861)	Unknown					
869	Pit feature	Unknown	-	-	-	-	-
870	Cut of (869)	Unknown					
3,0	Posthole	Unknown	-	-	_	-	-
871	feature						
872	Cut of (871)	Unknown					
899	Pit feature	Neolithic	-	-	Ceramics	Y	Y
900	Cut of (899)	Neolithic					
901	Pit feature	Unknown	-	-	-	-	-
902	Cut of (901)	Unknown					
907	Hearth feature	Unknown	-	-	Ceramics, lithics	Y	Y
908	Cut of (907)	Unknown					
911	Pit/posthole feature	Unknown	-	-	-	-	-
912	Cut of (911)	Unknown					
913	Pit feature	Unknown	-	-	-	-	-
914	Cut of (913)	Unknown					
915	Pit feature	Unknown	-	-	-	-	-
916	Cut of (915)	Unknown					
	Posthole	Neolithic	-	-	Lithics	Y	Y
921	feature						

922	Cut of (921)	Neolithic					
722	Posthole	Unknown	-	_	-	-	_
923	feature						
924	Cut of (923)	Unknown					
	Possible Pit	Unknown	-	-	-	Y	Y
925	feature						
926	Cut of (925)	Unknown					
0.07	Linear	Unknown	-	-	-	Y	Y
927	Posthole Slot	Unknown					
928	Cut of (927) Posthole	Unknown	_		_		_
931	feature	Clikilowii	-	-	-	-	-
932	Cut of (931)	Unknown					
732	Posthole	Unknown	-		-	_	-
933	feature						
934	Cut of (933)	Unknown					
	Posthole	Unknown	-	-	-	-	-
935	feature						
936	Cut of (935)	Unknown					
937	Pit feature	Unknown	-	-	-	Y	Y
938	Cut of (937)	Unknown					
939	Pit feature	Unknown	-	-	-	-	-
940	Cut of (939)	Unknown					
0.41	Posthole	Unknown	-	-	-	Y	Y
941	feature Cut of (941)	Unknown					
942	Pit feature	Unknown	_	_	Burnt bone	Y	Y
943	Cut of (943)	Unknown	-		Durit bone	1	1
944	Pit feature	Unknown	_		_	Y	Y
945	Cut of (945)	Unknown	-	-	-	1	1
946	Pit feature	Unknown	_	_	_	_	_
947	Cut of (947)	Unknown	-	-	-	_	-
946	Pit feature	Neolithic	_		Ceramics, lithics,	Y	Y
949	Tit Teature	recontine			hazelnut	1	1
950	Cut of (949)	Neolithic					
	Probably	Unknown	-	-	-	Y	Y
	double						
	posthole						
953							
954	feature	TT 1					
-	Cut of (953)	Unknown				V	
955	Cut of (953) Pit feature	Unknown	-	-	-	Y	-
955 956	Cut of (953) Pit feature Cut of (955)	Unknown Unknown			-		
955 956 957	Cut of (953) Pit feature Cut of (955) Pit feature	Unknown Unknown Unknown	-	-	-	Y	- Y
955 956 957 958	Cut of (953) Pit feature Cut of (955) Pit feature Cut of (957)	Unknown Unknown Unknown Unknown			-	Y	Y
955 956 957 958 959	Cut of (953) Pit feature Cut of (955) Pit feature Cut of (957) Hearth feature	Unknown Unknown Unknown Unknown Unknown			-		
955 956 957 958 959 960	Cut of (953) Pit feature Cut of (955) Pit feature Cut of (957) Hearth feature Cut of (959)	Unknown Unknown Unknown Unknown Unknown Unknown	-	-		Y	Y
955 956 957 958 959 960 961	Cut of (953) Pit feature Cut of (955) Pit feature Cut of (957) Hearth feature Cut of (959) Pit feature	Unknown Unknown Unknown Unknown Unknown Unknown Unknown			-	Y	Y
955 956 957 958 959 960	Cut of (953) Pit feature Cut of (955) Pit feature Cut of (957) Hearth feature Cut of (959) Pit feature Cut of (961)	Unknown Unknown Unknown Unknown Unknown Unknown Unknown Unknown Unknown	-	-	-	Y Y Y	Y Y
955 956 957 958 959 960 961 962	Cut of (953) Pit feature Cut of (955) Pit feature Cut of (957) Hearth feature Cut of (959) Pit feature Cut of (961) Posthole	Unknown Unknown Unknown Unknown Unknown Unknown Unknown	-	-		Y	Y
955 956 957 958 959 960 961 962	Cut of (953) Pit feature Cut of (955) Pit feature Cut of (957) Hearth feature Cut of (959) Pit feature Cut of (961) Posthole feature	Unknown Unknown Unknown Unknown Unknown Unknown Unknown Unknown Unknown	-	-	-	Y Y Y	Y Y
955 956 957 958 959 960 961 962 963 964	Cut of (953) Pit feature Cut of (955) Pit feature Cut of (957) Hearth feature Cut of (959) Pit feature Cut of (961) Posthole feature Cut of (963)	Unknown	-	-	-	Y Y Y	Y Y
955 956 957 958 959 960 961 962 963 964 965	Cut of (953) Pit feature Cut of (955) Pit feature Cut of (957) Hearth feature Cut of (959) Pit feature Cut of (961) Posthole feature Cut of (963) Pit feature	Unknown	-	-	-	Y Y Y	Y Y -
955 956 957 958 959 960 961 962 963 964 965 966	Cut of (953) Pit feature Cut of (955) Pit feature Cut of (957) Hearth feature Cut of (959) Pit feature Cut of (961) Posthole feature Cut of (963) Pit feature Cut of (965)	Unknown	-	-	-	Y Y Y	Y Y -
955 956 957 958 959 960 961 962 963 964 965 966 969	Cut of (953) Pit feature Cut of (955) Pit feature Cut of (957) Hearth feature Cut of (959) Pit feature Cut of (961) Posthole feature Cut of (963) Pit feature Cut of (965) Pit feature	Unknown	-		-	Y Y Y	Y Y
955 956 957 958 959 960 961 962 963 964 965 966 969 970	Cut of (953) Pit feature Cut of (955) Pit feature Cut of (957) Hearth feature Cut of (959) Pit feature Cut of (961) Posthole feature Cut of (963) Pit feature Cut of (965) Pit feature Cut of (965) Pit feature Cut of (969)	Unknown	-	-	-	Y Y Y	Y Y
955 956 957 958 959 960 961 962 963 964 965 966 969 970 973	Cut of (953) Pit feature Cut of (955) Pit feature Cut of (957) Hearth feature Cut of (959) Pit feature Cut of (961) Posthole feature Cut of (963) Pit feature Cut of (965) Pit feature Cut of (965) Pit feature Cut of (969) Pit feature	Unknown	-		-	Y Y Y	Y Y
955 956 957 958 959 960 961 962 963 964 965 966 969 970 973 974	Cut of (953) Pit feature Cut of (955) Pit feature Cut of (957) Hearth feature Cut of (959) Pit feature Cut of (961) Posthole feature Cut of (963) Pit feature Cut of (965) Pit feature Cut of (969) Pit feature Cut of (969) Cut of (973)	Unknown	-		Ceramics	Y Y	Y Y Y
955 956 957 958 959 960 961 962 963 964 965 966 969 970 973 974 975	Cut of (953) Pit feature Cut of (955) Pit feature Cut of (957) Hearth feature Cut of (959) Pit feature Cut of (961) Posthole feature Cut of (963) Pit feature Cut of (965) Pit feature Cut of (969) Pit feature Cut of (973) Pit feature	Unknown	-	-	-	Y Y Y	Y Y
955 956 957 958 959 960 961 962 963 964 965 966 969 970 973 974 975 976	Cut of (953) Pit feature Cut of (955) Pit feature Cut of (957) Hearth feature Cut of (959) Pit feature Cut of (961) Posthole feature Cut of (963) Pit feature Cut of (965) Pit feature Cut of (969) Pit feature Cut of (973) Pit feature Cut of (973) Pit feature Cut of (975)	Unknown Neolithic Neolithic	-	-	- Ceramics	Y Y Y	Y Y Y Y
955 956 957 958 959 960 961 962 963 964 965 966 969 970 973 974 975 976	Cut of (953) Pit feature Cut of (955) Pit feature Cut of (957) Hearth feature Cut of (959) Pit feature Cut of (961) Posthole feature Cut of (963) Pit feature Cut of (965) Pit feature Cut of (969) Pit feature Cut of (973) Pit feature Cut of (973) Pit feature Cut of (975) Pit feature	Unknown Neolithic Neolithic Neolithic	-		Ceramics	Y Y	Y Y Y
955 956 957 958 959 960 961 962 963 964 965 966 969 970 973 974 975 976	Cut of (953) Pit feature Cut of (955) Pit feature Cut of (957) Hearth feature Cut of (959) Pit feature Cut of (961) Posthole feature Cut of (963) Pit feature Cut of (965) Pit feature Cut of (969) Pit feature Cut of (973) Pit feature Cut of (973) Pit feature Cut of (975)	Unknown Neolithic Neolithic	-	-	- Ceramics	Y Y Y	Y Y Y Y

980	Cut of (979)	Unknown					
	Posthole	Unknown	-	-	-	-	-
981	feature						
982	Cut of (981)	Unknown					
983	Posthole feature	Unknown	-	-	-	-	-
984	Cut of (983)	Unknown					
995	Pit feature	Unknown	-	_	-	_	-
996	Cut of (995)	Unknown					
	Posthole	Unknown	-	-	-	-	-
999	feature						
1000	Cut of (999)	Unknown					
1005	Linear Pit	Unknown	-	-	-	-	-
1006	Cut of (1005)	Unknown					
1009	Pit feature	Neolithic	-	-	Ceramics, lithics	Y	Y
1010	Cut of (1009)	Neolithic					
1011	Posthole feature	Unknown	-	-	-	-	-
1011	Cut of (1011)	Unknown					
1012	Pit feature	Neolithic	_	_	Ceramics,	Y	Y
1013	Tit Teature	reomme			animal bone	1	1
1014	Cut of (1013)	Neolithic					
	Posthole	Early	-	-	-	-	Y
	feature within	Medieval					
1015	SFB1	T7l					
1016	Cut of (1015)	Early Medieval					
1010	Posthole	Early	-		-	_	Y
	feature within	Medieval					
1017	SFB1						
	Cut of (1017)	Early					
1018	D 4 1	Medieval					Y
	Posthole feature within	Early Medieval	-	-	-	-	Y
1019	SFB1	Wedlevar					
	Cut of (1019)	Early					
1020		Medieval					
	Posthole	Early	-	-	Ceramics	-	Y
1021	feature within SFB3	Medieval					
1021	Cut of (1021)	Early					
1022	Cut 01 (1021)	Medieval					
	Posthole	Early	-	-	-	-	Y
	feature within	Medieval					
1025	SFB2	T: 1					
1026	Cut of (1025)	Early Medieval					
1020	Clay deposit	Early			_	Y	Y
1027	SFB4	Medieval				-	•
	Posthole	Early	-	-	-	-	-
	feature within	Medieval					
1028	SFB4	F 1					
1020	Cut of (1029)	Early Medieval					
1029	Posthole	Early	_	_	_	_	_
	feature within	Medieval					
1030	SFB4						
	Cut of (1031)	Early				. <u></u>	
1031	D. 1. 1	Medieval					
	Posthole	Early Madiaval	-	-	-	-	-
1032	feature within SFB5	Medieval					
1034	Cut of (1033)	Early			+		
1033	320 02 (1000)	Medieval					
1034	Posthole	Early	-	-	-	-	-

	feature within	Medieval					
	SFB3 Cut of (1034)	Early					
1035	` ,	Medieval					
	Posthole feature within	Early Medieval	-	-	-	-	-
1036	SFB5						
1037	Cut of (1036)	Early Medieval					
	Clay floor	Early	-	-			
1038	within SFB5 Posthole	Medieval Early			_	_	Y
1041	feature within SFB6	Medieval					1
1042	Cut of (1041)	Early Medieval	-	-			
1012	Posthole	Early					
1045	feature within SFB5	Medieval					
1046	Posthole feature within PBB1	Early Medieval	-	-	-	-	-
1047	Cut of (1046)	Early Medieval					
1048	Posthole feature within PBB1	Early Medieval	-	=	-	-	-
1040	Cut of (1048)	Early					
1049	Posthole	Medieval Early	-	-	_	-	-
1050	feature within PBB1	Medieval					
1051	Cut of (1050)	Early Medieval					
1052	Posthole feature within PBB1	Early Medieval	-	-	-	-	-
1053	Cut of (1052)	Early Medieval					
1054	Posthole feature within PBB1	Early Medieval	-	-	-	Y	-
1055	Cut of (1054)	Early Medieval					
1056	Posthole feature within PBB1	Early Medieval	-	-	-	-	-
1057	Cut of (1056)	Early Medieval					
	Posthole feature within	Early Medieval	-	-	-	Y	-
1058	PBB1 Cut of (1058)	Early					
1059	Posthole feature within	Medieval Early Medieval	-	-	-	-	-
1060	PBB1 Cut of (1061)	Early Medieval					
1001	Posthole feature within	Early Medieval	-	-	-	-	-
1062	PBB1 Cut of (1062)	Early					
1063	Posthole	Medieval Early	_	_	_	_	_
1064	feature within PBB1	Medieval	-	=	_	_	_

	Cut of (1064)	Early		_	<u> </u>		
1065	Cut of (1004)	Medieval	_	_			
	Double pit	Early			lithics, coarse	Y	-
1044	feature within	Medieval			stone		
1066	PBB1	T71					
1067	Cut of (1066)	Early Medieval	-	-			
1007	Posthole	Early			-	-	-
	feature within	Medieval					
1068	PBB1						
40.60	Cut of (1068)	Early	-	-			
1069	Posthole	Medieval					
	feature within	Early Medieval			-	-	-
1070	PBB1	ivicale v ai					
	Cut of (1070)	Early	-	-			
1071		Medieval					
4072	Posthole	Early			-	-	-
1072	feature	Medieval					
1073	Cut of (1072)	Early Medieval	-	-			
1075	Posthole	Early			-	_	_
1074	feature	Medieval					
	Cut of (1074)	Early	-	-			
1075	D 1 1	Medieval					
1076	Posthole feature	Early Medieval			lithics	-	-
1070	Cut of (1076)	Early	_				
1077	Cut 01 (1070)	Medieval					
	Posthole fill	Early					
1078		Medieval					
	Posthole	Early	-	-	-	-	Y
1079	feature	Medieval					
1080	Cut of (1080)	Early Medieval					
1000	Posthole	Early	_	_	_	Y	_
	feature within	Medieval				_	
1081	PBB2						
4000	Cut of (1081)	Early					
1082	Pit feature	Medieval Early	_	_	_	_	_
1083	within PBB2	Medieval	-	-	-	-	-
1003	Cut of (1083)	Early					
1084	, ,	Medieval					
	Double	Early	-	-	-	-	-
	posthole	Medieval					
1085	feature within PBB2						
1003	Cut of (1085)	Early					
1086		Medieval	<u> </u>				
	Double	Early	-	-	-	Y	-
	posthole	Medieval					
1091	feature within PBB2						
1091	Cut of (1091)	Early					
1092	500 01 (1071)	Medieval					
	Double	Early	-	-	-	Y	-
	posthole	Medieval					
1002	feature within PBB2						
1093	Cut of (1093)	Early					
1094	Cut 01 (1073)	Medieval					
	Double	Early	-	-	-	Y	Y
	posthole	Medieval					
4005	feature within						
1095	PBB2 Cut of (1095)	Early			 		
1096	Cut 01 (1093)	тапу					

		Medieval					
	Double	Early	-	-	-	-	-
	posthole	Medieval					
1007	feature within PBB2						
1097	Cut of (1097)	Early					
1098	Cut of (1057)	Medieval					
	Posthole	Mesolithic	-	-	-	Y	-
	feature within						
1099	PBB3						
1100	Cut of (1099)	Mesolithic					
	Posthole	Unknown	-	-	-	-	-
1101	feature	TT 1					
1102	Cut of (1101)	Unknown					
1103	Clay layer in (049)	Unknown			-	-	-
1103	Clay layer in	Unknown			_	_	_
1104	(049)	Chinown					
	Clay layer in	Unknown			-	-	-
1105	(049)						
	Posthole	Early	-	-			
1106	feature	Medieval					
1107	Cut of (1106)	Early Medieval					
1107	Posthole	Early	-		_	_	_
	feature within	Medieval	_	-	-	_	-
1108	PBB4	ivicale v ai					
	Cut of (1108)	Early					
1109	, ,	Medieval					
	Posthole	Early	-	-	-	-	-
	feature within	Medieval					
1110	PBB4	г 1					
1111	Cut of (1110)	Early Medieval					
1111	Posthole	Early	_		_	_	_
	feature within	Medieval					
1112	PBB4						
	Cut of (1112)	Early					
1113		Medieval					
	Posthole	Early	-	-	-	Y	-
1114	feature within PBB4	Medieval					
1114	Cut of (1114)	Early					
1115	Cut of (1111)	Medieval					
	Posthole	Early	-	-	-	Y	-
	feature within	Medieval					
1116	PBB4						
1117	Cut of (1116)	Early					
1117	Posthole	Medieval Early	-	_	_	Y	_
	feature within	Medieval	-	-	_	1	_
1118	PBB4						
	Cut of (1118)	Early					
1119		Medieval					
	Posthole	Early	-	-	-	-	-
1120	feature within	Medieval					
1120	PBB4 Cut of (1120)	Early				+	
1121	Cut 01 (1120)	Medieval					
	Posthole	Early	-	-	-	-	-
1121		Medieval					
1121	feature within	Triceic vai	1				
1122	PBB4					<u> </u>	
1122		Early					
	PBB4 Cut of (1122)	Early Medieval					
1122	PBB4	Early	-	-	-	Y	-

	,		1		_	•	1
	Cut of (1124)	Early					
1125	D 1 1	Medieval					
	Posthole	Early	-	-	-	Y	-
1126	feature within	Medieval					
1126	PBB4	Б. 1					
1127	Cut of (1126)	Early					
1127	Posthole	Medieval				Y	Y
	feature within	Early Medieval	-	-	-	Y	Y
1128	PBB4	Medievai					
1120	Cut of (1128)	Early					
1129	Cut 01 (1126)	Medieval					
1127	Triple posthole	Early	_		Loom weight	Y	
	feature within	Medieval	-	-	Loom weight	1	-
1130	PBB4	wicchevai					
1130	Cut of (1130)	Early					
1131	Cut 01 (1130)	Medieval					
1131	Posthole	Early	_	_	_	_	_
	feature within	Medieval					
1132	PBB4	1.10010 (111					
1132	Cut of (1132)	Early					
1133	000 (1102)	Medieval					
1100	Posthole	Early	_	-	_	_	_
	feature within	Medieval					
1136	PBB4						
	Cut of (1136)	Early					
1137	Gut 01 (1130)	Medieval					
1157	Posthole	Early	_	-	_	_	_
	feature within	Medieval					
1138	PBB4						
	Cut of (1138)	Early					
1139		Medieval					
	Double	Unknown		_	-	-	-
	pit/posthole						
1140	feature						
1141	Cut of (1140)	Unknown					
	Posthole	Early	-	-			
	feature within	Medieval					
1142	SFB2						
	Cut of (1142)	Early					
1143	,	Medieval					
	Possible Floor	Early					
1144	debris PBB4	Medieval					
	Posthole	Early	-	-	-	Y	-
	feature within	Medieval					
	fenceline N of						
1145	PBB1						
	Cut of (1145)	Early					
1146		Medieval					
	Posthole	Early	-	-	-	-	-
	feature within	Medieval					
	fenceline N of						
1147	PBB1						
44.00	Cut of (1147)	Early					
1148	72	Medieval					
	Posthole	Early	-	-	-	-	-
	feature within	Medieval					
1140	fenceline N of						
1149	PBB1	171-					
1150	Cut of (1149)	Early Modioval					
1150	Posthole	Medieval			+		
		Early Modioval	-	-	-	-	-
	feature within fenceline N of	Medieval					
1151	PBB1						
1131	Cut of (1151)	Early					
1152	Cut 01 (1131)	Medieval					
1134	ı	1.1CGIC v ai	l		1		

					T		
	Posthole	Early	-	-	-	-	-
	feature within	Medieval					
	fenceline N of						
1153	PBB1						
	Cut of (1153)	Early					
1154	Cut 01 (1133)	Medieval					
1134	D 1 1						
	Posthole	Early	-	-	-	-	-
	feature within	Medieval					
	fenceline N of						
1155	PBB1						
	Cut of (1155)	Early					
1156	Gut 01 (1133)	Medieval					
1130	Posthole						
		Early	-	-	-	-	-
	feature	Medieval					
	associated with						
1157	PBB5						
	Cut of (1157)	Early					
1158	\ /	Medieval					
1130	Hearth deposit	Early	-			Y	Y
1171	r rearui deposit				-	1	1
1161	D 1 1	Medieval					
	Posthole	Iron Age	-	-	-	-	Y
1162	feature		<u> </u>				
1163	Cut of (1162)	Iron Age					
1100	Posthole	Iron Age	 _ 	_	_	_	Y
1164		Hon Age	_	-	-	-	1
1164	feature	т .	-				
1165	Cut of (1164)	Iron Age					
	Posthole	Iron Age	-				
1168	feature	U					
1169	Cut of (1168)	Iron Age					
1109	Posthole		_				Y
4450		Iron Age	-	-	-	-	Y
1170	feature						
1171	Cut of (1170)	Iron Age	<u> </u>		<u> </u>		
	Posthole	Unknown	-	-	-	-	Y
1172	feature						
1173	Cut of (1172)	Unknown					
11/3							37
	Posthole	Iron Age	-	-	-	-	Y
	feature within						
1174	PBB6						
1175	Cut of (1174)	Iron Age					
	Posthole	Iron Age	_	_	_	_	Y
	feature within	mon nge	-	-	_	_	1
4474							
1176	PBB6						
1177	Cut of (1176)	Iron Age					
	Posthole	Early	-	_	-	-	Y
1178	feature	Medieval					
1170	Cut of (1178)	Early					
1170	Cut 01 (11/0)						
1179	P 11	Medieval					
	Double	Iron Age	-	-	-	-	Y
	posthole						
	feature within						
1180	PBB6						
1181	Cut of (1180)	Iron Age					
1101			+ -		a		v
4400	Pit feature	Neolithic	-	-	ceramics	-	Y
1182	within PBB8						
1183	Cut of (1182)	Neolithic			<u></u>		
	Pit feature	Neolithic	-	-			
1184	within PBB8						
	Cut of (1184)	Unknown					
1185	` '						
	Posthole	Unknown	-	-	-	-	-
	feature within						
1186	PBB6						
1187	Cut of (1186)	Unknown					
	Pit feature	Neolithic			ceromics		Y
1189			-	-	ceramics	-	1
1190	Cut of (1189)	Neolithic	<u> </u>				
1191	Cut of (123)	Neolithic					
11/1	> == (120)		Ì		1		

1192	Pit feature	Neolithic	-	_	ceramics	_	_
1193	Cut of (1192)	Neolithic					
1194	Posthole feature within PBB8	Neolithic	-	-	-	-	Y
1195	Cut of (1194)	Neolithic					
1196	Posthole feature within PBB8	Neolithic	-	-	-	Y	Y
1197	Cut of (1196)	Neolithic					
1201	Posthole feature within PBB9	Bronze Age	-	-	-	-	Y
1202	Cut of (1201)	Bronze Age					
1203	Posthole feature within PBB9	Bronze Age	-	=	ceramics	Y	Y
1204	Cut of (1203)	Bronze Age					
1205	Posthole feature	Neolithic	-	-	-	-	-
1206	cut of (1205)	Neolithic					
1207	Posthole feature associated with PBB14	Bronze Age	-	-	-	Y	Y
1208	Cut of (1207)	Bronze Age					
1209	Pit feature within PBB14	Bronze Age	-	-	Burnt bone	-	-
1210	Cut of (1209)	Bronze Age					
1211	Posthole/pit feature	Unknown	-	-	-	-	-
1212	Cut of (1211)	Unknown					
1213	Pit feature	Unknown	-	-	-	-	-
1214	Cut of (1213)	Unknown					
1215	Linear ditch feature	Unknown	-	-	Ceramics, lithics	-	Y
1216	Cut of (1215)	Unknown					
1219	Posthole feature	Unknown	-	-	-	-	-
1220	Cut of (1219)	Unknown					
1221	Posthole feature	Unknown	-	-	-	-	-
1222	Cut of (1221)	Unknown					

Table 11.Finds Register

Find No.	Context	Material	Provisional Date	Description
1	019	Agate	-	
2	017	Daub	A-S	
3	017	Daub	A-S	
4	017	Daub	A-S	
5	017	Daub	A-S	
6	015	Tooth	A-S	
7	015	Daub	A-S	
8	017	Agate	-	
9	017	Pot	A-S	
10	067	Pot	A-S	
11	103	Flint	Neo.	
12	335	Pot	-	
13	335	Pot	-	
14	335	Pot	_	
15	335	Pot	-	
16	335	Pot	_	
17	335	Pot	-	
18	335	Pot	-	
19	335	Pot	-	
			-	
20	335 335	Pot Pot		
22	335	Pot	-	
23	335	Pot	-	
24	335	Pot	-	
25	335	Pot	-	
26	381	Pot	-	
27	001	Lithic	Neo.	
28	Unstrat.	Lithic	Neo.	
29	973	Pot	Neo.	
30	Unstrat.	Bayonet	Modern	
31	Unstrat.	Lithic	Neo.	
32	Unstrat.	Lithic	Neo.	
33	015	Daub	A-S	
34	015	Bone/Teeth	A-S	
35	015	Flint	A-S	
36	015	Metal	A-S	
37	015	Pot	A-S	
38	015	Pot	A-S	
39	015	Pot	A-S	
40	015	Pot	A-S	
41	015	Pot	A-S	
42	015	Pot	A-S	
43	015	Fired Clay	A-S	
44	017	Daub	A-S	
45	017	Fired Clay	A-S	
46	017	Bone/Teeth	A-S	
47	017	Pot	A-S A-S	
48	017	Pot	A-S	
49	017	Pot	A-S A-S	
50	017	Pot		
			A-S	
51	017	Pot	A-S	
52	017	Pot	A-S	
53	019	Daub	A-S	
54	019	Slag	A-S	
55	019	Metal	A-S	
56	019	Lithic	A-S	
57	019	Bone/Teeth	A-S	
58	019	Pot	A-S	
59	019	Pot	A-S	
60	063	Pot	A-S	
61	063	Loom frags	A-S	
			A-S	
62	063	Loom frags	Λ - δ	

Find No.	Context	Material	Provisional Date	Description
64	063	Loom frags	A-S	
65	063	Loom frags	A-S	
66	063	Loom frags	A-S	
67	063	Loom frags	A-S	
68	063	Loom frags	A-S	
69	063	Loom frags	A-S	
70	063	Loom frags	A-S	
71	063	Loom frags	A-S	
72	063	Loom frags	A-S	
73	063	Loom frags	A-S	
74	063	Loom frags	A-S	
75	167	Slag	A-S	
76	063	Loom frags	A-S	
77	167		A-S	
		Daub		
78	063	Loom frags	A-S	
79	167	Unfired Clay	A-S	
80	063	Daub	A-S	
81	167	Daub	A-S	
82	167	Bone	A-S	
83	167	Slag/Glass?	A-S	
84	063	Pot	A-S	
85	167	Fired Clay	A-S	
86	063	Bone	A-S	
87	063	Unfired Clay	A-S	
88	063	Pot	A-S	
89	167	Pot	A-S	
90	063	Pot	A-S	
91	063	Pot	A-S	
92	063		A-S	
		Metal		
93	063	Metal	A-S	
94	063	Metal	A-S	
95	063	Metal	A-S	
96	063	Glass	A-S	
97	167	Metal	A-S	
98	063	Loom weights	A-S	
99	063	Unfired Clay	A-S	
100	063	Unfired Clay	A-S	
101	063	Unfired Clay	A-S	
102	063	Unfired Clay	A-S	
103	1066	Coarse stone	A-S	
104	Floor PBB1	Pot	A-S	
105	121	Pot	-	
106	121	Pot	-	
107	121	Bone		
108	121	Teeth	-	
			-	
109	121	Unfired Clay	-	
110	121	Pot	-	
111	121	Metal	-	
112	015	Coarse stone	A-S	
113	015	Coarse stone	A-S	
114	015	Coarse stone	A-S	
115	017	Coarse stone	A-S	
116	017	Coarse stone	A-S	
117	187	Pot	A-S	
118	167	Metal	A-S	
119	167	Metal	A-S	
120	167	Pot	A-S	
121	167	Bone	A-S	
122	167	Bone	A-S	
123	167	Bone	A-S	
	167	Bone	<u> </u>	
124 125			A-S	
	167	Bone	A-S	
126	167	Pot	A-S	
127	167	Metal	A-S	

Find No.	Context	Material	Provisional Date	Description
128	167	Metal	A-S	
129	167	Metal	A-S	
130	167	Bone	Modern?	
131	281	loom weight	A-S	
132	281	Daub	A-S	
133	281	Pot	A-S	
134	281	Pot	A-S	
135	281	Pot	A-S	
136	281	Pot	A-S	
137	281	Pot	A-S	
138	281	Pot	A-S	
139	281	Pot	A-S	
140	281	Pot	A-S	
141	281	Pot	A-S	
142	281	Pot	A-S	
143	281	Pot	A-S	
144	281	Agate	A-S	
145	281	Daub	A-S	
146	281	Daub	A-S	
147	281	Daub	A-S	
148	281	Bone	A-S	
149	281	Pot	A-S	
150	281	Pot	A-S	
151	281	Pot	A-S	
152	1021	Pot	A-S	
153	083	Glass Bead	A-S	
154	083	Agate	-	
155	083	Daub	-	
156	083	Daub		
157	245		-	
		Agate	+	
158	089	Teeth	-	
159	1076	Agate	-	
160	1066	Flint	-	
161	043	Stone	-	
162	183	Pot	Neo.	
163	183	Pot	Neo.	
164	089	Teeth	-	
165	089	Bone	-	
166	043	Stone	-	
167	049	Fired Clay	-	
168	049	Daub	A-S	
169	049	Bone	A-S	
170	049	Unfired Clay	A-S	
171	049	Stone	A-S	
172	055	Teeth	-	
173	049	Fired Clay	A-S	
174	011	Stone	-	
175	051	Pot	=	
176	049	Bone	-	
177	055	Flint	-	
178	181	Pot	Neo.	
179	181	Pot	Neo.	
180	181	Pot	Neo.	
181	181	Pot	Neo.	<u> </u>
182	181	Pot	Neo.	
183	181	Pot	Neo.	
184	181	Pot	Neo.	
185	181	Pot	Neo.	
186	181	Pot	Neo.	
187	181	Pot	Neo.	
188	181	Pot	Neo.	
189	181	Pot	Neo.	
190	181	Pot	Neo.	
	101	106	1100.	

Find No.	Context	Material	Provisional Date	Description
192	181	Pot	Neo.	Description
193	181	Pot	Neo.	
194	181	Pot	Neo.	
195	181	Pot	Neo.	
196	181	Pot	Neo.	
197	181	Pot	Neo.	
198	181	Pot	Neo.	
199	181	Pot	Neo.	
200	181	Pot	Neo.	
201	181	Pot	Neo.	
202	181	Pot	Neo.	
203	181	Pot	Neo.	
204	181	Pot	Neo.	
205	181	Pot	Neo.	
206	181	Pot	Neo.	
207	181	Pot	Neo.	
208	181	Pot	Neo.	
209	181	Pot	Neo.	
210	181	Pot	Neo.	
211	181	Pot	Neo.	
212	181	Pot	Neo.	
213	181	Pot	Neo.	
214	181	Bone	-	
215	055	Pot	Neo.	
216	055	Pot	Neo.	
217	049	Bone	-	
218	055	Bead	-	
219	181	Bone	-	
220	181	Agate	=	
221	181	Flint	=	
222	055	Teeth	-	
223	181	Flint	-	
224	181	Flint	-	
225	181	Flint	-	
226	181	Flint	-	
227	181	Flint	-	
228	181	Flint	-	
229	181	Flint	_	
230	181	Flint	-	
231	291	Pot	Neo.	
232	291	Pot	Neo.	
233	291	Pot	Neo.	
234	291	Pot	Neo.	
235	291	Pot	Neo.	
236	263	Daub	-	
237	267	Pot	Neo.	
238	267	Flint	ineo.	
239		Pot		
	021		Neo.	
240	021	Pot	Neo.	
241	021	Pot	Neo.	
242	267	Pot	Neo.	
243	267	Pot	Neo.	
244	267	Pot	Neo.	
245	267	Pot	Neo.	
246	267	Pot	Neo.	
247	267	Pot	Neo.	
248	267	Pot	Neo.	
249	267	Pot	Neo.	
250	1130	Fired Clay	-	
251	1144	Fired Clay	-	
252	1144	Unfired Clay	-	
253	1189	Pot	Neo.	
254	1189	Pot	Neo.	
255	1189	Pot	Neo.	

256	Find No.	Context	Material	Provisional Date	Description
257					
258					
259					
260					
261					
262					
263					
264					
265 1189 Pot Neo. 266 1189 Pot Neo. 267 1189 Pot Neo. 268 1189 Pot Neo. 269 1189 Pot Neo. 270 1189 Pot Neo. 271 1189 Pot Neo. 272 1189 Pot Neo. 272 1189 Pot Neo. 273 1189 Pot Neo. 274 1189 Pot Neo. 275 1189 Pot Neo. 276 1189 Pot Neo. 277 1189 Pot Neo. 279 1189 Pot Neo. 280 1189 Pot Neo. 281 1189 Pot Neo. 283 297 Pot Neo. 283 297 Pot Neo. 284 297					
266 1189 Pot Neo. 267 1189 Pot Neo. 268 1189 Pot Neo. 269 1189 Pot Neo. 270 1189 Pot Neo. 271 1189 Pot Neo. 271 1189 Pot Neo. 271 1189 Pot Neo. 273 1189 Pot Neo. 274 1189 Pot Neo. 275 1189 Pot Neo. 276 1189 Pot Neo. 277 1189 Pot Neo. 278 1189 Pot Neo. 280 1189 Pot Neo. 281 1189 Pot Neo. 281 1189 Pot Neo. 281 1189 Pot Neo. 281 1189 Pot Neo. 282 297 <td></td> <td></td> <td></td> <td></td> <td></td>					
267 1189 Pot Neo. 268 1189 Pot Neo. 269 1189 Pot Neo. 270 1189 Pot Neo. 271 1189 Pot Neo. 272 1189 Pot Neo. 273 1189 Pot Neo. 274 1189 Pot Neo. 275 1189 Pot Neo. 276 1189 Pot Neo. 277 1189 Pot Neo. 278 1189 Pot Neo. 279 1189 Pot Neo. 280 1189 Pot Neo. 281 1189 Pot Neo. 281 1189 Pot Neo. 281 1189 Pot Neo. 282 297 Pot Neo. 283 297 Pot Neo. 284 297					
268 1189 Pot Neo. 269 1189 Pot Neo. 270 1189 Pot Neo. 271 1189 Pot Neo. 272 1189 Pot Neo. 273 1189 Pot Neo. 274 1189 Pot Neo. 275 1189 Pot Neo. 276 1189 Pot Neo. 277 1189 Pot Neo. 278 1189 Pot Neo. 279 1189 Pot Neo. 280 1189 Pot Neo. 281 1189 Pot Neo. 281 1189 Bone - 282 297 Pot Neo. 283 297 Pot Neo. 284 297 Pot Neo. 285 297 Pot Neo. 287 297					
269					
270					
271					
272 1189 Pot Neo. 273 1189 Pot Neo. 274 1189 Pot Neo. 275 1189 Pot Neo. 276 1189 Pot Neo. 277 1189 Pot Neo. 278 1189 Pot Neo. 280 1189 Pot Neo. 280 1189 Pot Neo. 281 1189 Bone - 282 297 Pot Neo. 283 297 Pot Neo. 284 297 Pot Neo. 285 297 Pot Neo. 286 297 Pot Neo. 287 297 Pot Neo. 288 297 Pot Neo. 289 297 Pot Neo. 290 297 Pot Neo. 291 297 <					
273 1189 Pot Neo. 274 1189 Pot Neo. 275 1189 Pot Neo. 276 1189 Pot Neo. 277 1189 Pot Neo. 278 1189 Pot Neo. 279 1189 Pot Neo. 280 1189 Pot Neo. 281 1189 Bone - 282 297 Pot Neo. 283 297 Pot Neo. 284 297 Pot Neo. 285 297 Pot Neo. 286 297 Pot Neo. 288 297 Pot Neo. 288 297 Pot Neo. 289 297 Pot Neo. 290 297 Pot Neo. 291 297 Pot Neo. 292 297 <t< td=""><td></td><td></td><td></td><td></td><td></td></t<>					
274 1189 Pot Neo. 275 1189 Pot Neo. 276 1189 Pot Neo. 277 1189 Pot Neo. 278 1189 Pot Neo. 279 1189 Pot Neo. 280 1189 Pot Neo. 281 1189 Bone - 282 297 Pot Neo. 283 297 Pot Neo. 284 297 Pot Neo. 285 297 Pot Neo. 286 297 Pot Neo. 287 297 Pot Neo. 288 297 Pot Neo. 289 297 Pot Neo. 290 297 Pot Neo. 291 297 Pot Neo. 291 297 Pot Neo. 292 297 <td< td=""><td></td><td></td><td></td><td></td><td></td></td<>					
275 1189 Pot Neo. 276 1189 Pot Neo. 277 1189 Pot Neo. 278 1189 Pot Neo. 279 1189 Pot Neo. 280 1189 Pot Neo. 281 1189 Bone - 282 297 Pot Neo. 283 297 Pot Neo. 284 297 Pot Neo. 285 297 Pot Neo. 286 297 Pot Neo. 287 297 Pot Neo. 288 297 Pot Neo. 289 297 Pot Neo. 290 297 Pot Neo. 291 297 Pot Neo. 291 297 Pot Neo. 292 297 Pot Neo. 293 297					
276 1189 Pot Neo. 277 1189 Pot Neo. 278 1189 Pot Neo. 279 1189 Pot Neo. 280 1189 Pot Neo. 281 1189 Bone - 282 297 Pot Neo. 283 297 Pot Neo. 284 297 Pot Neo. 285 297 Pot Neo. 286 297 Pot Neo. 287 297 Pot Neo. 288 297 Pot Neo. 289 297 Pot Neo. 290 297 Pot Neo. 291 297 Pot Neo. 291 297 Pot Neo. 292 297 Pot Neo. 293 297 Pot Neo. 293 297 P					
277 1189 Pot Neo. 278 1189 Pot Neo. 279 1189 Pot Neo. 280 1189 Pot Neo. 281 1189 Bone - 282 297 Pot Neo. 283 297 Pot Neo. 284 297 Pot Neo. 285 297 Pot Neo. 286 297 Pot Neo. 287 297 Pot Neo. 288 297 Pot Neo. 289 297 Pot Neo. 290 297 Pot Neo. 290 297 Pot Neo. 291 297 Pot Neo. 292 297 Pot Neo. 293 297 Pot Neo. 293 297 Pot Neo. 293 297 Po					
278 1189 Pot Neo. 279 1189 Pot Neo. 280 1189 Pot Neo. 281 1189 Bone - 282 297 Pot Neo. 283 297 Pot Neo. 284 297 Pot Neo. 285 297 Pot Neo. 286 297 Pot Neo. 287 297 Pot Neo. 288 297 Pot Neo. 289 297 Pot Neo. 290 297 Pot Neo. 290 297 Pot Neo. 291 297 Pot Neo. 292 297 Pot Neo. 293 297 Pot Neo. 293 297 Pot Neo. 294 297 Pot Neo. 295 297 Pot					
279 1189 Pot Neo. 280 1189 Pot Neo. 281 1189 Bone - 282 297 Pot Neo. 283 297 Pot Neo. 284 297 Pot Neo. 285 297 Pot Neo. 286 297 Pot Neo. 287 297 Pot Neo. 288 297 Pot Neo. 290 297 Pot Neo. 291 297 Pot Neo. 291 297 Pot Neo. 291 297 Pot Neo. 292 297 Pot Neo. 293 297 Pot Neo. 294 297 Pot Neo. 295 297 Pot Neo. 295 297 Pot Neo. 298 297 Pot<					
280 1189 Pot Neo. 281 1189 Bone - 282 297 Pot Neo. 283 297 Pot Neo. 284 297 Pot Neo. 285 297 Pot Neo. 286 297 Pot Neo. 287 297 Pot Neo. 288 297 Pot Neo. 289 297 Pot Neo. 290 297 Pot Neo. 291 297 Pot Neo. 291 297 Pot Neo. 292 297 Pot Neo. 293 297 Pot Neo. 293 297 Pot Neo. 294 297 Pot Neo. 295 297 Pot Neo. 297 Pot Neo. 297 Pot Neo. <t< td=""><td></td><td></td><td></td><td></td><td></td></t<>					
281 1189 Bone - 282 297 Pot Neo. 283 297 Pot Neo. 284 297 Pot Neo. 285 297 Pot Neo. 286 297 Pot Neo. 287 297 Pot Neo. 288 297 Pot Neo. 289 297 Pot Neo. 290 297 Pot Neo. 291 297 Pot Neo. 292 297 Pot Neo. 293 297 Pot Neo. 294 297 Pot Neo. 295 297 Pot Neo. 295 297 Pot Neo. 296 297 Pot Neo. 297 Pot Neo. 298 297 Pot Neo. 298 297 Pot Neo. </td <td></td> <td></td> <td></td> <td></td> <td></td>					
282 297 Pot Neo. 283 297 Pot Neo. 284 297 Pot Neo. 285 297 Pot Neo. 286 297 Pot Neo. 287 297 Pot Neo. 288 297 Pot Neo. 289 297 Pot Neo. 290 297 Pot Neo. 291 297 Pot Neo. 292 297 Pot Neo. 293 297 Pot Neo. 294 297 Pot Neo. 295 297 Pot Neo. 296 297 Pot Neo. 297 Pot Neo. 298 297 Pot Neo. 299 297 Pot Neo. 299 297 Pot Neo. 300 297 Pot Neo.<					
283 297 Pot Neo. 284 297 Pot Neo. 285 297 Pot Neo. 286 297 Pot Neo. 287 297 Pot Neo. 288 297 Pot Neo. 289 297 Pot Neo. 290 297 Pot Neo. 291 297 Pot Neo. 292 297 Pot Neo. 293 297 Pot Neo. 294 297 Pot Neo. 295 297 Pot Neo. 296 297 Pot Neo. 297 Pot Neo. 298 297 Pot Neo. 299 297 Pot Neo. 300 297 Pot Neo. 301 297 Pot Neo. 302 297 Pot Neo.<					
284 297 Pot Neo. 285 297 Pot Neo. 286 297 Pot Neo. 287 297 Pot Neo. 288 297 Pot Neo. 290 297 Pot Neo. 291 297 Pot Neo. 292 297 Pot Neo. 293 297 Pot Neo. 294 297 Pot Neo. 295 297 Pot Neo. 296 297 Pot Neo. 297 Pot Neo. 298 297 Pot Neo. 299 297 Pot Neo. 300 297 Pot Neo. 301 297 Pot Neo. 302 297 Pot Neo.					
285 297 Pot Neo. 286 297 Pot Neo. 287 297 Pot Neo. 288 297 Pot Neo. 289 297 Pot Neo. 290 297 Pot Neo. 291 297 Pot Neo. 292 297 Pot Neo. 293 297 Pot Neo. 294 297 Pot Neo. 295 297 Pot Neo. 296 297 Pot Neo. 297 297 Pot Neo. 298 297 Pot Neo. 299 297 Pot Neo. 300 297 Pot Neo. 301 297 Pot Neo. 302 297 Pot Neo.					
286 297 Pot Neo. 287 297 Pot Neo. 288 297 Pot Neo. 289 297 Pot Neo. 290 297 Pot Neo. 291 297 Pot Neo. 292 297 Pot Neo. 293 297 Pot Neo. 294 297 Pot Neo. 295 297 Pot Neo. 296 297 Pot Neo. 297 Pot Neo. 298 297 Pot Neo. 299 297 Pot Neo. 300 297 Pot Neo. 301 297 Pot Neo. 302 297 Pot Neo.			Pot	Neo.	
287 297 Pot Neo. 288 297 Pot Neo. 289 297 Pot Neo. 290 297 Pot Neo. 291 297 Pot Neo. 292 297 Pot Neo. 293 297 Pot Neo. 294 297 Pot Neo. 295 297 Pot Neo. 296 297 Pot Neo. 297 Pot Neo. 298 297 Pot Neo. 299 297 Pot Neo. 300 297 Pot Neo. 301 297 Pot Neo. 302 297 Pot Neo.			Pot	Neo.	
288 297 Pot Neo. 289 297 Pot Neo. 290 297 Pot Neo. 291 297 Pot Neo. 292 297 Pot Neo. 293 297 Pot Neo. 294 297 Pot Neo. 295 297 Pot Neo. 296 297 Pot Neo. 297 Pot Neo. 298 297 Pot Neo. 299 297 Pot Neo. 300 297 Pot Neo. 301 297 Pot Neo. 302 297 Pot Neo.		297	Pot	Neo.	
289 297 Pot Neo. 290 297 Pot Neo. 291 297 Pot Neo. 292 297 Pot Neo. 293 297 Pot Neo. 294 297 Pot Neo. 295 297 Pot Neo. 296 297 Pot Neo. 297 Pot Neo. 298 297 Pot Neo. 299 297 Pot Neo. 300 297 Pot Neo. 301 297 Pot Neo. 302 297 Pot Neo.	287	297	Pot	Neo.	
290 297 Pot Neo. 291 297 Pot Neo. 292 297 Pot Neo. 293 297 Pot Neo. 294 297 Pot Neo. 295 297 Pot Neo. 296 297 Pot Neo. 297 Pot Neo. 298 297 Pot Neo. 299 297 Pot Neo. 300 297 Pot Neo. 301 297 Pot Neo. 302 297 Pot Neo.	288	297	Pot	Neo.	
291 297 Pot Neo. 292 297 Pot Neo. 293 297 Pot Neo. 294 297 Pot Neo. 295 297 Pot Neo. 296 297 Pot Neo. 297 297 Pot Neo. 298 297 Pot Neo. 299 297 Pot Neo. 300 297 Pot Neo. 301 297 Pot Neo. 302 297 Pot Neo.	289	297	Pot	Neo.	
292 297 Pot Neo. 293 297 Pot Neo. 294 297 Pot Neo. 295 297 Pot Neo. 296 297 Pot Neo. 297 297 Pot Neo. 298 297 Pot Neo. 299 297 Pot Neo. 300 297 Pot Neo. 301 297 Pot Neo. 302 297 Pot Neo.	290	297	Pot	Neo.	
293 297 Pot Neo. 294 297 Pot Neo. 295 297 Pot Neo. 296 297 Pot Neo. 297 297 Pot Neo. 298 297 Pot Neo. 299 297 Pot Neo. 300 297 Pot Neo. 301 297 Pot Neo. 302 297 Pot Neo.	291	297	Pot	Neo.	
293 297 Pot Neo. 294 297 Pot Neo. 295 297 Pot Neo. 296 297 Pot Neo. 297 297 Pot Neo. 298 297 Pot Neo. 299 297 Pot Neo. 300 297 Pot Neo. 301 297 Pot Neo. 302 297 Pot Neo.	292	297			
295 297 Pot Neo. 296 297 Pot Neo. 297 297 Pot Neo. 298 297 Pot Neo. 299 297 Pot Neo. 300 297 Pot Neo. 301 297 Pot Neo. 302 297 Pot Neo.	293	297	Pot	Neo.	
295 297 Pot Neo. 296 297 Pot Neo. 297 297 Pot Neo. 298 297 Pot Neo. 299 297 Pot Neo. 300 297 Pot Neo. 301 297 Pot Neo. 302 297 Pot Neo.		297			
296 297 Pot Neo. 297 297 Pot Neo. 298 297 Pot Neo. 299 297 Pot Neo. 300 297 Pot Neo. 301 297 Pot Neo. 302 297 Pot Neo.				Neo.	
297 297 Pot Neo. 298 297 Pot Neo. 299 297 Pot Neo. 300 297 Pot Neo. 301 297 Pot Neo. 302 297 Pot Neo.					
298 297 Pot Neo. 299 297 Pot Neo. 300 297 Pot Neo. 301 297 Pot Neo. 302 297 Pot Neo.					
299 297 Pot Neo. 300 297 Pot Neo. 301 297 Pot Neo. 302 297 Pot Neo.				1	
300 297 Pot Neo. 301 297 Pot Neo. 302 297 Pot Neo.					
301 297 Pot Neo. 302 297 Pot Neo.					
302 297 Pot Neo.					
1 303 297 Pot 1 Neo 1	303	297	Pot	Neo.	
304 297 Pot Neo.					
305 297 Pot Neo.					
306 1192 Pot Neo.					
308 1192 Pot Neo. 309 1192 Pot Neo.					
310 1192 Pot Neo.					
311 1192 Pot Neo.					
312 1192 Pot Neo.					
313 255 Pot -					
314 267 Pot -				+	
315 255 Bone -					
316 267 Pot -					
317 267 Pot -				-	
318 267 Pot -			Pot	-	
319 267 Pot -	319	267	Pot	-	

Find No.	Context	Material	Provisional Date	Description
320	297	Pot	-	Description
321	297	Pot	-	
322	297	Pot	-	
323	297	Pot	-	
324	297	Pot	_	
325	297	Pot	-	
326	297	Pot	_	
327	297	Pot	_	
328	297	Pot	_	
329	297	Pot	-	
330	297	Pot	-	
331	255	Pot	-	
332	255	Pot	-	
333	255	Pot	-	
334	255	Pot	-	
335	255	Pot	-	
336	255	Bone	-	
337	255	Pot	-	
338	255	Pot	-	
339	255	Pot	=	
340	255	Pot	-	
341	255	Pot	-	
342	255	Pot	=	
343	255	Pot	-	
344	255	Flint	-	
345	255	Pot	-	
346	255	Pot	-	
347	255	Pot	-	
348	255	Pot	-	
349	255	Pot	-	
350	255	Pot	-	
351	255	Pot	-	
352	255	Pot	-	
353	255	Pot	-	
354	255	Pot	-	
355	255	Pot	- NT	
356	297	Pot	Neo.	
357 358	297 297	Pot Pot	Neo.	
359	297	Pot	Neo.	
360	297	Pot	Neo. Neo.	
361	297	Pot	Neo.	
362	297	Pot	Neo.	
363	297	Pot	Neo.	
364	297	Pot	Neo.	
365	297	Pot	Neo.	
366	297	Pot	Neo.	
367	297	Pot	Neo.	
368	297	Pot	Neo.	
369	297	Pot	Neo.	
370	297	Pot	Neo.	
371	297	Pot	Neo.	
372	297	Pot	Neo.	
373	297	Pot	Neo.	
374	297	Pot	Neo.	
375	297	Pot	Neo.	
376	297	Pot	Neo.	
377	297	Pot	Neo.	
378	297	Pot	Neo.	
379	297	Pot	Neo.	
380	297	Pot	Neo.	
381	297	Pot	Neo.	
382	297	Pot	Neo.	
383	297	Pot	Neo.	

Find No.	Context	Material	Provisional Date	Description
384	297	Pot	Neo.	
385	251	Pot	Neo.	
386	251	Pot	Neo.	
387	251	Pot	Neo.	
388	251	Pot	Neo.	
389	251	Pot	Neo.	
390	251	Pot	Neo.	
391	257			
392	263	Bone	-	
393	1028/1030	Daub	-	
		Coarse stone	-	
394	205	Coarse stone		
395	361	Pot	Neo.	
396	319	Pot	-	
397	287	Pot	Neo.	
398	287	Pot	Neo.	
399	287	Pot	Neo.	
400	287	Pot	Neo.	
401	287	Pot	Neo.	
402	287	Pot	Neo.	
403	287	Pot	Neo.	
404	287	Pot	Neo.	
405	287	Pot	Neo.	
406	275	Quartz	Neo.?	
407	265	Pot	-	
408	265	Pot	_	
409	265	Pot	-	
410	311	Flint	-	
411				
	335	Pot	Neo.	
412	335	Pot	Neo.	
413	335	Pot	Neo.	
414	335	Pot	Neo.	
415	335	Pot	Neo.	
416	335	Pot	Neo.	
417	335	Pot	Neo.	
418	335	Pot	Neo.	
419	335	Pot	Neo.	
420	335	Pot	Neo.	
421	335	Pot	Neo.	
422	335	Pot	Neo.	
423	335	Pot	Neo.	
424	335	Pot	Neo.	
425	335	Pot	Neo.	
426	335	Pot	Neo.	
427	335	Pot	Neo.	
427	335	Pot	Neo.	
429	335	Pot	Neo.	
430	335	Pot	Neo.	
431	335	Pot	Neo.	
432	335	Pot	Neo.	
433	335	Pot	Neo.	
434	335	Pot	Neo.	
435	335	Pot	Neo.	
436	335	Pot	Neo.	
437	335	Pot	Neo.	
438	335	Pot	Neo.	
439	335	Pot	Neo.	
440	335	Pot	Neo.	
441	1189	Pot	Neo.	
442	369	Pot	Neo.	
443	311	Coarse stone	-	
444	319	Pot	Neo.	
445	319	Pot	Neo.	
446	251	Pot	Neo.	
447	251	Pot	Neo.	

448 251 Pot Neo. 449 355 Pot Neo. 450 319 Pot Neo. 451 1203 Pot - 452 1203 Pot - 453 319 Pot - 454 323 Bone - 455 319 Pot Neo. 456 319 Pot Neo. 457 319 Coarse stone - 458 319 Coarse stone - 459 319 Coarse stone - 460 113 Pot - 461 377 Bone -	
449 355 Pot Neo. 450 319 Pot Neo. 451 1203 Pot - 452 1203 Pot - 453 319 Pot - 454 323 Bone - 455 319 Pot Neo. 456 319 Pot Neo. 457 319 Coarse stone - 458 319 Coarse stone - 459 319 Coarse stone - 460 113 Pot - 461 377 Bone -	
450 319 Pot Neo. 451 1203 Pot - 452 1203 Pot - 453 319 Pot - 454 323 Bone - 455 319 Pot Neo. 456 319 Pot Neo. 457 319 Coarse stone - 458 319 Coarse stone - 459 319 Coarse stone - 460 113 Pot - 461 377 Bone -	
451 1203 Pot - 452 1203 Pot - 453 319 Pot - 454 323 Bone - 455 319 Pot Neo. 456 319 Pot Neo. 457 319 Coarse stone - 458 319 Coarse stone - 459 319 Coarse stone - 460 113 Pot - 461 377 Bone -	
452 1203 Pot - 453 319 Pot - 454 323 Bone - 455 319 Pot Neo. 456 319 Pot Neo. 457 319 Coarse stone - 458 319 Coarse stone - 459 319 Coarse stone - 460 113 Pot - 461 377 Bone -	
453 319 Pot - 454 323 Bone - 455 319 Pot Neo. 456 319 Pot Neo. 457 319 Coarse stone - 458 319 Coarse stone - 459 319 Coarse stone - 460 113 Pot - 461 377 Bone -	
454 323 Bone - 455 319 Pot Neo. 456 319 Pot Neo. 457 319 Coarse stone - 458 319 Coarse stone - 459 319 Coarse stone - 460 113 Pot - 461 377 Bone -	
455 319 Pot Neo. 456 319 Pot Neo. 457 319 Coarse stone - 458 319 Coarse stone - 459 319 Coarse stone - 460 113 Pot - 461 377 Bone -	
456 319 Pot Neo. 457 319 Coarse stone - 458 319 Coarse stone - 459 319 Coarse stone - 460 113 Pot - 461 377 Bone -	
457 319 Coarse stone - 458 319 Coarse stone - 459 319 Coarse stone - 460 113 Pot - 461 377 Bone -	
458 319 Coarse stone - 459 319 Coarse stone - 460 113 Pot - 461 377 Bone -	
459 319 Coarse stone - 460 113 Pot - 461 377 Bone -	
460 113 Pot - 461 377 Bone -	
461 377 Bone -	
462 399 Bone -	
463 355 Pot Neo.	
464 355 Pot Neo.	
465 355 Pot Neo.	
466 355 Pot Neo.	
467 319 Pot Neo.	
468 319 Bone -	
469 319 Pot Neo.	
470 319 Pot Neo.	
471 319 Coarse stone -	
472 255 Coarse stone -	
473 265 Coarse stone -	
474 117 Coarse stone -	
475 285 Pot Neo.	
476 285 Pot Neo.	
477 285 Pot Neo.	
478 285 Pot Neo.	
479 285 Pot Neo.	
480 285 Pot Neo.	
481 285 Pot Neo.	
482 285 Pot Neo.	
483 285 Pot Neo.	
484 285 Pot Neo.	
485 285 Pot Neo.	
486 285 Pot Neo.	
487 285 Pot Neo.	
488 285 Pot Neo.	
489 285 Pot Neo.	
490 285 Pot Neo.	
491 285 Pot Neo.	
492 285 Pot Neo.	
493 285 Pot Neo.	
494 285 Pot Neo.	
495 285 Pot Neo.	
496 285 Pot Neo.	
497 285 Pot Neo.	
498 285 Pot Neo.	
499 355 Coarse stone -	
500 533 Bone -	
501 533 Pot Neo.	
502 533 Pot Neo.	
503 533 Pot Neo.	
507 535 Pot -	
508 535 Pot -	
509 535 Pot -	
510 465 Bone -	
511 1209 Bone -	

Find No.	Context	Material	Provisional Date	Description
512	529	Pot	Neo.	
513	431	Flint	-	
514	431	Pot	Neo.	
515	431	Pot	Neo.	
516	461	Bone	-	
517	477	Bone	-	
518	465	Pot	-	
519	475	Bone	-	
520	479	Bone	-	
521	467	Bone	-	
522	529	Pot	+	
523	529	Pot	Neo. Neo.	
524	529			
		Pot	Neo.	
525	467	Flint	-	
526	439	Bone	-	
527	571	Bone	-	
528	535	Flint	-	
529	535	Flint	-	
530	529	Pot	Neo.	
531	529	Pot	Neo.	
532	529	Pot	Neo.	
533	529	Pot	Neo.	
534	477	Bone	-	
535	475	Pot	Neo.	
536	465	Pot	-	
537	529	Pot	Neo.	
538	313	Coarse stone	-	
539	465	Pot	Neo.	
540	571	Pot	Neo.	
541	571	Pot	Neo.	
542	571	Pot	Neo.	
543	571	Pot	Neo.	
544	571	Pot	Neo.	
545	399	Bone	-	
546	469	Bone	-	
547	469	Coarse stone	-	
548	319	Pot	Neo.	
549	319	Pot	Neo.	
550	535	Pot	Neo.	
551	535	Pot	Neo.	
552	535	Pot	Neo.	
553	535	Pot	Neo.	
554				
	017	Coarse stone	A-S	
555 556	017 949	Coarse stone Pot	A-S Noo	
556			Neo.	
557	949	Pot	Neo.	
558	949	Pot	Neo.	
559	949	Pot	Neo.	
560	949	Pot	Neo.	
561	949	Pot	Neo.	
562	949	Pot	Neo.	
563	977	Pot	Neo.	
564	973	Pot	Neo.	
565	973	Pot	Neo.	
566	973	Pot	Neo.	
567	973	Pot	Neo.	
568	973	Pot	Neo.	
569	597	Coarse stone	-	
570	597	Pot	Neo.	
571	597	Pot	Neo.	
572	597	Pot	Neo.	
573	597	Pot	Neo.	
574	597	Pot	Neo.	
575	597	Pot	Neo.	
575	371	100	1100.	

Find No.	Context	Material	Provisional Date	Description
576	597	Pot	Neo.	-
577	597	Pot	Neo.	
578	597	Pot	Neo.	
579	597	Pot	Neo.	
580	597	Pot	Neo.	
581	597	Pot	Neo.	
582	597	Pot	Neo.	
583	597	Pot	Neo.	
584	597	Pot	Neo.	
585	593	Pot	Neo.	
586	593	Pot	Neo.	
587	593	Flint	-	
588	593	Flint	-	
589	597	Flint	_	
590	1009	Agate	-	
591	591	Pot	Neo.	
			+	
592	591 949	Pot	Neo.	
593		Pot	Neo.	
594	589	Pot	Neo.	
595	907	Pot	Neo.	
596	907	Pot	Neo.	
597	907	Pot	Neo.	
598	907	Pot	Neo.	
599	907	Flint	-	
600	597	Bone	Neo.	
601	921	Flint	=	
602	943	Bone	-	
603	595	Pot	Neo.	
604	595	Pot	Neo.	
605	595	Pot	Neo.	
606	595	Pot	Neo.	
607	595	Pot	Neo.	
608	595	Pot	Neo.	
609	595	Pot	Neo.	
610	595	Pot	Neo.	
611	595	Pot	Neo.	
612	595	Pot	Neo.	
613	595	Pot	Neo.	
614	597	Pot	Neo.	
615	597	Pot	Neo.	
616	597	Pot	Neo.	
617	597	Pot	Neo.	
618	597	Pot	Neo.	
619	597	Pot	Neo.	
620	597	Pot	Neo.	
621	597	Pot	Neo.	
622	597	Pot	Neo.	
623	597	Pot	Neo.	
624	597	Pot	Neo.	
625	597	Pot	Neo.	
626	597	Pot	Neo.	
627	597	Pot	Neo.	
628	597	Pot	Neo.	
629	597	Pot	Neo.	
630	597	Pot	Neo.	
631	595	Flint		
632	595 505	Flint	-	
633	595	Coarse stone	-	
634	599	Bone	-	
635	899	Pot	Neo.	
636	899	Pot	Neo.	
637	899	Pot	Neo.	
638	615	Pot	Neo.	
639				

Find No.	Context	Material	Provisional Date	Description
640	1013	Pot	Neo.	
641	1013	Pot	Neo.	
642	1013	Pot	Neo.	
643	1013	Bone	-	
644	535	Pot	Neo.	
645	535	Pot	Neo.	
646	535	Pot	Neo.	
647	535	Pot	Neo.	
648	535	Pot	Neo.	
649	535	Pot	Neo.	
650	535	Pot		
651	535	Pot	Neo. Neo.	
652	535	Pot	Neo.	
653	561	Pot	Neo.	
654	899	Pot	Neo.	
655	561	Pot	Neo.	
656	561	Pot	Neo.	
657	561	Pot	Neo.	
658	561	Pot	Neo.	
659	561	Pot	Neo.	
660	561	Pot	Neo.	
661	561	Pot	Neo.	
662	561	Pot	Neo.	
663	561	Pot	Neo.	
664	561	Pot	Neo.	
665	561	Pot	Neo.	
666	561	Pot	Neo.	
667	561	Pot	Neo.	
668	561	Pot	Neo.	
669	561	Pot	Neo.	
670	561	Pot	Neo.	
671	561	Pot	Neo.	
672	533	Bone	Neo.	
	533		<u> </u>	
673		Flint	-	
674	533	Flint	- NT	
675	533	Pot	Neo.	
676	533	Pot	Neo.	
677	533	Pot	Neo.	
678	533	Pot	Neo.	
679	533	Pot	Neo.	
680	533	Pot	Neo.	
681	533	Pot	Neo.	
682	533	Pot	Neo.	
683	533	Pot	Neo.	
684	533	Pot	Neo.	
685	533	Pot	Neo.	
686	533	Pot	Neo.	
687	533	Pot	Neo.	
688	533	Pot	Neo.	
689	533	Coarse stone	-	
690	749	Pot	Neo.	
691	749	Pot	Neo.	
692	749	Pot	Neo.	
693	749	Pot	Neo.	
694	749	Pot	Neo.	
695	749	Pot	Neo.	
696	749	Pot	Neo.	
697	749	Pot	Neo.	
698	749	Pot	Neo.	
699	749	Pot	Neo.	
700	749	Pot	Neo.	
701	749	Pot	Neo.	
702	749	Pot	Neo.	
703	749	Pot	Neo.	
		-		-

Find No.	Context	Material	Provisional Date	Description
704	749	Pot	Neo.	•
705	749	Pot	Neo.	
706	749	Pot	Neo.	
707	749	Pot	Neo.	
708	749	Pot	Neo.	
709	749	Pot	Neo.	
710	749	Pot	Neo.	
711	749	Pot	Neo.	
712	749	Pot	Neo.	
713	749	Pot	Neo.	
714	749	Pot	Neo.	
715	749	Pot	Neo.	
716 717	749 749	Pot Pot	Neo.	
718	749	Pot	Neo. Neo.	
719	749	Pot	Neo.	
720	749	Pot	Neo.	
721	749	Pot	Neo.	
722	749	Pot	Neo.	
723	749	Pot	Neo.	
724	749	Pot	Neo.	
725	749	Pot	Neo.	
726	749	Pot	Neo.	
727	749	Pot	Neo.	
728	803	Bone	-	
729	899	Pot	Neo.	
730	899	Pot	Neo.	
731	899	Pot	Neo.	
732	899	Pot	Neo.	
733	899	Pot	Neo.	
734	899	Pot	Neo.	
735	899	Pot	Neo.	
736	899	Pot	Neo.	
737	899	Pot	Neo.	
738	899	Pot	Neo.	
739	899	Pot	Neo.	
740	899	Pot	Neo.	
741	973	Pot	Neo.	
742	973	Pot	Neo.	
743	973 973	Pot	Neo.	
744 745	973	Pot Pot	Neo.	
746	973	Pot	Neo.	
747	973	Pot	Neo.	
748	973	Pot	Neo.	
749	949	Pot	Neo.	
750	949	Pot	Neo.	
751	949	Pot	Neo.	
752	949	Pot	Neo.	
753	949	Pot	Neo.	
754	949	Pot	Neo.	
755	949	Pot	Neo.	
756	949	Pot	Neo.	
757	949	Pot	Neo.	
758	949	Pot	Neo.	
759	949	Pot	Neo.	
760	949	Pot	Neo.	
761	949	Pot	Neo.	
762	479	Bone	-	
763	783	Pot	Neo.	
764	783	Pot	Neo.	
765	783	Pot	Neo.	
766	783	Pot	Neo.	
767	783	Pot	Neo.	

Find No.	Context	Material	Provisional Date	Description
768	783	Pot	Neo.	
769	783	Flint	-	
770	799	Pot	Neo.	
771	799	Pot	Neo.	
772	799	Pot	Neo.	
773	749	Pot	Neo.	
774	749	Pot	Neo.	
775	749	Pot	Neo.	
776	749	Pot	Neo.	
777	749	Pot	Neo.	
778	749	Pot	Neo.	
779	749	Pot	Neo.	
780	749	Pot	Neo.	
781	749	Pot	Neo.	
782	749	Pot	Neo.	
783	749	Pot	Neo.	
784	749	Pot	Neo.	
785	749	Pot	Neo.	
786	749	Pot	Neo.	
787	749	Pot	Neo.	
788	749	Pot	Neo.	
789	749	Pot	Neo.	
790	749	Pot	Neo.	
791	749	Pot	Neo.	
792	749	Pot	Neo.	
793	749	Pot	Neo.	
794	749	Pot	Neo.	
795	749	Pot	Neo.	
796	749	Pot	Neo.	
790	749	Pot	Neo.	
798	749	Pot	Neo.	
799	749	Pot	Neo.	
800	749	Pot	Neo.	
801	749	Pot	Neo.	
802	749	Pot	Neo.	
803	749	Pot	Neo.	
804	749	Pot	Neo.	
805	749	Pot	Neo.	
806	749	Pot	Neo.	
807	749	Pot	Neo.	
808	749	Pot	Neo.	
809	749	Pot	Neo.	
810	749	Pot	Neo.	
811	749	Pot	Neo.	
812	749	Pot	Neo.	
813	749	Pot	Neo.	
814	749	Pot	Neo.	
815	749	Pot	Neo.	
816	749	Pot	Neo.	
817	749	Pot	Neo.	
818	749	Pot	Neo.	
819	749	Pot	Neo.	
820	749	Pot	Neo.	
821	749	Pot	Neo.	
822	749	Pot	Neo.	
823	749	Pot	Neo.	
824	749	Pot	Neo.	
825	749	Pot	Neo.	
826	749	Pot	Neo.	
827	749	Pot	Neo.	
828	749	Pot	Neo.	
829	749	Pot	Neo.	
830	799	Agate	-	
831	783	Flint	Neo.	

Find No.	Context	Material	Provisional Date	Description
832	783	Pot	Neo.	
833	783	Pot	Neo.	
834	783	Pot	Neo.	
835	1009	Pot	Neo.	
836	1215	Pot	-	
837	1215	Pot	Neo.	
838	1215	Pot	Neo.	
839	1215	Agate	-	
840	1215	Pot	-	
841	799	Flint	-	
842	799	Bone	-	
843	1028	Bone	A-S	

Table 132. Charred Burnt Material register

Environ. Sample No.	Context No.	Context Desc.	Prov. Date	Material	Notes
1	657		A-S	Charcoal	
2	649		A-S	Charcoal	PBB2
3	655		A-S	Charcoal	
4	097		A-S	Charcoal	
5	671		A-S	Charcoal	PBB1
6	665		A-S	Charcoal	PBB1
7	675		A-S	Charcoal	PBB1
8	669		A-S	Charcoal	PBB1
9	121		A-S	Charcoal	From pit
10	643		A-S	Charcoal	PBB2
11	641		A-S	Charcoal	PBB2
12	645		A-S	Charcoal	PBB2
13	667		A-S	Charcoal	PBB1
14	081		A-S	Charcoal	SFB7
15	085		A-S	Charcoal	SFB7
16	1091		A-S	Charcoal	PBB2
17	1081		A-S	Charcoal	PBB2
18	653		A-S	Charcoal	PBB2
19	245		A-S	Charcoal	PBB2
20	1095		A-S	Charcoal	PBB2
21	1093		A-S	Charcoal	PBB2
22	041 089		A-S	Charcoal	PBB2
23 24				Charcoal	Pit
25	089		A C	Charcoal	Pit
26	043 183		A-S A-S	Charcoal Charcoal	
27	653		A-S	Charcoal	
28	097		A-S	Charcoal	
29	655		A-S	Charcoal	
30	657		A-S	Charcoal	
31	083		A-S	Charcoal	
32	085		A-S	Charcoal	
33	679		A-S	Charcoal	
34	1058		A-S	Charcoal	
35	1054		A-S	Charcoal	
36	039		A-S	Charcoal	
37	1066		A-S	Charcoal	
38	677		A-S	Charcoal	
39	661		A-S	Charcoal	
40	1093		A-S	Charcoal	
41	049		A-S	Charcoal	
42	183		A-S	Charcoal	
43	1027		A-S	Charcoal	SFB4 'loom stand' (NE)
44	051		A-S	Charcoal	. ,
45	057		A-S	Charcoal	
46	131		A-S	Charcoal	
47	053		A-S	Charcoal	
48	135		A-S	Charcoal	
49	069		A-S	Charcoal	
50	147		A-S	Charcoal	
51	013		A-S	Charcoal	
52	061		A-S	Charcoal	
53	055		A-S	Charcoal	
54	011		A-S	Charcoal	

Environ. Sample No.	Context No.	Context Desc.	Prov. Date	Material	Notes
55	091		A-S	Charcoal	
56	1099		A-S	Charcoal	
57	009		A-S	Charcoal	
58	075		A-S	Charcoal	
59	181		A-S	Charcoal	Associated with pottery
60	057		A-S	Charcoal	
61	159		A-S	Charcoal	
62	011		A-S	Charcoal	
63	065		A-S	Charcoal	
64	1114		A-S	Charcoal	PBB4
65	075		A-S	Charcoal	
66	233		A-S	Charcoal	
67	1128		A-S	Charcoal	PBB4
68	1126		A-S	Charcoal	PBB4
69	1118		A-S	Charcoal	PBB4
70	1116		A-S	Charcoal	PBB4
71	045		A-S	Charcoal	
72	381			Soil	Residue Analysis
73	335		Neo.	Soil	
74	263			Charcoal	
75	127			Charcoal	
76	295			Seed	
77	255			Charcoal	
78	295			Charcoal	
79	125			Charcoal	
80	301			Charcoal	
81	297		Neo.	Charcoal	
82	293			Charcoal	
83	255			Hazelnuts	
84	1130			Charcoal	
					(Missed number)
86	255			Charcoal	
87	1144			Charcoal	
88	113			Charcoal	
89	109			Charcoal	
90	115			Charcoal	
91	263			Charcoal	
92 93	107 267		Nac	Charcoal	
93	297		Neo.	Charcoal Charcoal	
95	237		INCO.	Charcoal	
96	113			Charcoal	
97	1161			Charcoal	
98	291		Neo.	Charcoal	
99	233		A-S	Charcoal	PBB5
100	239		A-S	Charcoal	PBB6
101	1124		11.0	Charcoal	1000
102	1145			Charcoal	
103	293			Charcoal	
104	301			Charcoal	
105	235			Charcoal	
106	021		Neo.	Charcoal	
107	263			Charcoal	
108	275		Neo.	Charcoal	
109	361		Neo.	Charcoal	
110	285		Neo.	Charcoal	

Environ. Sample No.	Context No.	Context Desc.	Prov. Date	Material	Notes
111	265			Charcoal	
112	371			Charcoal	
113	331			Charcoal	
114	349			Charcoal	
115	343			Charcoal	
116	339			Charcoal	
117	113			Charcoal	
118	307			Charcoal	
119	305			Charcoal	
120	355		Neo.	Charcoal	
121	311			Charcoal	
122	323			Charcoal	
123	361		Neo.	Charcoal	
124	317			Charcoal	
125	287		Neo.	Hazelnuts	
126	347			Charcoal	
127	335		Neo.	Charcoal	
128	251		Neo.	Charcoal	
129	313			Charcoal	
130	399			Charcoal	
131	309			Charcoal	
132	319		Neo.	Hazelnuts	
133	317			Charcoal	
134	287		Neo.	Charcoal	
135	375			Charcoal	
136	123			Charcoal	
137	347			Charcoal	
138	283			Charcoal	
139	319		Neo.	Charcoal	
140	113			Charcoal	
141	1196			Charcoal	
142	271			Charcoal	
143	265			Charcoal	
144	369		Neo.	Soil	Residue Analysis
145	1203			Soil	Residue Analysis
146	477			Charcoal	
147	535		Neo.	Hazelnuts	
148	467			Charcoal	
149	535		Neo.	Charcoal	
150	561		Neo.	Charcoal	
151	487			Charcoal	
152	515			Charcoal	
153	513		·	Charcoal	Posthole of PBB14
154	531			Charcoal	
155	359		·	Charcoal	
156	431		Neo.	Charcoal	
157	521		Neo.	Charcoal	PBB13
158	419			Charcoal	PBB11
159	997			Charcoal	
160	539			Charcoal	
161	489			Charcoal	
162	603			Charcoal	
163	533		Neo.	Charcoal	
164	493			Charcoal	
165	527			Charcoal	
166	413			Charcoal	

Environ.	Context	Context	Prov.	36	3.7
Sample No.	No.	Desc.	Date	Material	Notes
167	517			Charcoal	PBB14
168	437			Charcoal	
169	447			Charcoal	PBB14
170	499			Charcoal	
171	455			Charcoal	Posthole
172	571			Charcoal	
173	491 469			Charcoal	
174 175	1207			Charcoal Charcoal	
176	461			Charcoal	
177	351			Charcoal	
178	475		Neo.	Charcoal	
179	203			Charcoal	PBB5
180	465			Charcoal	PBB14
181	423			Charcoal	PBB11
182	385			Charcoal	
183	421			Charcoal	PBB11
184	717			Charcoal	
185	975			Charcoal	
186	707			Charcoal	
187	705		> T	Charcoal	
188	589		Neo.	Hazelnuts	
189 190	597 625		Neo.	Charcoal Charcoal	
190	541			Charcoal	
191	627			Charcoal	
193	941			Charcoal	
194	591		Neo.	Hazelnuts	
195	695		2,00	Charcoal	
196	595		Neo.	Hazelnuts	
197	977		Neo.	Charcoal	
198	921			Charcoal	
199	591		Neo.	Hazelnuts	
200	1009		Neo.	Charcoal	
201	595		Neo.	Charcoal	
202	945			Charcoal	
203	593		Neo.	Hazelnuts	
204	937		N.T.	Charcoal	
205 206	595 907		Neo.	Hazelnuts Charcoal	
207	589		Neo.	Hazelnuts	
208	925		1400.	Charcoal	
209	949		Neo.	Charcoal	
210	723		1100.	Charcoal	
211	943			Charcoal	
212	927			Charcoal	
213	597		Neo.	Hazelnuts	
214	533		Neo.	Charcoal	
215	977		Neo.	Hazelnuts	
216	975			Hazelnuts	
217	591		Neo.	Charcoal	
218	589		Neo.	Charcoal	
219	593		Neo.	Charcoal	
220 221	587 973		Neo.	Charcoal Charcoal	
	4/1		INPO		

Environ. Sample No.	Context No.	Context Desc.	Prov. Date	Material	Notes
223	1013		Neo.	Charcoal	
224	721			Charcoal	
225	967			Charcoal	
226	955			Charcoal	
227	535		Neo.	Charcoal	
228	535		Neo.	Hazelnuts	
229	941			Charcoal	
230	695			Charcoal	<i>In-situ</i> burning
231	607			Charcoal	
232	599			Charcoal	
233	743			Charcoal	
234	783		Neo.	Charcoal	
235	899		Neo.	Fruit/Seed	
236	973		Neo.	Charcoal	
237	863			Charcoal	
238	799		Neo.	Charcoal	
239	853			Charcoal	
240	779			Charcoal	
241	785			Charcoal	
242	853			Hazelnuts	
243	817			Charcoal	
244	861			Charcoal	
245	779			Hazelnuts	
246	959			Charcoal	
247	957			Charcoal	
248	953			Charcoal	
249	737			Charcoal	
250	961			Charcoal	
251	763			Charcoal	
252	791			Charcoal	
					(Missed number)
254	777			Charcoal	,
255	801			Hazelnuts	
256	975			Charcoal	
257	749		Neo.	Charcoal	
258	799		Neo.	Hazelnuts	

Table 13. Environmental Sample Register

Environ. No.	Context	Prov. date	Context Desc.
1	1027	A-S	Loom' stand (NE) SFB4
2	1095	A-S	, ,
3	1027	A-S	Loom' stand (SW) SFB4
4	1027	A-S	Clay floor SPB4
5	187	A-S	•
6	191	A-S	
7	189	A-S	
8	1030	A-S	
9	1095	A-S	
10	1028	A-S	Posthole west side of SFB4
11	1030	A-S	
12	063	A-S	
13	063	A-S	NW quad. SFB4
14	063	A-S	NE quad. SFB4
15	063	A-S	NE quad. SFB4
16	063	A-S	SW quad. SFB4
17	037	11.0	ow quad. of D1
18	185		
19	121		
20	1025		
21	1023		
22	1019		
23	1017		
24	1017		
25	015		SW SFB
26	015		NW
27	1015		IN W
28	169		
29	078		
30	017		NW good
31	163		NW quad Pit
32	017		SE Quad
	1		-
33	017		SW Quad
34 35	017 019		NE quad SE Quad
36	019		SE Quad SW Quad
36			Sw Quad
	023		NE Quad
38	019		NE Quad
39	003		
40	025		N Quad
41	019		,
42	172		In situ burning SER5 West Poetholo
43	1.7		SFB5 West Posthole
44	167		SFB5 SE Quad
45	1.77		SFB5 East Posthole
46	167		SFB5 SW Quad
47	167		SFB5 NW Quad
48	281		S Quad
49	1039		

Environ.	Carrie	D	Control David
No.	Context	Prov. date	Context Desc.
50	281		
51	1041	T) A	D'
52	181	BA	Pit
53	135		Posthole?
54	069		Posthole?
55	133		Posthole?
56	049		
57	147		Posthole?
58	1074?		
59	137		Posthole
60	049		
61	1044		
62	139		
63			
64	131		Posthole?
65	181	BA	Pit
66	1079		
67	055		Pit
68	1039?		
69	1041		
70	281	A-S	SE Quad
71	1128	110	0.1 20.11
72	281	A-S	NE Quad
73	011	11-0	IVE Quad
74	181	BA	Pit
75	249	DIA	Pit
76	021		Pit
	261		Pit
77 78	181	BA	Pit
78		DA	PIt
	263		
80	1161	A C	n di linner
81	223	A-S	Posthole PBB5
82	265		Pit
83	239		Posthole PBB5
84	221		Posthole PBB5
85	225		Posthole PBB5
86	227		Posthole PBB5
87	229		Posthole PBB5
88	233		Pit 2m NE of PBB5
89	235		Linear 2m E of PBB5
90	237		Posthole PBB5
91	267		
92	201		PBB5
93	203		PBB5
94	205		PBB5
95	207		PBB5
96	113		PBB5
97	209		PBB5
98	211		
99	1162		

Environ.			
No.	Context	Prov. date	Context Desc.
100	1164		
101	1166		
102	1168		PBB6
103	1170		PBB6
104	1172		PBB6
105	1174		PBB6
106	1176		
107	1178		
108	1189		
109	113		
110	275		
111	347		
112	251		
113	267		
114	339		
115	335		
116	431		
117	353		
118	265		
119	291		
120	253		
121	363		
122	255		
123	257		
124	293		
125	295		
126	1182		
127	123		
128	333		
129	297		
130	283		
131	299		
132	301		
133	303		
134	273		
135	287		
136	107		
137	1180		
138	125		
139	127		
140	327		
141	113		
142	329		
143	279		
144	269		
145	367		
146	331		
147	1199		
148	375		
149	381		

Environ.			
No.	Context	Prov. date	Context Desc.
150	335		
151	1184	BA	
152	377		
153	349		
154	373		
155	385		
156	371		
157	337		
158	317		
159	321		
160	213		
161	215		
162	217		
163	343		
164	1194		
165	405		
166	407		
167	119		
168	109		
169	115		
170	117		
171	259		
172	365		
173	1203		
174	111		
175	285		
176	277		
177	319		
178	395		
179	359		
180	323		
181	393		
182	1201		
183	309		
184	313		
185	387		
186	361		
187	389		
188	351		
189	391		
190	271		
191	1196		
192	399		
193	395		
194	311		
195	403		
196	397		
197	315		
198	325		
199	423		

Environ.			
No.	Context	Prov. date	Context Desc.
200	489		
201	521		
202	527		
203	529		Posthole
204	523		
205	531		
206	525		
207	437		
208	415		
209	439		
210	429		
211	427		
212	421		
213	439		
214	419		
215	425		
216	467		
217	461		
218	479		
219	451		
220	513		
221	471		
222	465		
223	1207		
224	455		
225	491		
226	469		
227	515		
228	499		
229	413		
230	493		
231	459		
232	497		
233	475		
234	445		
235	477		
236	1009		
237	941		
238	625		
239	631		
240	589		
241	957		
242	959		
243	597		
244	599		
245	591		
246	973		
247	695		
248	615		
249	717		

Environ.			
No.	Context	Prov. date	Context Desc.
250	571		
251	541		
252	1013		
253	927		
254	561		
255	899		
256	535		
257	533		
258	603		
259	937		
260	597		
261	595		
262	975		
263	601		
264	921		
265	943		
266	593		
267	907		
268	977		
269	953		
270	925		
271	945		
272	587		
273	863		
274	853		
275	785		
276	623		
277			
278	791		
279	763		
280	799		
281	749		
282	949		
283	745		
284	1215		
285	743		
286	783		
287	779		